

QUEENSLAND REDISTRIBUTION COMMISSION

1998 QUEENSLAND REDISTRIBUTION OF ELECTORAL DISTRICTS

PUBLIC SUGGESTIONS

NOVEMBER 1998

Floor 6 Forestry House 160 Mary Street BRISBANE Q 4000

Locked Bag 3300 BRISBANE Q 9001 Telephone Brisbane: (07) 3227 6219 Country: 1800 801 665

Facsimile: (07) 3229 7391

REDISTRIBUTION OF QUEENSLAND'S ELECTORAL DISTRICTS

PUBLIC SUGGESTIONS FOR ELECTORAL DISTRICT BOUNDARIES AND INVITATION FOR COMMENTS IN RESPONSE

The *Electoral Act 1992* ("the Act") requires the Queensland Redistribution Commission ("the Commission"), when the need arises, to redistribute the State into 89 Legislative Assembly electoral districts.

Quota Requirements

Section 45 of the Act requires the Commission to ensure, in preparing the proposed redistribution, that for each proposed electoral district:

- "(a) if the electoral district has an area of less than 100 000 km² that the number of enrolled electors does not differ from the average number of enrolled electors for electoral districts by more than 10%;
- (b) if the electoral district has an area of 100 000 km² or more the sum of the number of enrolled electors and the additional large district number does not differ from the average number of enrolled electors for electoral districts by more than 10%."

The Act defines the "average number of enrolled electors for electoral districts" ("the quota") as "the number worked out by dividing the total number of enrolled electors for all electoral districts by 89". The "additional large district number" is defined in section 45 of the Act as "2% of the number of km² in the area of the electoral district".

The quota of electors is therefore determined by dividing the total number of electors on the electoral roll in Queensland by 89. For example, if the State quota is calculated as 25 000 electors then the application of the 10% (+ or -) margin of tolerance permitted by the Act allows an electoral district to be within the range of 22 500 to 27 500 electors. In an electoral district of (say) 250 000 square kilometres in area, a figure of 5 000 (ie 2% of 250 000), being the additional large district number, is added to the actual number of electors enrolled in that electoral district to permit the total number of "electors" to fall within the range of 22 500 to 27 500 electors.

Redistribution Criteria

Subject to the quota and permitted deviation, the Commission is required, under section 46 of the Act, to give consideration to the following matters:

- "(a) the extent to which there is a community of economic, social, regional or other interests within each proposed electoral district;
- (b) *the ways of communication and travel within each proposed electoral district;*
- (c) the physical features of each proposed electoral district;
- (d) the boundaries of existing electoral districts."

The Commission is also required, under section 46(1)(e) of the Act, to consider demographic trends in Queensland with a view to ensuring, as far as practicable that, on the basis of the trends, the need for another electoral redistribution will not arise under section 39 of the Act before it does under section 38.

Section 39 "triggers" a redistribution if one-third or more electoral districts are out of quota for two months in a row, the quota for the purposes of section 39 being calculated by reference to the number of enrolled electors and the average number of enrolled electors for electoral districts as published by the Electoral Commission Queensland each month in the Queensland Government Gazette in accordance with the requirements of section 63 of the Act.

Section 38 of the Act also contains a "trigger" for a redistribution. It states that the need for an electoral redistribution arises -

- "(a) 1 year after the day appointed for the return of writs for the third general election held after -
 - (i) the electoral distribution under the Electoral Districts Act 1991 became final; or
 - (ii) an electoral redistribution, or the latest electoral redistribution, under this Act becomes final; or
- (b) 7.5 years after -
 - (i) the electoral distribution under the Electoral Districts Act 1991 became final; or
 - (ii) an electoral redistribution, or the latest electoral redistribution, under this Act becomes final;

whichever is the later.

Finally, under section 46(2) of the Act, the Commission, when carrying out the redistribution, "may also consider the boundaries of local government areas to the extent that it is satisfied

that there is a community of economic, social, regional or other interests within each local government area".

The Commission is authorised by section 46(3) of the Act to give such weight to each of the abovementioned matters as it considers appropriate.

Requirement for a Redistribution

The last time the electoral map of Queensland was redrawn was in 1991 when the Electoral and Administrative Review Commission ("EARC") carried out an electoral distribution of Queensland into 89 Legislative Assembly electoral districts pursuant to the *Electoral Districts Act 1991*.

The need for the current redistribution (the first under the Act) arose, pursuant to section 39 of the Act, in late 1997 when 32 and 36 electoral districts were "out of quota" for September and October 1997 respectively.

Section 35(3) of the Act states that, subject to subsections (4) and (5) of section 35, when the need for an electoral redistribution arises, the Commission must, as soon as practicable, redistribute the State into 89 electoral districts in the way set out in division 3 of the Act.

Subsection (4) of section 35, however, states that if "the need for an electoral redistribution arises more than 16 months after the day on which the writ for the previous general election was returned, the Commissioner must defer undertaking the electoral redistribution until after the return of the writ for the next general election".

Because section 35(4) applied, the redistribution could not begin until after the return of the writ for the State general election held on 13 June 1998.

Commencement of the Redistribution

On 16 October 1998, the Commission published two notices in the Queensland Government Gazette. One of the notices stated that:

- the need for an electoral redistribution had arisen; and
- His Honour Justice John Patrick Shanahan, RFD, ED, Chief Judge of District Courts, Mr Desmond James O'Shea, Electoral Commissioner, and Mr Kevin James Yearbury, Director-General, Department of Communication and Information, Local Government and Planning, constitute the Queensland Redistribution Commission, with the judge being Chairperson of the Commission.

The second notice, published pursuant to section 42 of the Act, invited written suggestions relating to the redistribution to be lodged with the Commission on or before 5 pm Tuesday, 17 November 1998, being a period of 30 days following publication of the notice in the Gazette.

For the assistance of persons lodging suggestions, the Commission calculated an initial quota of 24 559 electors.

The Commission received 36 suggestions by 5 pm on Tuesday, 17 November 1998. These suggestions have been collated into a single volume. Since Thursday, 26 November 1998 copies of all suggestions lodged with the Commission have been available for public inspection, without fee, at the Commission's Office at Floor 6, Forestry House, 160 Mary Street, Brisbane between the hours of 8.30 am and 5 pm (Monday to Friday). Copies of the suggestions have similarly been available at major public libraries and selected Magistrates' Courts throughout Queensland.

Invitation to Submit Written Comments on Suggestions

The Commission now invites comments in response to these suggestions. Written comments should be received at the Commission by no later than 5 pm on Friday, 18 December 1998.

All written comments should be marked "QRC/C" and may either be sent to:

The Secretary Queensland Redistribution Commission Locked Bag 3300 BRISBANE QLD 9001

or personally delivered to the Commission's Office at Floor 6, Forestry House, 160 Mary Street, Brisbane between the hours of 8.30 am and 5 pm (Monday to Friday).

It would assist the Commission to consider boundary proposals if anyone intending to make comments on suggestions in the form of maps would do so on summary base maps and maps of the present electoral districts. Persons and organisations requiring copies of these maps can telephone the Commission on 3227 6219 (Brisbane callers) or 1800 801 665 (Country callers) to arrange supply. Current electoral enrolment statistics and information for the assistance of persons lodging comments on suggestions are also available on request.

Copies of all of the comments on the suggestions will be available for public perusal at the Commission's Office at Floor 6, Forestry House, 160 Mary Street, Brisbane between the hours of 8.30 am and 5.00 pm (Monday to Friday) as soon as practicable after the closing time for comments on the suggestions. Copies of the comments on the suggestions will similarly be available at major public libraries and selected Magistrates' Courts throughout Queensland.

The Remainder of the State Redistribution Process

The Commission considers all suggestions and comments lodged with it and develops a set of electoral district boundary proposals. Pursuant to the requirements of section 45(1) of the Act, the Commission will determine the final quota, for the purposes of the proposed redistribution, at the end of the period for the lodging of comments in response to the suggestions (ie Friday, 18 December 1998).

In early 1999, the Commission will draw public attention to the proposed boundaries by publishing a notice in the Queensland Government Gazette, a newspaper circulating throughout the State, and such regional newspapers as it considers appropriate. Maps showing the names and boundaries of the proposed electoral districts will be available.

Written objections to the Commission's proposed boundaries may be lodged with the Commission within 30 days of the publication of the notice in the Gazette. Further comments in relation to any objections received may also be lodged within 10 days of the publication of a notice by the Commission in the Gazette inviting comments on the objections.

Under section 55 of the Act, the Commission may conduct public hearings at any time.

Following consideration of any objections and comments, the Commission will make its final determination of the names and boundaries of the 89 electoral districts and publish notification of the redistribution in the Queensland Government Gazette.

The Commission will provide a copy of its final determination and associated documents to the Honourable the Attorney-General and Minister for Justice. The Honourable the Attorney-General must table the documents in the Legislative Assembly within five sitting days of receipt.

Table 1 below details the statutory timetable associated with the conduct of the State electoral redistribution.

TABLE 1

THE REDISTRIBUTION PROCESS

The *Electoral Act 1992* prescribes the following timetable for the conduct of the redistribution:

	Activity	Timetable
1.	The Commission invites written suggestions from the public - s42(1)	Friday 16 October 1998
	Public suggestions	30 days - s42(3)
2.	Closing date for written suggestions	Tuesday 17 November 1998
	Suggestions available for public comment	21 days - s43(1) and s43(2)
3.	Closing date for written comments	Friday 18 December 1998
4.	The Commission determines State quota - s45(1), considers suggestions and comments and develops a set of electoral district boundary proposals - s44	No time specified to formulate proposals
5.	The Commission prepares its report, publishes and exhibits maps showing proposed boundaries and names and invites public attention to the maps - s47	Date to be advised
	Public objections to proposals	30 days - s48(1)
6.	Closing date for written objections	Date to be advised
	Objections available for public comment	10 days - s49(1) and s49(2)
7.	Closing date for written comments in response to objections	Date to be advised
8.	The Commission considers objections and comments and makes a final boundary determination - ss50-51	60 days since close of objections - s51(1)

Inquiries

Persons or organisations who have any inquiries concerning the conduct of the State redistribution should direct them to the Commission.

The Commission's locality address is:

QUEENSLAND REDISTRIBUTION COMMISSION LEVEL 6, FORESTRY HOUSE 160 MARY STREET BRISBANE QLD 4000

Telephone: 3227 6219 (Brisbane)

1800 801 665 (Country)

PUBLIC SUGGESTIONS

Suggestion No. (QRC/S)	Name/Organisation	Address	Date Received
1	J Gamin MLA	19 Park Ave BURLEIGH HEADS Q 4220	08.10.98
2	R Quinn MLA	Suite 44, Level 1, Niecon Plaza, Victoria Ave BROADBEACH Q 4218	16.10.98
3	Les Haines	3 Kinloch Ave BENOWA WATERS Q 4217	23.10.98
4	K V Mc Elligott	202 Charles St Cranbrook TOWNSVILLE Q 4810	23.10.98
5	Les Simmons	286 Bargara Rd BUNDABERG Q 4670	26.10.98
6	H R Hassett	13 Crosby St BUNDABERG Q 4670	28.10.98
7	S W Courtney	PO Box 525 STANTHORPE Q 4380	30.10.98
8	Phillip S Picknell	6 Turnbull Street SHAILER PARK Q 4128	5.11.98
9	Neil G McLeod	PALM ISLAND Q 4816	4.11.98
10	Coorparoo Community Association Inc.	C/- Betty Rees 14 Fork Street COORPAROO Q 4151	11.11.98
11	Bruce Bellette	12 Healy Street MUNDINGBURRA Q 4812	16.11.98
12	Councillor Darren Power	Logan City Council PO Box 226 WOODRIDGE Q 4114	12.11.98


viii

13	Electoral Commission Queensland	GPO Box 1393 BRISBANE Q 4001	13.11.98
14	Burdekin Shire Council	145 Young Street AYR Q 4807	16.11.98
15	John Wakely	300 Ernest Street LOTA Q 4179	16.11.98
16	G E Baker	41 Wilkin Street RIVER HEADS Q 4655	16.11.98
17	V & E Page	24 Tradewinds Close HERVEY BAY Q 4655	16.11.98
18	National Party (Hervey Bay Branch)	C/- Cr. Edward Sorensen 116 Bingham Road HERVEY BAY Q 4655	16.11.98
19	Biggenden Shire Council	PO Box 2 BIGGENDEN Q 4621	16.11.98
20	John O'Sullivan	308 J Hickey Avenue GLADSTONE Q 4680	16.11.98
21	ALP (Childers Branch)	C/- J C Gillespie MS 379 Gelsomino Road CHILDERS Q 4660	16.11.98
22	Vietnamese Forum for Multiculturalism	PO Box 237 MOUNT OMMANEY Q 4074	16.11.98
23	Pat Faircloth	PO Box 213 BUNDABERG Q 4670	17.11.98
24	T J Hoge	PO Box 890 BUDDINA Q 4575	17.11.98
25	Robert Dickinson	328 Avalon Road SHELDON Q 4157	16.11.98
26	Linda Harnett	C/- Bayside Family Day Care Shop 4 66 Bay Terrace WYNNUM Q 4178	16.11.98

.

27	Dennis Carswell		17.11.98
28	Karana Downs & District Ratepayers Association Inc.	2 Nalya Crescent KARANA DOWNS Q 4306	17.11.98
29	Bwgcolman Community School	Post Office PALM ISLAND Q 4816	17.11.98
30	Peter Wellington MP	PO Box 265 NAMBOUR Q 4560	17.11.98
31	Australian Labor Party	PO Box 5032 WEST END Q 4101	17.11.98
32	National Party of Australia - Queensland	PO Box 5940 WEST END Q 4101	17.11.98
33	Gregory J Pitman	PO Box 600 NAMBOUR Q 4560	17.11.98
34	The Liberal Party of Australia (Queensland Division)	PO Box 216 LUTWYCHE Q 4030	17.11.98
35	D O'Dempsey	302 Preston Road WYNNUM WEST Q 4178	17.11.98
36	Bruce Martin	PO Box 1 CANNON HILL Q 4170	17.11.98





19 Park Avenue (PO Box 180) Burleigh Heads 4220

Tel: (07) 5576 5730 Fax: (07) 5576 5262 Email: Burleigh@parliament.qld.gov.au



JUDY GAMIN MLA MEMBER FOR BURLEIGH

7th October 1998

Mr Des O'Shea Electoral Commissioner Level 6 Forestry House 160 Mary Street BRISBANE Q 4001

Dear Mr O'Shea

Electoral Boundary - Burleigh and Merrimac State Electorates

I understand that submissions have now been called in relation to the re-distribution of Queensland electoral boundaries.

You will recall that both my office and the office of the Member for Merrimac (Bob Quinn MLA) have discussed with your staff boundary anomalies in the Burleigh Waters - Stephens - Robina area, on the common boundary between Merrimac and Burleigh electorates. The original boundary follows old Local Government internal subdivisional boundaries, and was settled as the State boundary before property development took place in the subject area. As a result, and since new suburban and postal districts have been declared, the boundary is now difficult to follow and causes great confusion.

It is hoped that these problems can be rectified when the new State boundaries are finalised.

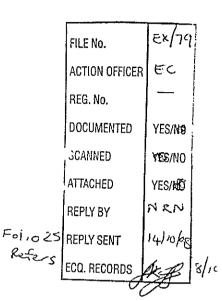
I attach the following documentation :

A. Burleigh Electorate map with the problem area circled.

B. Enlarged portion of the subject area with existing boundary highlighted

C. Enlarged portion of the subject area with segment between Warbler Parade and Bermuda Street also highlighted.

D. List of streets currently within Burleigh Electorate which are designated *Robina* for postal purposes.



QRC/SI

I submit that the boundary should be adjusted to clearly separate Robina (Merrimac Electorate) from Burleigh Waters and Stephens (Burleigh Electorate). Where the boundary crosses over Bermuda Street, it should follow Bermuda Street to Christine Avenue, and then continue along Christine Avenue. This would bring the triangle bounded by Warbler Parade, Bermuda Street and Christine Avenue (designated as *Robina*) into Merrimac Electorate.

Everything north of Christine Avenue and west of Bermuda Street (at the intersection of Christine Avenue and Bermuda Street) goes into Merrimac Electorate. South of Christine Avenue and east of Bermuda Street (between Lake Orr and Lake Heron) goes into Burleigh Electorate.

At this stage, I do not recommend any other changes to Burleigh Electorate boundaries, and recommend that the status quo remains as far as this electorate is concerned.

However, I should be pleased to hear from you if more substantial alterations are contemplated to Burleigh Electorate boundaries in order for me to make a more detailed submission based on :

- (i) convenience to residents
- (ii) · clear delineation between suburban localities
- (iii) natural features or major roads

I trust that the anomalies I have now brought to your attention can be corrected during the process of redistribution of State electoral boundaries.

Yours sincerely

Judy Sa

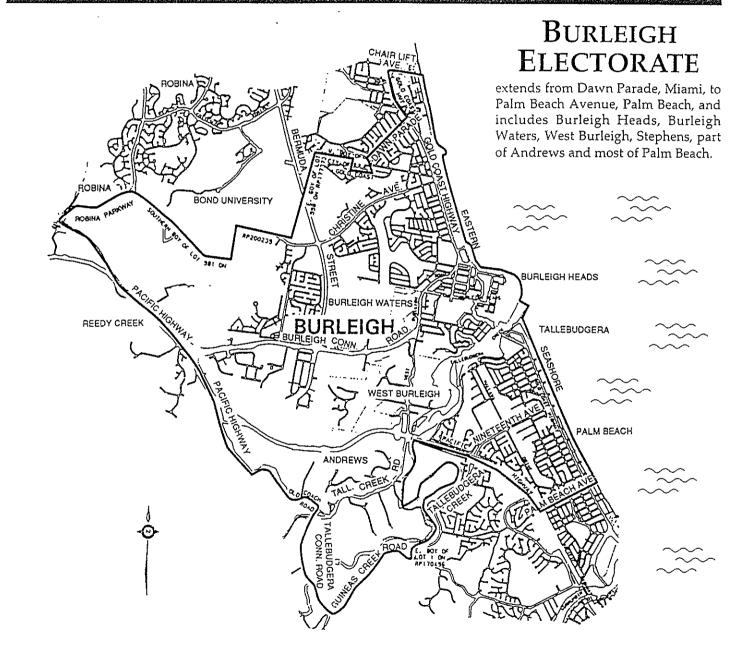
(MRS) JUDY GAMIN MLA Member for Burleigh


c.c. Mr Bob Quinn MLA, Member for Merrimac

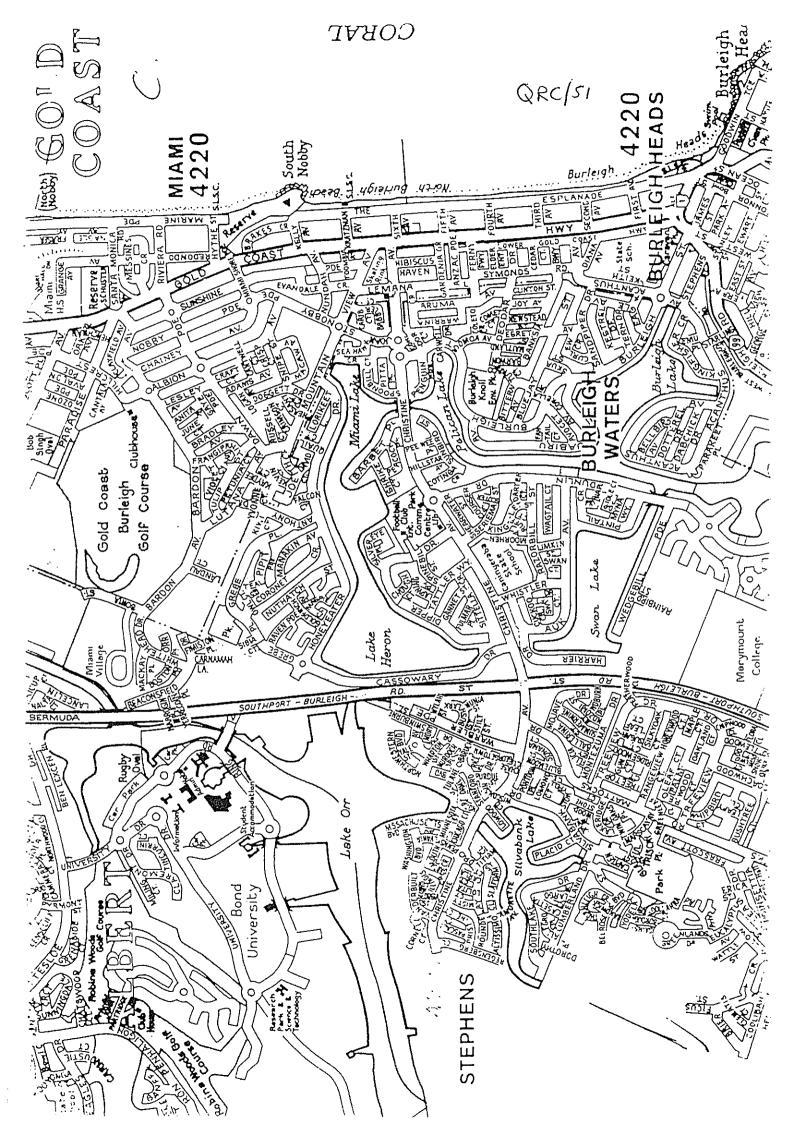
RUECU QUEAL	
C8 OCT 1998	
<u>E</u> EC	e., i

QRC/SIA.

BURMEREN ENECTORATE MAP







M.L.A. Electoral Roll System List Streets	05	5/05/199817:25:26 Page 1
Street	Locality	QRC/SI
Bushlark St Christine Ave Munia St Stilt St Warbler Pde Wylah St	Robina Robina Robina Robina Robina Robina	$\begin{array}{cccc} 4226 & (& 16) \\ 4226 & (& 66) \\ 4226 & (& 6) \\ 4226 & (& 9) \\ 4226 & (& 99) \\ 4226 & (& 3) \end{array}$

*** End of List ***

.

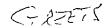
.

.

•

MORTHERN BOUNDARY

.



 ○ IITE 44, LEVEL 1 _CON PLAZA
 VICTORIA AVENUE
 (P.O. BOX 1056)
 BROADBEACH 4218
 PHONE: (07) 5592 0071
 FAX: (07) 5592 2301





BOB QUINN M.L.A. MEMBER FOR MERRIMAC SHADOW MINISTER FOR EDUCATION DEPUTY LEADER - LIBERAL PARTY

FILE No.

REG. No.

SCANNED

ATTACHED

REPLY BY

REPLY SENT

ECO. RECORDS

DOCUMENTED

ACTION OFFICER



Dear Mr O'Shea,


14 October, 1998

ELECTORAL BOUNDARY - MERRIMAC AND BURLEIGH STATE ELECTORATES

I understand submissions have now been called in relation to the redistribution of Queensland electoral boundaries. I also understand Judy Gamin, Member for Burleigh has written to you regarding minor anomalies that border the two electorates. I fully support her submission on this matter.

I would however draw your attention to a rather "messy" area, where again the boundaries are based on old local government internal subdivisional boundaries.

The area is from Dawn Parade through to Joeith Court, across the top of Grebe Place to join Bermuda Street. After discussions with Judy Gamin, I would propose the following:



EX/79

εC

YES/MO

ES/NO

YES/HO

30/10

QRC/SZ

The boundary line from Santa Moinca Road (from the Marine Parade) through Bardon Avenue to Bermuda Street

or

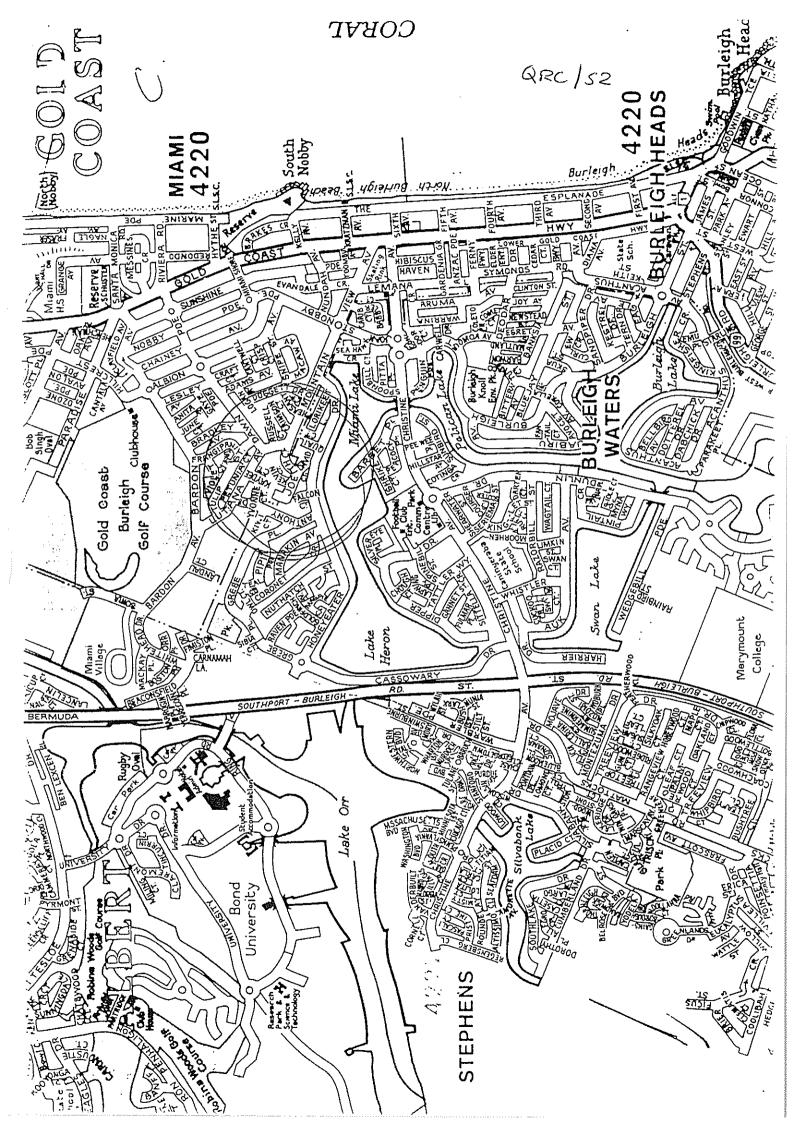
Again from Marine Parade from Riviera Road through Dawn Parade - across Lutana Ave to Bardon Avenue to Bermuda Street.

Your advice in due course would be appreciated.

Yours sincerely,

Bob Quin

BOB QUINN



GRC/53 EX/79 FILE NO. #3 Kinloch Ave., The Secretary, Queensland Redistribution Commission OFFICER りモン Benowa Waters 4217 Locked Bag 3300 GREVS 3 REG. No. Oct 18th Brisbane 9001 YES/ND DOCUMENTED YES/NO SCANNED YES/NO ATTACHED NRH REPLY BY REPLY SENT Dear Sir/Madam, 26/x ECO. RECORDS

Note with interest, the calling for comment on the redistribution issue.

With every respect, I would draw attention to the obvious popular public viewpoint that we already have far too many politicians in proportion to population that is the general rule elsewhere.

Any redistribution of electorates, should be designed accordingly.

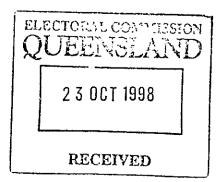
It is perhaps interesting to note that many do indeed blame our continuing poor economic performance to the suggestion we simply have too much government.

And- again, with every respect, there is an obvious need to do something with our voting system - the recent federal election indeed amply illustrated this obvious need.

While my comments may not relate to the stated purpose of the Commission's intent, such comments do reflect the popular public viewpoint.

I thank you for placing on record, my views.

Yours sincerely, Halines



202 Carles St. (6) Graubissh. SAC/5.4 Jammille 19. 10. 9p. Comissioners Tave as submissio to make with respect to the State electoral Coundaries but I strongly unge the Commission To consider the maning of Male electorates. In the Townsill area we have The situation where the electorate of Thuringous a includes parts of the tity of Tanamille, Thunding bure includes saits of thuringowa lity and of course, Muchabin includes requiperant parts of Taureville including davarack army base and the James look Elimensity. The maning of the electorates causes confusion and anger. The scollen arises there the ase of local government -scames and references. Thereding bure for encurale, is only a small suburb of Toursille but has also been served to mane a Atale electorate which is totale erelevent. Van certain Hat similar confusing situations eccur Asecohere in Recentland. In my wiew the solution is to name the State electorate by pegnashic features, after sersons or serbass aborigine

or missocie association. QRC/54 The current redistribution movides the exportanty to rectify the situation and Varge Le to do to. Course a execu Home somaibilities to consider Here the Townsille region indude Haughton (Sundalie), Castle Kill (Tourille) Low - Cioce (Thending burea) and Timades (Huringona). Thank you the your consideration 22

	FILE No.	Ex/7	
	ACTION OFFICER	DEC	
,	REG. No.	arc)s	4
	DOCUMENTED	YES/MO	-
	SCANNED	YES/NO	
	ATTACHED	YES/NO	
	REPLY BY	-	
	REPLY SENT		
	ECQ. RECORDS		

R. V. M. ELLICOTT



QRC/55

RECEIVED

ų,

Secretary Queensland Redistribution Commission Locked Bag 3300 Brisbane Qld 4001

I suggest that all residents in a particular municipality be included

in the same state electorate unless there are compelling reasons to split the municipal boundary.

In my case I am enrolled in the Burnett electorate but live in the Bundaberg municipality. The majority of people living in the Bundaberg municipality are enrolled in the Bundaberg state electorate.

Splitting of municipal boundaries was highly criticised by the Fitzgerald enquiry. It was suggested that the electoral boundaries were chosen by voting patterns rather than community of interest to ensure that a state government of a particular persuasion was kept in power.

her his L.Simmons EX/79 FILE NO. 286 Bargara Rd Bundaberg 4670 DEC ACTION OFFICER 17 Oct 98 GRCS REG. No. YES/NO DOCUMENTED YES/IC SCANNED YES/NO ATTACHED NRN REPLY BY **REPLY SENT** ECO, RECORDS ELECTORAL COMMISSION 26 OCT 1998

QRC/S6 MR. H.R. HASSETT. 13 CROSBY ST. BUNDABERG 4670. 24 H Oct. 1998. THE SECRETARY. QLD. REDISTRIBUTION COMMISSION. LOCKED BAG 3300 BRISBANE. QLD 9001 REF: ELECTORATES OF BUNDABERG & BURNETT. DEAR SECRETARY IN 1994 THE SHIRES OF WOONGARRA AND GOOBURRUM WERE AMALGAMATED TO FORM THE SHIRE OF BURNETT WITH THE EXCEPTION OF THE CLOSELY SETTLED RESIDENTIAL AREAS ON THE OUTSKIRTS OF BUNDABERG WHICH WERE ABSORBED INTO THE AREA OF BUNDABERG CITY. THE RESIDENTS OF THESE ABSORBED AREA REMAIN IN THE RURAL & COASTAL ELECTORATE OF BURNETT AND IT IS THEREFORE SUGGESTED THAT THEY BE TRANSFERED TO THE ELECTORATE OF BUNDABERG WITH WHICH THEY SHARE COMMON INTERESTS, FACILITIES & AMENITIES. THANK. You, AR. Hassett. H.R. HASSETT. EX/79 FILE No, DEC ACTION OFFICER Qre 56 REG. No. DOCUMENTED YES/103 SCANNED YES/NO ATTACHED YES/10 NRN REPLYBY ELECTORAL CONMENSION **REPLY-SENT** 201 /.0 ECQ. RECORDS 28 OCT 1998 RECEIVED

S W Courtney PO Box 525 Stanthorpe Qld 4380

QRC/S7

29 October 1998

The Secretary Queensland Redistribution Commission Locked Bag 3300 BRISBANE OLD 9001

Dear Sir

Reference QRS/S

I refer to your invitation of suggestions on changes to electoral districts, pursuant to Section 42 of the Electoral Act 1992.

It is hereby suggested that the electoral district of Warwick, should be renamed Southern Downs. This electoral district covers an area of the State which includes the Shires of Warwick, Stanthorpe and Inglewood, and the naming of the electoral district as Warwick, provides a misleading impression to many constituents that the seat only covers the Shire of Warwick.

The area covered by the electoral district is widely recognised by the public as being the Southern Darling Downs and Granite Belt, and indeed the area already is recognised in public perception in a regional sense, and from a tourism perspective, as the Southern Downs. Changing the name of the electorate to Southern Downs would assist constituents in areas other than the Shire of Warwick to readily identify their electorate and member.

The location of the boundaries of the electorate coinciding with the boundaries of the Shires it contains, is considered logical and would help constituents to identify their electorate.

Yours faithfully

SW Courtney



Ex/79 FILE No. DEC ACTION OFFICER QRC/S 7 REG. No. YES/NO DOCUMENTED SCANNED YES/NO ATTACHED YES/M€ NRN REPLY BY REPLY SENT ECQ. RECORDS

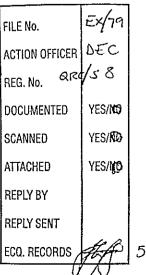
To: Queensland Redistribution Commission From: Phillip S. Picknell QRC/58

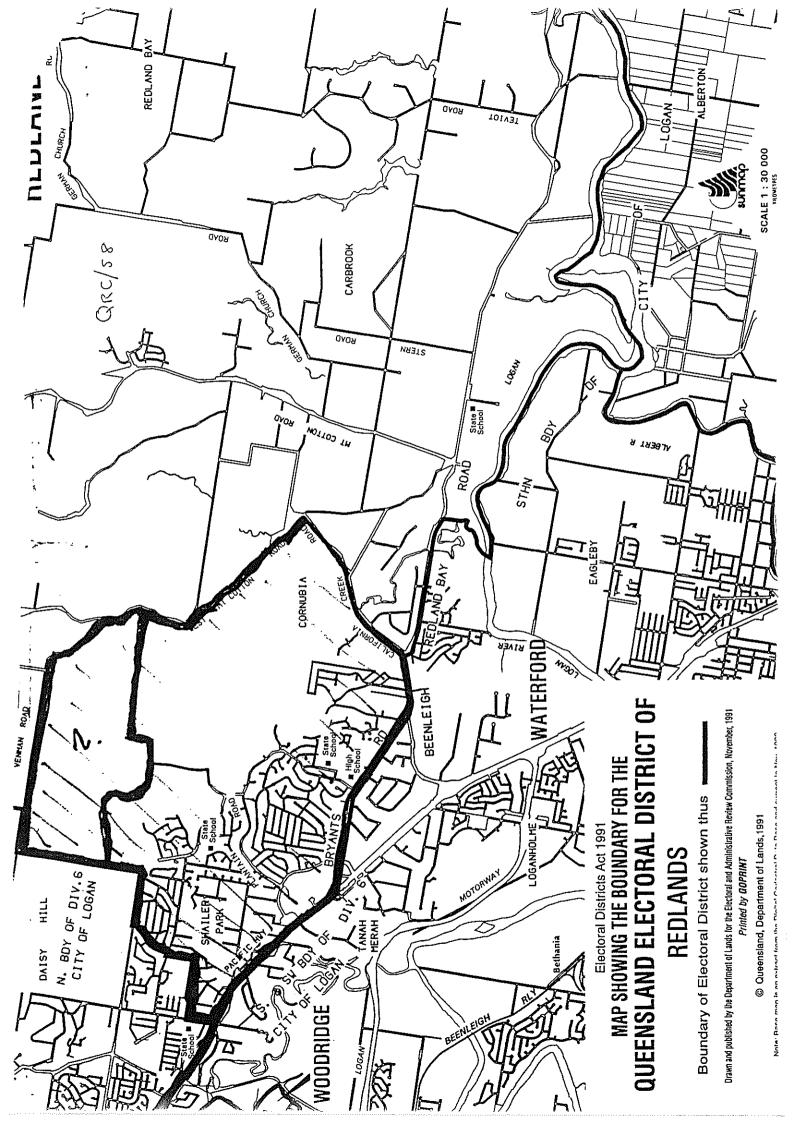


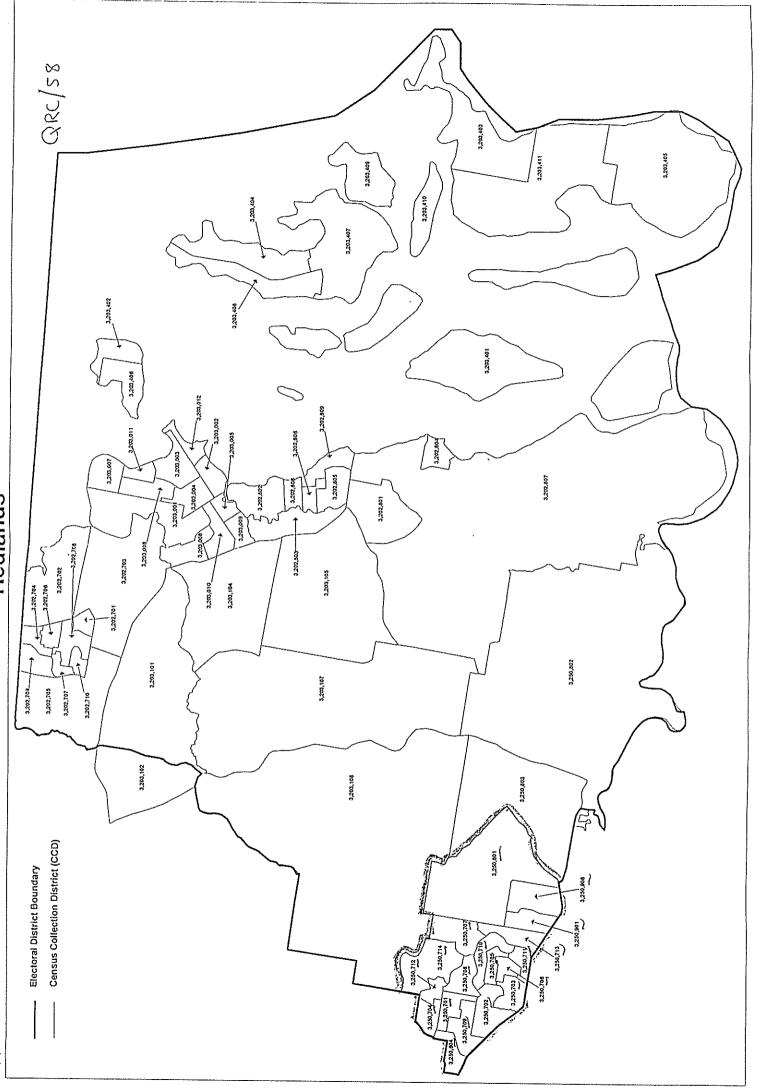
From: Phillip S. Picknell 6 Tunnbull Street Shailen Park 4128 Tel/Fax 07,3209,7990

I wish to make the following comments and suggestions neganding the current seat of RedLands. Section 42 Inviting suggestions. I have been residing at this address since 9 Sept. 1982. For the past 7% years we have been without access to a state member because. 11 The member of the time was not interested in pursuing issues on matters which are contrary to the majority of his area. 21 It almost takes us a full day of travel via the city to reach our members office. 3/We are living in an area which is expanding napidly, mostly lacking in infrastructure and neighbours of the F3 Freeway and the upgrading of the Highway to the Gold Coast. It is essential that we get proper representation. I am suggesting that the areas shown as GDB Codes 3-25-07-02 1361 3-25-07-05 1384 3-25-07-08 1380 3-25-07-11 1364 3-25-07-14 1492 3-25-09-08 1386 3-25-06-04 1359 3-25-07-03 1362 3-25-07-06 1385 3-25-07-09 1383 3-25-07-12 1353 3-25-07-01 1360 3-25-07-04 1354 3-25-07-07 1352 3-25-07-10 1363 3-25-07-13 1491 3-25-08-01 8504 3-25-09-01 1366 are transferred to the seat of Springwood. I enclose maps marked with the area concerned. The total is for 18 GDB/CCD areas shown as 8239 Residents and 3768 Homes. Bauerd 11 Beyond this area there is the forest and low population runal which have access to Redlands via Mt Cotton Road and also Redland Bay Road. The suggestion is based on the normal area of influence of the constituents, travel, shopping, and their local concerns with an overall view of the available transport routes. We have almost nothing in common with the people of Redlands which has resulted in our various members ignoring and avoiding us as oun issues are usually controvensial and politically difficult like Highway, Transport etc. We sincerely desire a voice in Parliament.

Phillip S. Pickned / 2 Nov 1998 ~ el







Healanas

Page: 74 Date: 13/10/1998 , Time: 01:43 ,

GDB Codes, CCDs by Electoral Areas Report

AUSTRALIAN ELECTORAL COMMISSION - QLD - PRODUCTION

RMHWE1P3 RMHWE1F4 EAUMHZ

Including Residence Count

State District GDB	: 70 REI Gross	REDLANDS	,	GDB	Gross			GDB	Gross	
Code	Enrolmt	Residences	CCD Number	Code	Enrolmt	esi	и О	de	nrolm	esi
1 1 1 1	6 8 1 1 1 1	1 1 1 1 1 1 1 1 1 1 1 1 1 1 1 1 1 1 1	[9 	6 5 1 1 1 1 6 6	L 3 1 1 1 1 8 8 1	1	 	
91026	Ч	7	3-20-27-01	152	446	208	3-20-27-02	155	108	49
156	142	60	3-20-27-03	225	390	220	3-20-27-04		453	209
150	1 2 2 2	237	3-20-27-06	205	381	197	3-20-27-07		330	160
244	222 222	262	3-20-27-09	243	374	161	3-20-27-10		436	200
170	253	110	3-20-28-02	168	474	241	3-20-28-03	167	510	267
171	588	306	3-20-28-05	1469	488	240	3-20-28-06	169	368	186
, -	631	278	- 1	1400	390	206	3-20-28-09	ч	309	158
20-20-01 158	624	320	3-20-30-02	162	657	358	3-20-30-03	161	612	312
,	869	435	3-20-30-05	163	402	195	3-20-30-06		613	291
	480	219	3-20-30-08	206	438	225	3-20-30-09		462	234
1487 01-05-06-	449	236	3-20-30-11	1467	335	167	3-20-30-12		310	163
	545	237	3-20-31-02	227	8	ť	3-20-31-04		642	311
œ	198	76	3-20-31-05	166	205	82	3-20-31-07		889	465
	178	77	3-20-31-08	1489	185	89	3-20-34-01	185	13	
-20-34-02 172	142	81	3-20-34-03	176	349	203	3-20-34-04		218	131
-20-34-05 215	179	106	3-20-34-06	1470	195	127	3-20-34-07	214	458	279
-	257	151	3-20-34-09	174	240	146	3-20-34-10	ļ	88	26
	294	188	3-25-06-04		(LE)	(186)	3-25-07-01	1	443	
<u>3-25-07-02 1361</u> 3-25-07-05 1384	405) 405	182	3-25-07-03	1362	374	168	3-25-07-04	1354	22B	₹ R ZR
3-25-07-08 1380 3-25-07-11 1364	(39) (39) (39) (39) (39) (39) (39) (39)	256	3-25-07-09	1383	410	195	3-25-07-10		658 424	
<u>3-25-07-14 1492</u> <u>3-25-08-02 1368</u>	742	350	3-25-08-01 3-25-08-03	1351 1490	543 487	254 202	3-25-09-01	1366		S NE
-25-09-08 1386	(685)-	(257)					Cr D APRAC			

18 CCD AREAS 8239 RESIDENTS 3768 HOMES

;

(54)

The Secretary Queensland Redistribution Commission Locked Bag 3300 Brisbane Queensland 9001

QRC/S9



Sir

In response to your invitation for submissions (Townsville Bulletin, October 17) I would like to raise the following points.

Any redistribution of electoral boundaries affecting the Palm Island Community should only be consequent to the community's ability to make informed consent. Unless the process and consequence of electoral boundary change is formally explained within a culturally appropriate reference and system appropriate to the predominantly indigenous Palm Island community. The commissioner cannot be seen to have consulted fully with the community. I believe the community's response to this action would be both formal and decisive.

I also note anecdotal comment indicating that potentially a boundary change could see Palm Island removed from Townsville and possibly placed under Hinchenbrook. I do not believe this to be acceptable or consistent with current social pattern, economic and beauracratic system. Specifically I note that conomic development on Palm Island is currently and will be for at least the next decade heavily reliant on existing support structures in Townsville. The business community in Townsville provides banking, accounting and a range of primary and secondary services to Palm Island.

Transport has always been an indicator of community relationship. Existing transport services are a response to community need. Community needs being based on social, recreational and economic need. All commercial operations in the (past decade) to establish a northerly commuter service have failed. I note the Lucinda barge service but state the majority of this service being consumers bringing vehicles from Townsville. Existing fast water ferry and air services are based between Townsville and Palm Island. The financial success and regularity of service on any one day of the week strongly points to an established relationship between Palm Island community and Townsville.

Additionally all bearucratic administrative and government sector support services to Palm Island are linked directly to Townsville. The Palm Island hospital, Police Station, both schools and Tale centers are based resourced and supported from head offices in Townsville.

It is my understanding of both the Australian Constitutions (be what it may under British rule) and the principle of social justice strongly adheres to the principle of "fair political representation and selection process". I do not pretend to be a political expert in fact I am quite naive. But I do understand the principle of social justice and equity. It was my understanding that one of the values of our political system was the ability to vote within a state and national system on matter that affect family, community, state and nation. To remove Palm Island peoples ability to vote directly within their larger Townsville Shire community is to deny the community their ability to vote for candidates within their actual community. This would breach the principle of social and political equity & representation.

It would be unacceptable for any boundary change to occur without culturally appropriate and relevant consultation or on a basis of quantitative expediency. If this were to happen I am sure the Queensland Redistribution Commission would be at risk of being perceived by the Palm Island community as: Acting in ways that could be seen as racially and socially unjust or in a social and economic context representationally discriminating.

I urge you to consider the cultural, social and economic implications of electoral boundary change and fair representational process for Palm Island people.

ATTACHED SCANNED REPLY BY eco. Records REG. No. REPLY SENT DOCUMENTED ACTION OFFICER F 8 YESNUE YES/BS YES/MC



Meetings Held Monthly At:	Postal Address:
Queen Alexandra Home Community Centre	C/- Betty Rees
347 Old Cleveland Road	14 Fork Street
Coorparoo Qid 4151	Coorparoo Qld 4151
3 244 6602	🕿 3397 4377

5 November, 1998

Honourable Judge J.P. Shanahan Chair of Queensland Electoral Redistribution Committee Electoral Commission of Queensland Level 6, Forestry House 160 Mary St BRISBANE QLD 4001

FILE NO. DEC ACTION OFFICER REG. No. YES/NO DOCUMENTED YES/100 SCANNED YES/16 ATTACHED REPLY BY REPLY SENT ECQ. RECORDS

EX/7


Dear Sir

We wish to make a submission to your commission regarding the drafting of electoral boundaries that may effect our association and the wider local community.

Background of Coorparoo Community Association

Our association is an association incorporated under the *Queensland Associations* Incorporation Act 1981 which has amongst its objectives the promotion of activities through the Queen Alexandra Home Community Centre and the general promotion of welfare and fellowship throughout our local suburbs. The objectives of Coorparoo Community Association Inc. are attached.

Our membership consists of a range of local citizens who support these objectives and many of these members have been active in developing the Queen Alexandra Home Community Centre since the early eighties.



1

Local Community

QRC/SIO

The QAH Community Centre and various activities that have been associated with it at the Coorparoo Campus of TAFE have been a focus for many activities in the local vicinity for many years.

The Community Centre is situated near the intersection that is well known as the "Coorparoo Junction" which is the intersection of Old Cleveland Rd and Cavendish Rd at Coorparoo.

"Coorparoo Junction" provides a social focus for the area as these major roads carry the main bus routes through to Stones Corner Shopping Centre and the City and to Carindale along Old Cleveland Rd. Cavendish Road carries traffic through to the Coorparoo Railway Station and Coorparoo Secondary College in one direction as well as being a feeder through to the adjacent suburbs of Coorparoo, Holland Park, Holland Park West and Greenslopes to our south.

This intersection in particular has defined the catchment for many of the activities at the Queen Alexandra Home Community Centre.

The local area has a long tradition as an identifiable community with Coorparoo Junction as its centre. It is noted, for example, that Coorparoo State School has many students whose parents and grandparents attended the same school.

The main community elements that come together at this centre are located throughout the suburbs of Coorparoo, Camp Hill, Norman Park, Holland Park and Holland Park West as well as to some degree the suburb of Greenslopes. Since the 1980's, when the Coorparoo community gained further access to and usage of the Queen Alexandra Home Community Centre, there has been a clear and readily accessible State government representation via a series of members of parliament from different parties who have represented this area. It has been very fortunate and indeed very convenient and effective for this community to be able to deal with one parliamentary representative in relation to issues affecting this community and the operation of the premises which contain the Queen Alexandra Home Community Centre in particular.

This has indeed been facilitated by the fact that throughout this time the suburbs we have referred to above have been predominantly located within one electorate represented by one parliamentary member.

Our Submission

We therefore submit that in the drafting of new boundaries for Queensland strong consideration should be given to maintaining electoral boundaries such that the community we have defined here remains within the boundaries of a single electorate.

In a large city where communities are hard to establish and maintain and where fellowship and community spirit is difficult to foster we believe that we have as a community worked hard over the years to create and foster such an environment centred here at the Coorparoo Queen Alexandra Home Community Centre in particular but also the immediate Coorparoo shopping centre and the suburbs that surround it.

To do otherwise would be to jeopardise the very hard work that has been contributed by many citizens over a long period and it would be deleterious to the community that has been built on these foundations.

We therefore submit that the community which we have defined here should be included within a single electorate that provides our community with clear and unequivocal representation. This will ensure sound representation in the State Government.

Thank you for considering this submission. We would be happy to furnish any further advice to you that you may require.

Yours faithfully

Gune Landspence


Anne Landsberg (President)

11. E. Rees.

Betty Rees (Secretary) Coorparoo Community Association.

QRC/510

COORPAROO COMMUNITY ASSOCIATION INCORPORATED



QRC/SIO

The Objects for which the Association is established are:

- 1. To preserve the heritage and historical significance of the building located at 347 Old Cleveland Road, Coorparoo and situated within Reserve for State School (Primary-Coorparoo) being R.1394, Parish of Bulimba.
- 2. To develop and strengthen natural helping networks within the community.
- 3. To co-ordinate community resources and activities.
- 4. To provide support to families and to individuals of all ages.
- 5. To facilitate community development and any community response to matters which impact upon the community.
- 6. To promote the physical, emotional and spiritual welfare of the community.
- 7. To provide a place for community participation and learning and for the development of culture and the arts.
- 8. To seek the co-operation and support of religious faiths and denominations, Government bodies, service clubs and other organisations.
- 9. To set up sub-committees, where desirable, to assist in the development of any of the aims of the association.
- 10. To promote peace.
- 11. In pursuance of these aims, to seek funding from any available sources.

12 Healy Street Mundingburra Qld 4812 Tuesday 10 November 1998

The Electoral Commissioner

QRC/SII

E

I wish to take this opportunity to submit for your consideration, variations to electoral districts in the Townsville and Thuringowa area.

The rapid population growth in the Thuringowa district in recent times has imposed a necessity to make substantial variations to the existing boundaries. In view of the heavy residential land sales the projected growth in the Thuringowa District will make a variation at this time almost obsolete before it is gazetted. It was my intention to create a fourth seat in the district at this time, but due to the rigour imposed by the Act it is currently impossible. I will set out below the thinking behind my submission, on a seat by seat basis.

THURINGOWA

I believe that the northern maritime boundary of this seat should alter to commencing at the outfall of Crystal Creek (the boundary of the City of Thuringowa and Hinchinbrook Shire) and continue easterly until it intersects with a proposed variation of the seat of Townsville. An area bounded by the existing Thuringowa and Townsville boundary from Charles Street to Mc Bride Street, thence westerly to Bamford Lane; thence southerly to Birrahlee Crescent to Thuringowa and Townsville City boundaries; thence southerly to easterly to the existing Thuringowa and Townsville City boundaries; thence southerly to the watercourse of Ross River. Remaining boundary of the district to remain unchanged. (See enclosed marked map)

TOWNSVILLE

The maritime boundary of the seat of Townsville should commence at the outfall of the Bohle River (the existing boundary between Thuringowa and Townsville Cities) thence northerly to intersect with the proposed new southern boundary of Hinchinbrook/ Thuringowa thence easterly to the outer edge of the Great Barrier Reef.

All other boundaries will remain the same with the exception that an additional area be added. This area is described as commencing at the intersection of Palmerston Street and McDougall Streets; thence southerly to Kingston and Parsons Street until its intersection with Charles Street; thence southwesterly by Charles Street to intersect with the Townsville and Thuringowa City areas. (See enclosed marked map)

MUNDINGBURRA

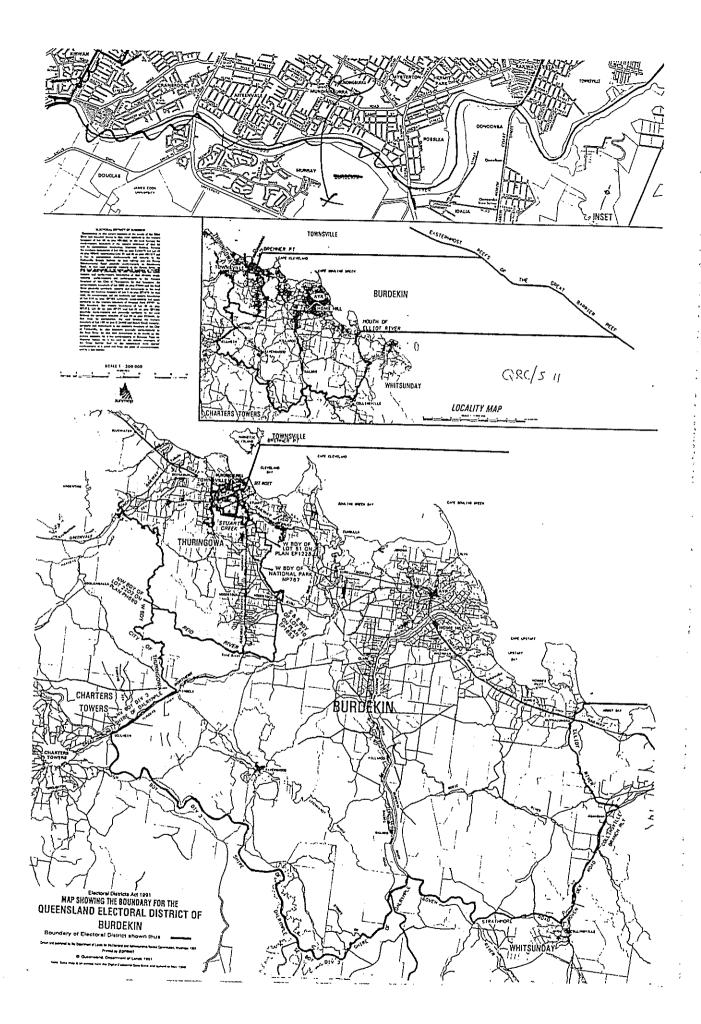
The existing seat of Mundingburra will remain the same except that the area described above as being added to the district of Townsville is removed from Mundingburra, that is, the new boundary through McDougall, Kingston, Parsons and Charles Streets. The area described as being excised from the seat of Thuringowa be added to the seat of Mundingburra. That is the area bounded by the existing Townsville and Thuringowa boundary from Charles Street to McBride Street, through Bamford Lane, Birrahlee, Thuringowa Drive and Ross River Road to the existing Townsville and Thuringowa boundary, thence southerly to the water course of Ross River. From this point the boundary would be generally southerly along the watercourse of Ross River to the intersection of the southerly boundary of Townsville City; thence easterly and southerly to the south of boundary James Cook University and to the south of Lavarack Barracks until its intersection with the western limits of the suburb of Wulguru; thence northerly to University Road.; thence northerly and easterly through Mervyn Crossman Drive to the intersection with Bowen Road (Bruce Highway) thence northerly to the watercourse of the Ross River and the original District boundary. (see enclosed marked map)

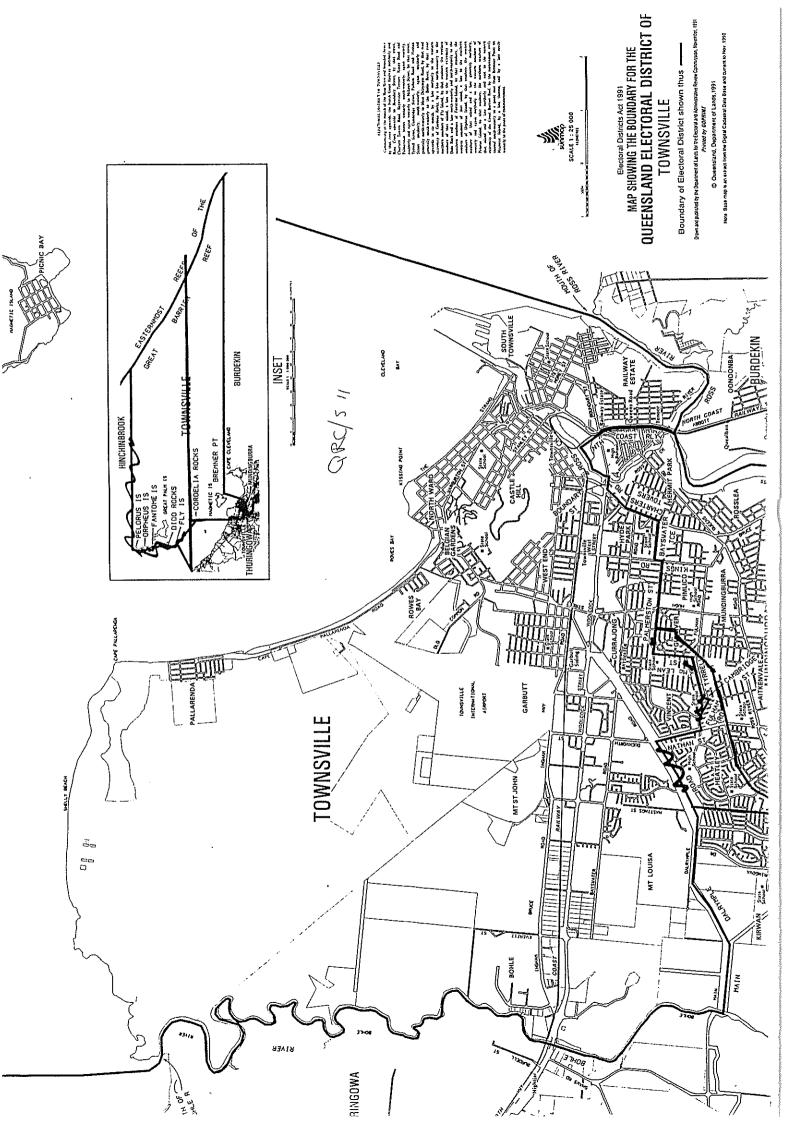
The effect on the district of Burdekin would necessitate a cascading through the remainder of Burdekin; the absorption of some of Whitsunday and also some of Mirani to become attached to the district of Whitsunday.

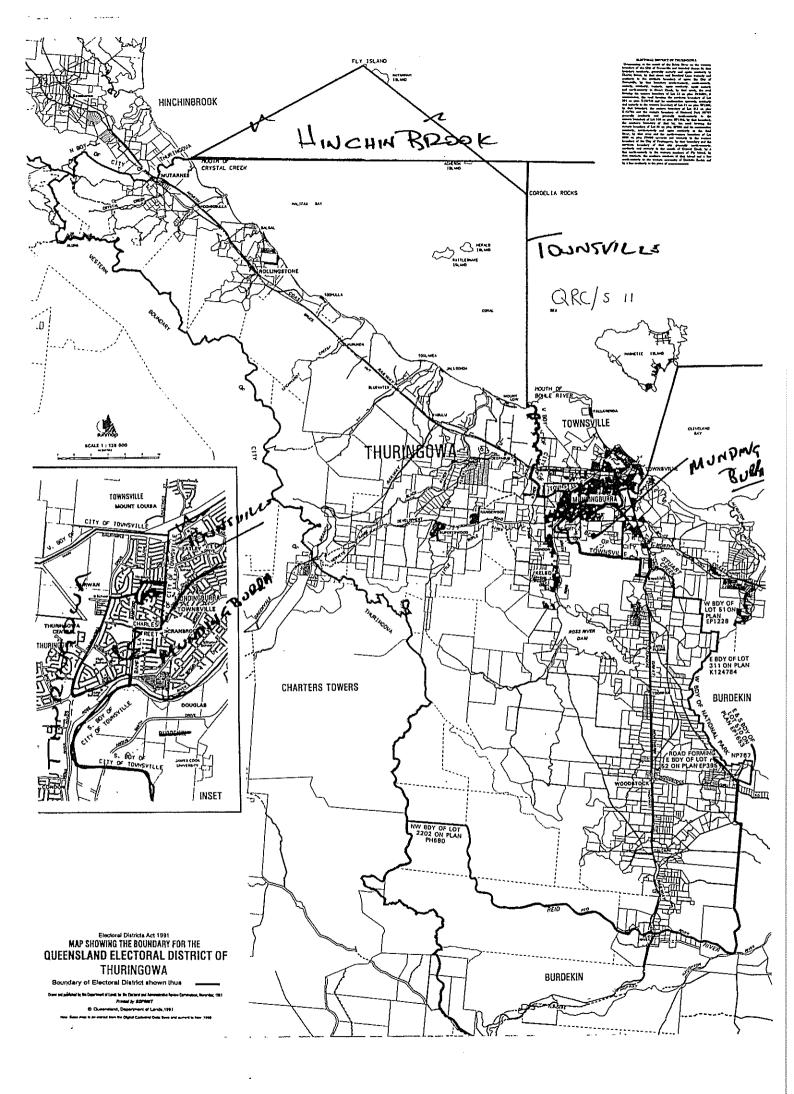
I trust the above submission will meet with your approval.

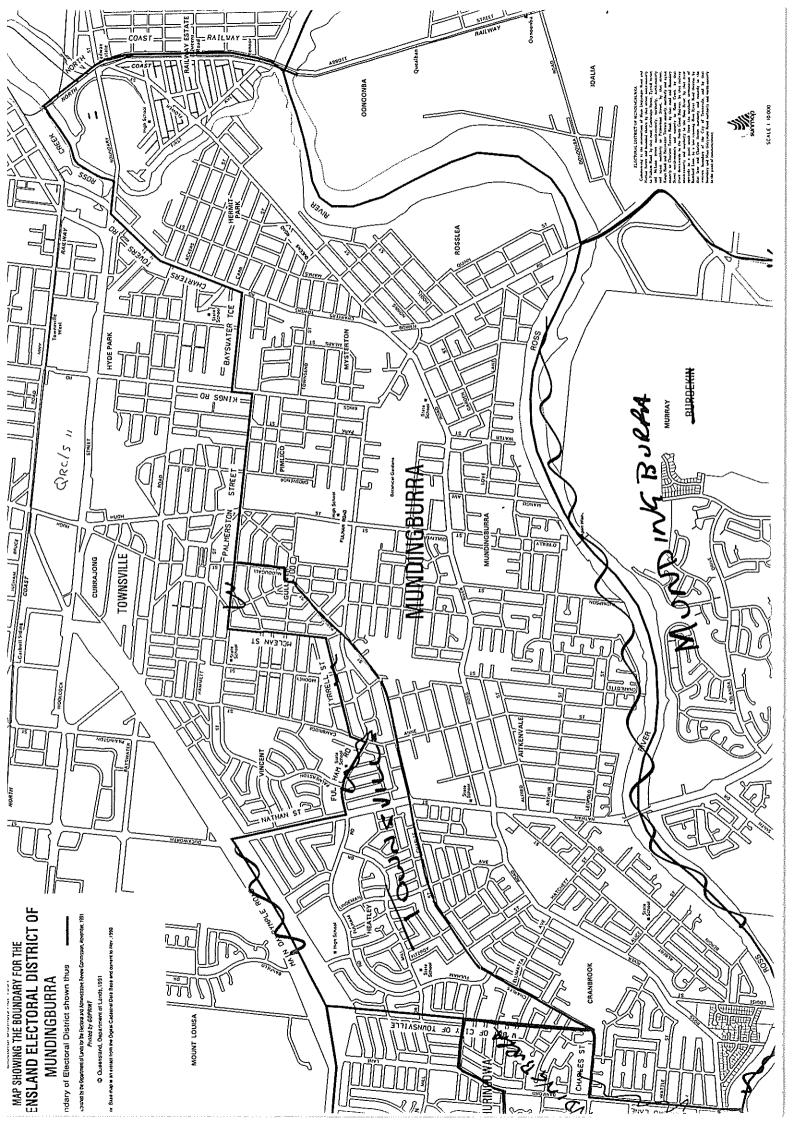
Yours faithfully Bruce Bellette

QRC/S 11 εxha FILE No. DEC ACTION OFFICER QRC/S 11 REG. No. DOCUMENTED YES/NO SCANNED YES/NO ATTACHED YES/RO REPLY BY REPLY SENT ECQ. RECORDS кİn

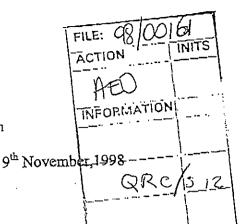








12/11 '98 14:51 To 61 7 3831 7223 A E C OPS QLD HO $\rightarrow \rightarrow \rightarrow$ ECQ EXEC FROM THE OFFICE OF THE COUNCILLOR FOR DIVISION 10



The Australian Electoral Commission GPO Box 2590 Brisbane QLD 4001

Dear Commissioner,

As an elected Councillor, I wish to make application of my electoral knowledge detailing the negatives of my State electorate as it stands. I also give supporting information for review should a redistribution of boundaries occur in future state Government elections.

As you are aware I am the representative for local government for division 10 in Logan City Council and it would be fair to say that I work my electorate very much hands on.

On many discussions with a large cross-section of people, I have found that one of the most widely discussed subjects relates to the State Government and their representation. Confusion reigns with different sides of streets at election time because Division 10 contains three state election boundaries. Bitterness and disconformity is rife due to opposites of Government representing different sides of the road in the same suburb as well as same party representation of different Members with different views.

My electorate covers- Shailer Park, Comubia, Carbrook, Eastern Loganholme and Southern Daisy Hill.

My recommendation would be to keep Shailer Park, Daisy Hill, and Loganholme together as an undivided electorate. These constituents express clearly they feel they currently have no common representation as they feel that the main body of the electorate focuses in Redland's where an out of sight out of mind situation develops in their thinking.

Shailer Park would be Favourable as a Hub for reasons such as; -it is central,

-Represents the major shopping and business centres -medical centres 1) Hyperdome Medical Centre

2) Specialist Centre

3) Dentist Clinic

-Cornubia Park indoor sports centre

-Large facilitated gyms 1)Total Fitness Centre 2)Insports Fitness Centre

-Fitzy's Tavern and Business function room

-Hyperdome Centre- community for employment/business

-Only 24 Hour Supermarket in area (Spar SS)

-Largest facilitated Library in Logan at Hyperdome

-'International Standards' Skating Rink

-Division 10 (local Govt) in one electorate with Division 6

-Does not form part of Springwood/Rochedale south community

-Does not form part of Redland's community

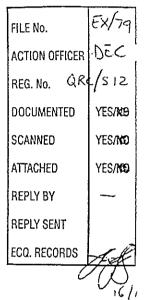
-Daisy Hill State Forest/Koala Habitat/Picnic area



CADARREN POWER

CHAIRMAN HEALTH





LOCAN CITY COUNCIL 156 WEMBLEY ROAD, LOGAN CENTRAL, QLD 411-PO BOX 226, WOODRIDGE, QLD 4114

TEL: (07) 3824 5392 A/14: (07) 3257 6729 FAX: (07) 3808 0014



-East/West seat needed in locality ie: Shailer park/Daisy Hill/ Tanah Merah/Loganholme/Cornubia/ Bethania/ Meadowbrook -helps alleviate the 'great wall of china syndrome' -Slacks Creek State School, east/west catchment -Chatswood Hills Scout Group, Shailer Park Scout Group -Homestead Park (Logan Rugby Union Club)

-Generally a 'community of interest'

QRC/S12

The above mention suburbs generally would fall in line with the mainstream local government electorate of division 10 as well as already being aligned to a large proportion of the Federal electorate of Fadden, giving unity to majority of the residents.

Unity is also a key element expressed by the majority of residents as they feel the issues would be streamlined more efficiently and effectively had they had this in place.

Yours truly,

Councillor Darren Power, Logan City Council.



IN REPLY PLEASE QUOTE Garry Wiltshire CONTACT OFFICER EXTIG FILE No. (07) 3227 6478 TELEPHONE ACTION OFFICER DEC FACSIMILE (07) 3229 7391 Q#4/5 13 REG. No. DOCUMENTED YES/NO SCANNED YES/NO ATTACHED YES/NO Queensland Redistribution Commission REPLY BY QRC/S 13 **REPLY SENT** ECQ. RECORDS

Gentlemen

13 November 1998

Locked Bag 3300

BRISBANE Q 4001

This submission to the Queensland Redistribution Commission has been made in relation to the naming protocol (names) of proposed electoral districts.

From an operational standpoint, the names given to electoral districts can, in some instances, provide difficulties for the Commission in issuing the correct ballot papers to electors and has the potential to disenfranchise electors.

This occurs mainly when electors vote as 'absent' voters at polling booths away from their own electoral districts on election day and is more likely to occur if the elector resides in one of the State's larger provincial cities.

These cities have more than one electoral district covering their area with one district often bearing the name of the city.

On polling day, these electors may insist that as they reside in Townsville, for example, they want to vote for the Townsville candidates, when in fact their place of residence may have them enrolled for either of the adjoining districts of Mundingburra or Thuringowa which encroach into the Townsville City area.

Although this situation can also occur in electoral districts with suburb names, it has presented a far greater problem in provincial city areas.

Options for name changes could include the use of names of prominent past citizens or pioneers of the areas in question or even the use of prefixes such as North, South, etc.


This issue is submitted for consideration by the Queensland Redistribution Commission.

Yours sincerely

GARRY WILTSHIRE Manager - Operations



FLECTORAL COMMISSIO QUEENSLANI	N
13 NOV 1998	
EECHIVET	•



Dear Commissioner,

Re: Submission in Relation to Redistribution of Queensland Electoral Boundaries

I refer to your public announcements inviting submissions on a proposed redistribution of Queensland Electoral Areas in accordance with your powers under Section 41 of *The Electoral Act 1992*.

Council has instructed me to respond to your invitation and to provide facts and circumstances in support of the retention, or as near as possible the retention, of the existing boundaries of the Burdekin Electorate.

Community of Economic, Social, Regional or Other Interests

The Community

The Community of the Burdekin Shire centred on Ayr, North Queensland has a population of 18,957. The principal towns are the twin towns of Ayr and Home Hill with smaller centres of Giru, Jerona, Brandon, Alva, Wunjunga, Clare, Millaroo and Dalbeg.

The Community retains its progressive and innovative attitude to development, and follows fully the principles of corporate planning and corporate management. Growth prospects are centred on rural farm development associated with Australia's largest water development project – the mighty Burdekin Dam capable of supplying over 1 million megalitres of water each average year to the Lower Burdekin area.

A combination of favourable climatic factors, fertile, well-drained soils and a plentiful supply of irrigation water has made the area the most productive sugar cane growing region in Australia. Other crops include grains, seed bean, corn, potatoes, tomatoes, cucumbers, capsicums, green beans, pumpkins, rockmelons, honeydew melons, watermelons, mangoes and citrus fruit. The Burdekin has enormous potential to expand horticultural production. There is little physical constraint to the expansion of fruit and vegetable production. As a freshwater industry, still in its infancy, the district offers tremendous potential for a significant aquaculture industry. The district also has a well established grazing industry. The Burdekin has the reputation for the highest

efficiency and productivity amongst rural producing areas in the world, often doubling yields achieved in lesser, un-irrigated farming areas.

The drama of the evening cane fires, the calm beauties of the everglades and the Burdekin Wetlands and above all the warm hospitality and enthusiasm of the residents make the Burdekin a great place to live and visit. The sun shines about 300 days of the year. Unpredictable tropical wet seasons are the only interruption to a year of sunshine.

GRC/S14

Economic Considerations

The Burdekin State Electorate has been extended in recent times to the north and west of the Burdekin Shire, with the population of the Electorate embracing the total population of the Burdekin Shire and the urban areas of Douglas, Murray, Idilia, Oonoonba and Stuart in Townsville City. In terms of economic considerations, people in the Burdekin produce six times the export dollars of the average Australian with the community proud of its tremendous contribution to our Nation's prosperity.

In 1997 the Burdekin district produced around \$500 million in horticultural export. This represented 4% of Australia's total export income.

The sale of 179 farms in the Burdekin River Irrigation Area since the first release in 1988 has been accompanied with the construction of roads and irrigation infrastructure with the Burdekin Shire Council as constructing authority. This infrastructure, together with on farm development and the potential for the development in the Elliot River Channel on the southern boundary of Burdekin Electorate, confirms the Council's position that for economic considerations, the whole of the Burdekin Shire should remain within the boundaries of the Burdekin Electorate.

In June, 1995 the Department of Natural Resources in its submission to the Local Government Commissioner, supporting the transfer of parts of the Bowen Shire to the Burdekin Shire, referred to the likelihood that portions of Kirknie and Strathalbyn properties would be developed for irrigation purposes in the coming years. The Department acknowledged the economic development of the proposed irrigation work would be strongly linked to Burdekin Shire.

For the past decade, diversion of released water from the Burdekin Falls Dam to provide channel water and recharge aquifers for bores has led to the Burdekin Electorate now being regarded as the largest sugar producing region in Australia and the best sugar producing area in the World.

Regional Interests

Water is the lifeblood of the Burdekin Electorate. The district has the reputation for the highest efficiency and productivity amongst rural producing areas in the world – often doubling yields achieved in lesser un-irrigated farming areas.

The North and South Burdekin Water Boards constituted in May, 1965 and March, 1966 respectively were created to "utilise part of the flow of the Burdekin River to replenish the subterranian water supplies part of the Burdekin Delta and to thereby increase the quantity and improve the quality of the supply available from this source for irrigation, domestic, stock and industrial purposes".

The Burdekin Shires River Improvement Trust was recently constituted under *The River Improvement Trust Act 1940 – 1997* following the amalgamation of The Burdekin River and Haughton River Improvement Trusts. There were considerable advantages in amalgamating both Trusts, particularly following the transfer of Giru and environs from Thuringowa City to Burdekin Shire as a result of the review of external Local Government boundaries of the Cities of Townsville and Thuringowa and the Shire of Burdekin in 1993.

There has been tremendous development associated with the Burdekin Dam and infrastructure associated with it. The Burdekin Electorate on its northern boundary (Townsville City area) has

experienced increased growth. The estimated residential population of the Burdekin Shire (Census 1996) has remained static.

There are sound economic and regional grounds for retention of the Burdekin Shire, North and South Burdekin Water Boards and Burdekin Rivers Improvement Trust within the boundaries of the one State Electorate and the Burdekin Shire Council supports the retention of these areas within the Burdekin Electorate.

Communication and Travel Within Proposed Electoral District

The Bruce Highway and north coast rail line passes through the Burdekin Shire. The road network of National State and Local roads ensures ease of access to all corners of the Electorate.

Demographic Trends

In supporting retention of Burdekin Shire in its entirety within the boundaries of the Burdekin Electorate, Council provides, in support of its submission, information on the demographic and socio-economic characteristics of the Burdekin Shire. Council commissioned the Department of Local Government and Planning to prepare this information taken from the 1996 Census Report Queensland.

Conclusion

Council is satisfied that it has provided relevant information to support retention of the Burdekin Shire within the boundaries of the Burdekin Electoral District. Future growth potential is aligned to further development in the Burdekin River Irrigation area. For such development to proceed with Government support, requires that community of interest, economic considerations and demographic trends are taken into account. All these considerations have been taken into account to this time with resulting benefits to the community with Council, River Trust and Water Board working in partnership with Department of Natural Resources and other Queensland Government Departments in the development of the Burdekin Electoral District's potential.

When due consideration is given to the *Electoral Act 1992* in terms of legislative reasons to bring about a redistribution, clearly there is no evidence to support changes to the Burdekin Electorate.

I trust the facts and circumstances relied on by the Burdekin Shire in support of retention of the existing boundaries of the Burdekin Electoral District will be taken into account by the Commission.

I look forward to receiving your advice that Council's representations have been supported by the Commission.

Yours faithfully,

Junat

G.J. Webb, <u>CHIEF EXECUTIVE OFFICER</u>.

Enc.

QRC/SI4

BURDEKIN SHIRE

This discussion on the demographic and socioeconomic characteristics of Burdekin Shire should be read in conjunction with the Queensland analysis (Section 1 pages 1 to 12) and the key data for Burdekin Shire (pages 238 and 239) of 1996 Census Report Queensland.

POPULATION

Population and average annual growth rate

The population count of Burdekin Shire on Census night 1996 was 18,957 persons, an increase of 0.4 per cent per annum since 1991 and 0.1 per cent per annum in the ten years between 1986 and 1996. Between the 1986 and 1996 Censuses, the population increased by 150 persons.

The estimated resident population of Burdekin Shire at 30 June 1996 was 18,955 persons, representing a decrease of 0.2 per cent between 1986 and 1991, and a similar decrease between 1991 and 1996. In the ten years between 1986 and 1996, the resident population declined by 448 persons.

Broadly speaking, the difference between Census population count and the estimate of resident population reflects the number of persons who were counted away from their usual residence on Census night, overseas visitors to Australia, and those missed from the Census altogether.

The similarity between the ERP and Census population count in Burdekin Shire in 1996 can be attributed to the fact that the number of persons away from their usual residence on Census night almost exactly equalled the 1,128 visitors from Australia and 87 visitors from overseas who were in the Shire.

Age Structure

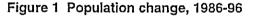
As the population pyramid (page 238 of 1996 Census Report Queensland) shows, the age structure of Burdekin Shire was very different to that of Queensland (refer to Figure 1.1 in 1996 Census Report Queensland). In particular, between 1986 and 1996 there were small increases in the majority

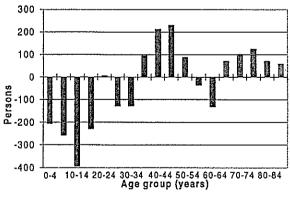
QRC/S14

of age groups 20 years and older, but these increases were offset by losses in the younger age groups. In particular, the number of males under 20 years and females under 35 years declined between 1986 and 1996. In percentage terms, the 10-14 year age group made up 9.5 per cent of the population in 1986 declining to 7.6 per cent in 1996. When compared to Queensland, the Shire also had relatively large percentages of persons in the over 55 year age groups. For example, persons aged 65-69 years made up 4.1 per cent of Burdekin Shire's population compared with 3.5 per cent for Queensland as a whole.

The loss of persons in the younger age groups is expected to be mainly due to two contributing factors: movement out of the Shire for study considerations and movement out of the Shire for employment opportunities.

Figure 1 (compare with Figure 1.2 in 1996 Census Report Queensland) illustrates the population change in the Shire between 1986 and 1996, clearly showing the losses in younger age groups and small gains in older age groups. In common with Brisbane City, the Shire had fewer persons aged 60-64 years in 1996 compared with 1986. This cohort represents people born in the depression years when birth rates were low.





Source: ABS, cat Nos 3224.3, 3235.3 and unpublished data

Average age

The average age of the population of Burdekin Shire increased from 33 years in 1981 to 35 years in 1996 and remains higher than the Queensland average.

Birthplace (countries)

Almost nine out of every ten persons in Burdekin Shire were born in Australia (compare Table 1 with Table 1.8 in 1996 Census Report Oueensland). The Shire had a lower percentage of persons born overseas than the Queensland average, although the Burdekin percentage increased slightly between 1986 and 1996. Also unlike Queensland, there were more people born in Other Europe (Croatia, Germany, Greece, Hungary, Italy, Macedonia. Malta, Netherlands, Poland, Serbia and Montenegro) than in UK, Ireland & NZ (compare Figure 2 with Figure 1.3 in 1996 Census Report Queensland). Nevertheless the percentage of persons born in Other Europe declined from 5.6 per cent in 1986 to 4.5 per cent in 1996 and the numbers declined by 209 persons. One factor affecting this decline may be the older age structure of this group of migrants from Europe..

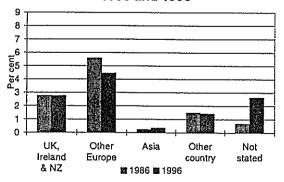
Table 1 Birthplace (countries)(a), 1986 and 1996

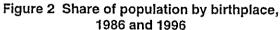
	Change	Av annual % change	% Sha popula	
	1986-96	1986-96	1986	1996
Australia	-89	-0.1	89.2	88.3
UK, Ireland & NZ	-1	0.0	2.8	2.8
Other Europe	-209	-2.2	5.6	4.5
Asia	22	4.1	0.2	0.4
Other country	-12	-0.4	1.5	1.4
Not stated	373	14.7	0.7	2.7
Total	84	0.0	100.0	100.0

(a) excluding overseas visitors

Source: ABS, Census of Population and Housing, 1986 and 1996

The percentage of persons born in Asia remains low at 0.4 per cent, when compared with the Queensland average of 1.9 per cent in 1996.





Source: ABS, Census of Population and Housing, 1986 and 1996

Overseas born and Indigenous Australians

QRC/S14

At the 1996 Census, there were 1,714 persons in Burdekin Shire who were born overseas. They represented 9.1 per cent of the population, far below the average share for Queensland as a whole (16.8 per cent), and a decrease of 181 persons or 1.0 per cent per annum since 1986.

The number of Indigenous Australians increased in the Shire between 1986 and 1996, from 446 persons to 639 persons. Their share of population (3.4 per cent) was higher than the Queensland average (2.9 per cent), and their rate of growth at 3.7 per cent per annum was faster than the estimated resident population growth in the Shire. There has been an increasing propensity for Indigenous Australians to identify their ethnicity in successive Censuses and this rate of growth may reflect increased self identification as well as natural increase.

EDUCATION

Type of educational institution

At the 1996 Census, 3,925 persons in the Burdekin Shire were attending an educational institution. This represented 20.8 per cent of the population and was a lower percentage than for Queensland as a whole (23.3 per cent). However, the 434 persons studying at a Technical or Further Education institution (2.3 per cent of the population) was higher than the Queensland average (1.9 per cent), whereas the 163 persons at University or other Tertiary (0.9 per cent of the population) was lower than the Queensland average (3.4 per cent).

As Table 2 shows, the number of children at school declined between 1986 and 1996. Lack of growth in the numbers of school children is the result of the ageing age structure of the Shire and the decline in population in these age groups. Table 2 can be compared with Table 1.12 in *1996 Census Report Queensland*.

Table 2 Type of educational institution being attended(a), 1986 and 1996

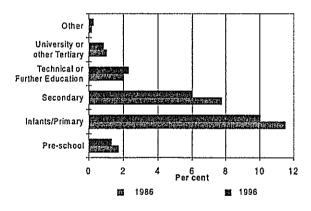
	Change	Av annual % change	% Share of population	
	1986-96	1986-96	1986	1996
Pre-school	-74	-2.6	1.7	1.3
Infants/Primary	-267	-1.3	11.5	10.0
Secondary	-321	-2,5	7.7	6.0
Technical or Furl	ner			
Education	56	1.4	2.0	2.3
University or othe	r			•
Tertiary	-30	-1.7	1.0	0.9
Other	19	4.7	0.2	0.3
Total attending	-617	-1.4	24.2	20.8
Not attending	978	0.7	70.4	75.1
Not stated	-255	-2.8	5.4	4.1
Total	106	0.1	100.0	100.0

(a) excluding overseas visitors

Source: ABS, Census of Population and Housing, 1986 and 1990

Comparison of Figure 3 with Figure 1.4 in 1996 Census Report Queensland confirms the percentage decline in attendance at all educational institutions, with the exception of Technical or Further Education.

Figure 3 Share of population by type of educational institution, 1986 and 1996



Source: ABS, Census of Population and Housing, 1986 and 1996

Qualification (highest level)

At the 1996 Census, 4,633 persons aged 15 years and over in the Burdekin Shire had a qualification. This represented 31.3 per cent of all persons aged 15 years and over in the Shire and compares with 38.5 per cent for Queensland as a whole.

Between 1991 and 1996, an additional 511 persons obtained a qualification and almost all these were Bachelor degrees (188 persons) or Skilled Vocational qualifications (340 persons) (compare Table 3 and Table 1.14 in *1996 Census Report Queensland*). By 1996, almost four out of every ten persons in the Shire had a Skilled Vocational qualification compared with three out of every ten in the State. $\Box \mathcal{RC} / SI$

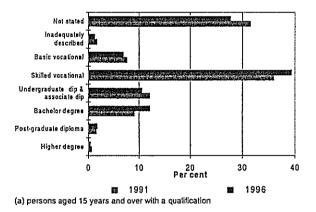
Table 3 Qualification (highest) level(a), 1991 and 1996

	Change 1991-96	Av annual % change 1991-96	% Share of population 1991 1996	
	1001 00	1001 00	1001	1000
Higher degree	-6	-5.3	0.6	0.4
Post-graduate diploma	17	4.8	1.6	1.7
Bachelor degree	188	8.5	9,0	12.1
Undergraduate diploma				
& associate diploma	-8	-0.3	12.1	10.6
Skilled vocational	340	4.2	36.0	39.3
Basic vocational	7	0.4	7.6	5.9
Inadequately described	-13	-4.0	1.7	1.2
Not stated	-14	-0.2	31,5	27.7
Total	511	2.4	100.0	100.0

(a) Persons aged 15 years and over with a qualification Source: ABS, Census of Population and Housing, 1991 and 1996

While Figure 4 (compare with Figure 1.5 in 1996 Census Report Queensland) shows that the distribution of qualifications in Burdekin Shire is, at first glance, very similar to that of Queensland, the comparatively high level of Skilled Vocational qualifications is clearly illustrated.

Figure 4 Share of population(a) by gualification level, 1991 and 1996



Source: ABS, Census of Population and Housing, 1991 and 1996

DWELLINGS AND HOUSEHOLDS

Dwelling Structure

The majority of private dwellings in Burdekin Shire in 1996 were separate houses, with all other types of dwellings making up 13.3 per cent compared with 24.5 per cent for Queensland (compare Table 4 with Table 1.16 in *1996 Census Report Queensland*). However, since 1986, the share of semi-detached, terrace, townhouses, flats, units and apartments in Burdekin Shire has increased from 5.2 per cent to 7.8 per cent of all private dwellings.

Table 4 Private dwellings, 1986 and 1996

	Change		% Share of private dwellings	
	1986-96	1986-96	1986	1996
Separate house Semi-detached etc	355 235	0.6 5.3	79.2 5.2	76.5 7.8
Other dwelling Not stated	85	2.4	4.8	5.5
	103	15.0	0.5	1.8
Unoccupied dwelling	-81	-1.2	10.4	8.3
Total private dwellings	697	1.0	100.0	100.0

Source: ABS Census of Population and Housing, 1986 and 1996

Household type and family type

Compared to Queensland, Burdekin Shire had a higher percentage of persons in family households and a lower percentage of persons in non-family households (compare Table 5 with Table 1.22 in 1996 Census Report Queensland). Between 1991 and 1996 there was a decline of 166 in the number of persons in family households, mainly as a result of a decline of 869 persons in families comprising couples with children. Nevertheless, nine out of every ten persons in Burdekin Shire lived in a family household.

The proportion of persons in lone person households increased by 266 between 1991 and 1996, making up 8.6 per cent of the population. However, this share was comparable with the average for Queensland as a whole.

QRC/SI4

Table 5 Persons in family, lone person and group households, 1991 and 1996

	Change		% Share of population	
	1991-96	1991-96	1991	1996
One family				
Couple with children	-869	-1.6	64.2	58.7
Couple without children	467	2.8	18.1	20.7
Oné parent	139	2.2	7.0	7.7
Other	7	0.9	0.8	0.9
Multi family	90	10.2	0.8	1.3
Total family	-166	-0.2	91.0	89.3
Lone person	266	4.0	7.1	8.6
Group	32	1.9	1.9	2.1
Total persons	132	0.2	100.0	100.0

Source: ABS Census of Population and Housing, 1991 and 1996

Average number of persons per dwelling

The average number of persons per dwelling in Burdekin Shire has remained almost identical to the Queensland average varying by little more than one percentage point over the past ten years. The occupancy rate for separate houses declined from 3.2 persons in 1986 to 2.9 persons in 1996. Similarly the occupancy rate for semi-detached etc declined from 1.9 to 1.8 persons between 1986 and 1996.

Tenure type

House ownership and purchase continues to be the most popular tenure type in Burdekin Shire with more than half of all occupied private dwellings fully owned, and a further 15.5 per cent being purchased. Rented housing authority dwellings made up 2.0 per cent of all occupied private dwellings in 1996 (compared with 3.8 per cent for Queensland).

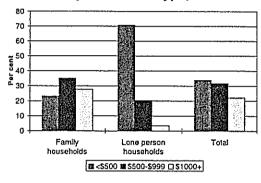
Over the last ten years, the pattern of tenure type has varied little in the Shire, with the percentage of rented dwellings increasing marginally as the percentage of dwellings being purchased has decreased.

Weekly household income by household type

Of the 6,766 households in Burdekin Shire in 1996, 2,296 or 33.9 per cent received a household income of less than \$500. This was slightly lower than the 36.3 per cent for Queensland as a whole.

At the other end of the scale, 596 households in Burdekin Shire (8.8 per cent) received an income of \$1,500 a week or more. This was slightly higher than the 8.3 per cent for Queensland. Overall, as Figure 5 shows, the general distribution of household income between household types was very similar to that of Queensland. Family households (which include two working parents, and where young adults may also contribute to the household income) had above average percentages of high income households. On the other hand, a high proportion of lone person households had low incomes.

Figure 5 Share of weekly household income by household type, 1996



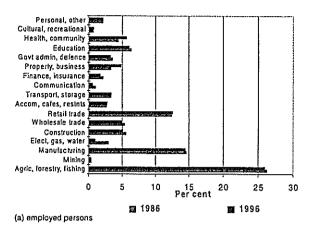
Source: ABS, Census of Population and Housing, 1996

EMPLOYMENT

Industry

Although the distribution of household income in Burdekin Shire was somewhat similar to that of Queensland, the industry structure of Burdekin Shire was very different, with workers concentrated into three main industries: Agriculture, forestry, fishing, Manufacturing, and Retail Trade (compare Figure 6 with Figure 1.7 in 1996 Census Report Queensland). Also, unlike Queensland, the broad industry structure was more evenly divided between Production and Service Industries (compare Table 6 with Table 1.27 in 1996 Census Report Queensland). In 1996, 48.6 per cent of employed persons worked in Service Industries in Burdekin Shire and 46.9 per cent in Production Industries.

Figure 6 Share of population(a) by industry, 1986 and 1996



Source: ABS, Census of Population and Housing, 1986 and 1996

In 1996, 25.9 per cent of Burdekin Shire's workforce (2,269 persons) was employed in Agriculture, forestry and fishing; 14.5 per cent in Manufacturing, and 12.6 per cent in the Retail Trade.

In the ten years between 1986 and 1996, the majority of industries increased their workforces. However, there was a loss of 132 jobs or 8.9 per cent per annum in the Electricity, gas and water industry, and minor losses in Communication services and Finance and insurance.

Although Production Industries employed almost half of the workforce in 1986, this percentage declined to 46.9 per cent in 1996 (compared with 25.2 per cent for Queensland).

Table 6 Industry, 1986 and 1996

	Change	Av annual Change % change		e of tion
	1986-96	1986-96	1986	1996
Production				
Industries	434	1.1	49.8	46.9
Agric, forestry, lishing	339	1.6	26.2	25.9
Mining	1	0.3	0.4	0.4
Monufacturing	191	1.6	14.6	14.5
Elect, gas, water	-132	-8.9	2.9	1.0
Construction	35	0.8	5.6	5.1
Service Industries	755	2.0	47.4	48.6
Wholesale trade	31	0.8	5.4	4.9
Retail trade	182	1.8	12.4	12.6
Accorn, cafes, restnis	42	1.9	2.7	2.7
Transport, storage	49	1.8	3.3	3.4
Communication	-23	-3.5	1.0	0.6
Finance, insurance	-10	-0.6	2.2	1.7
Property, business	176	5.5	3.3	4.8
Govt admin, defence	27	1.0	3.5	3.3
Education	63	1.3	6.3	6.1
Health, community	171	4,3	4.4	5.7
Cultural, recreational	15	2.6	0.7	0.8
Personal, other	32	1.9	2.1	2.2
Non-classifiable	141	20.8	0.3	1.9
Not stated	54	2.7	2.4	2.7
Total employed persons	1384	1.7	100.0	100.0

Source: ABS, Census of Population and Housing, 1986 and 1996

Labour force status

At the 1996 Census, there were 9,226 persons in the labour force of Burdekin Shire. Of these 69.2 per cent were employed full-time (a higher percentage than for Queensland as a whole at 61.2 per cent) and 22.6 per cent were employed part-time (a lower percentage than for Queensland as a whole at 27.2 per cent). As with the Queensland labour force, the percentage of persons employed part-time continued to rise but, unlike Queensland, the percentage in fulltime employment also increased. Much of this increase was due to the considerable decline in unemployment from 8.9 per cent in 1986 to 5.3 per cent in 1996. The unemployment rate in Burdekin Shire has consistently been lower than that for Queensland and this decline of 3.6 percentage points compares with 1.7 percentage points for Queensland in the same period.

Occupation

The broad occupational structure in Burdekin Shire in 1996 was very different to that of Queensland as a whole (compare Table 7 with Table 1.30 in 1996 *Census Report Queensland*). Of employed persons, 42.4 per cent were in the blue collar category (32.5 per cent for Queensland), 34.0 per cent were in the white collar category (35.4 per cent for Queensland) and 20.7 per cent were in the grey collar category (29.7 per cent for Queensland). This structure reflects the agricultural nature of industry in the Shire with its high percentage of Managers and administrators, and Labourers and related workers.

Table 7 Occupation (%), 1996

% Share

White collar workers	34.0
Managers and Administrators	16.9
Professionals	8.5
Associate Professionals	8.6
Grey collar workers	20.7
Advanced Clerical, Sales and Service Workers	3.4
Intermediate Clerical, Sales and Service Worken	10.7
Elementary Clerical, Sales and Service Workers	6.5
Blue collar workers	42.4
Tradespersons and Related Workers	12.9
Intermediate Production and Transport Workers	14.4
Labourers and Related Workers	15.1
Total employed persons (including	
inadequately described and not stated)	100.0

Source: ABS, Census of Population and Housing, 1996

Dear Secretary,

...e Secretary. QUEENSLAND REDISTRIBUTION COMMISSION. Locked Bag 3300 Brisbane Q. 9001 Q

QRC/SIS L

John Wakely 300 Ernest Street. Lota Q. 4179



15th. November 1998

The following Observations and Suggestions are offered to assist your Commision, with its Task to REDISTRIBUTE the 89 State Electorates of Queensland, as are now due.

As a CONSTITUENT of LYTTON for many years. A Resident 1964-68 and 1982-98; Property Owner there since 1968; Retired Real estate Agent who worked this area; a Member of a B.C.C.-Community Facilities Project; a former Student of Government at the University of Queensland, interested in GOOD GOVERNANCE I contributed Submissions to the "Fitzgerald Inquiry" and E.A.R.C. on ELECTORAL ISSUES; although I am not a Member of any Political Party-THIS FOCUS IS ON LYTTON. You will note that I am utilising your Commission Statistics, Schedule "A" & C.C.D.:-

From Schedule "A"- 24,559 State AVERAGE DISTRICT ENROLMENT xxx %DEVIATION from A.D.E. LYTTON Electorate- 23,555 11 as at 12,10.98 DEFICIT -4.09% 11 1,004 DEFICIT deviation If add extra Total required 17 11 :238 ÉXERA LYLLON Increase = + 10% = ** But if only add 1/2 " only= 5% Result is only 2;232 may be needed for State A.D.E. +5% ONLY so ADD existing 23,555 Lytton LYTTON total 787 = State A.D.E. + 5% weightage (날 Maximum) from 1998

(If the Commission determined to add 10% then to State A.D.E.; the Lytton Enrolment total would be --- 27,015 ENROLMENTS.)

From the Electorate Maps for LYTTON; CHAYSWORTH and BULIMBA; I looked for OPTIONS-especially for AFFINITIES OF INTEREST. The following are in a PREFERENCE RANK ORDER; for absorption within LYTTON for such REASONS as:-ENROLMENTS C.C.D.-No. Pref/Order

DUTODIUDITO	0.0.0.	rter/order
HEMMANT : -		
567	3200601	Α.
<u>613</u> 1180 total	3200602	В.
1180 total		
MANLY WEST:-		
403	3200814	С
350	3200812	D.
349	3200811	Ε.
1102 total+1180	above + 2,232 Enrolmer	nceded 98.
	FULOTUE	nts
Manly West:-		
529	3200802	F.
TINGALPA:-		
341	3200706	G.
Moreton Bay Heigh	its:-	
1116	3200703	H.

The LYTTON ELECTORATE encompasses the areas of WYNNUM, MANLY, LOTA north of the Lota/Tingalpa Creeks. Are Bayside and extend North to the Brisbane River, Port of Brisbane and Riverside LYTTON INDUSTRIAL Zone. Marine activities in Manly Harbour, and Acquarium Passgae, Brisbane River. Rail, Bus, Motor Vehicles, and good roads link everyone, the Community Facilities and Services, including :- M.P Office, Council Centre, Library, Clubs, Gultural and Sporting,, Parks, Pools, Schools-Private/Public Kindy, Pre, Primary, Secondry, T.A.F.E etc. Churches, HOSPITAL, Medical, Dental, Specialists, Vets, Child/Youth/Aged Care. SHOW PING (LANPASS Retirement Villages, Residential areas and much more, oil refinery, FORTS, etc.

Please note:-

HEMMANT (A.& B) is a SPECIAL area-which has been LINKED VERY STRONGLY HISTORICALLY and via FAMILY TIES throughout the LYTTON ELECTORATE AS DESCRIBED ABOVE, especially also for WORK, EDUCATION, HEALTH, FAMILY and RECREATION etc. This will increase as this area DEVELOPS explosively as is predicted. Manly West has similar links but not Historically. (F.G.H. are DEVELOPING RESIDENTIAL NEW AREAS can remain with CHATS-WORTH until next MAJOR REDISTRIBUTION; ultimately may join with LYTTON.

A.

@2

	,		
Queensland Redistribution Commission.	S NC	FILE No.	EX/79
Please also note the John Wakely -very detailed ELECTURAL	2 IZ	ACTION OFFICER	DEC
		REG. No. Qr	ec/515
Subulssion-208-Vol.2- May 1990 -Legislative Assembly Electoral	Keviez	DOCUMENTED	YES/ND
Stage 1 Voting System.		SCANNED	YES/NDB
and Submission 4-June 1990-State Electrol Review-(Issue Paper 6 The Secretary.) made to the E.A.R.C.	ATTACHED	YES/NO
QUEENSLAND REDISTRIBUTION COMMISSION. 300 Em	akely. est Street.	REPLY BY	
	risbane Q.4179	REPLY SENT	
Inched Dag 5500 Liteballe Q. 9001 Ist.Not	ember 1998	ECQ. RECORDS	LA
Dear Secretary,			
A REDISTRIBUTION of the 89 Queensland State Electorates are now due;			13/11
because of the many population fluctuations, and so as to accord with the Elector	al Act 1992.		
The Commission has determined -"24,559" as the "AVERAGE NUMBER of E	NROLLED ELECTORS fo	r.	
ELECTORAL DISTRICTS."		-	
Section 45 trefers to Electoral Districts of :- (A) less than 100 000 KM2 where Numbers of Percelled Electors down of VIE	6 d		
(A) less than 100,000 KM2 where Numbers of Enrolled Electors does not differ Enrolled Electors by more than 10%;	from the average Number of	۶ f	
but in (B) if the area is more than 100,000 KM2 the sum of the Number of Enrol	led Electors and the		
ADDITIONAL LARGE DISTRICT NUMBER does not differ from the average	number of Enrolled Elector	rs by	
more man 10%			
ADDITIONAL LARGE DISTRICT NUMBER means 2% of the number of KM District	12 in the area of the Elector	<u>ગ</u>	
Under Section 39 of the Electoral Act 1992- the NEED FOR A REDISTRIBUT.		4 4,	
aue to the POPULATION FLUCTUATIONS wherein some Electorates) doubt	
have Electors which would EXCEED , or BE LESS than the 10% tolerance weigh	ntage.		
Respectfully therefore- I suggest that Queensland should now JOIN the NATION	IAL (Federal, State		
and Local) DEMOCRACY VOTING STANDARDS ;so that the only, and consist that EACH STATE ELECTORATE shall have the SAME NUMBER of ENROL	tent criteria must be		
Regardless of such as "LARGE REMOTE LAND AREAS or numbers of Sheen	LLED VOTERS. Cattle Trees		
weath of Poverty.			
Because MEMBERS of PARLIAMENT in a DEMOCRACY are ELECTED to ; ; with the same numbers of Voters too.	REPRESENT PEOPLE ON	ILY	
Regin modern Overseland, it is well 1. (i) and the second			
For in modern Queensland -it is possible with new Technology such as Satelite Telecommunications, Teleconferencing, Free Dial Phones, Free Mail, Rapid Tra			
Hencopters, Motor Venicles especially 4 wheel drive Boats etc. etc. to a great that			
"THE TYRANNY OF DISTANCE" has been overcome making it more predice	1 for BOTH		
the ELECTOR and MEMBER of PARLIAMENT to deal more reasonably, and di each other.	rectly with		
In MODERN QUEENSLAND-the proper thing to do is to MORE APPROPRIAT	TELY RESOURCE EVERY	7	
MEMORIA OF PARLIAMENTS OTHER KEAL NEEDS are provided for			
In a few cases that could require USE of EXTRA MEETING PLACES, Staff, Equ FREE/NO CHARGE SERVICES provided for those who may be more DISTAN	ሞ		
ILE DEMOCRATIC NONSEINSE to provide an FXTRA 2% weighting for some		1 noth1	í
because they are deemed "LARGE REMOTE LAND AREAS 100,000.K.M.2 or	r larger"; for there is for	hallely si	<i>j</i>
·····································	11	// [

Ø 002

8

14 WILKIN RIVER HEADS QLD 4655 The decretary Lucensland Redestruction Commission, 160 allary Al Brisband Ild. QRC/S 16 Dear Sir. wish to regester my objection to the proposal that the Rever Heads area he transferred form Hervey Bay to the Maryborough Electoral District.

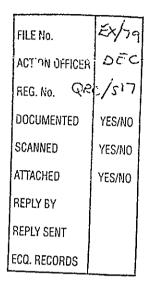
yours faithfully S.E. Baker

EX/79 FILE No. DEC ACTION OFFICER ark/sig REG. No. **<u><u>o</u>ded</u>imented** ELECTORAL COMMIS OUESPISLAI YES/NO SCANNED YES/MO ATTACHED YES/ND 16 NOV 1998 REPLY BY REPLY SENT RECEIVED ECO. RECORDS

V.& E.PAGE. 24 TRADEWINDS CL., HERVEY BAY, QLD.4655 12.11.98. QRC/S 17

THE SECRETARY, O.R.C





RE- DISTRIBUTION OF MARYBOROUGH/HERVEY BAY. ELECTORAL DISTRICTS.

We have been informed that there is a possibility that River Hds.,may be incorporated in the Maryborough Electoral District As our area is geographic removed from the Maryborough administration centre, a area closer to this centre would seem logical.

> Yours faithfully, E.PAGE.



A REPORT ON PROPOSED

REDISTRIBUTION OF ELECTORAL QRC/S18

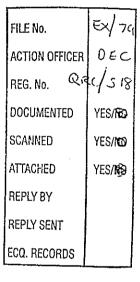
DISTRICTS WITHIN THE HERVEY

BAY AREA

Prepared for: Hervey Bay Branch National Party

Prepared by : Cr. Edward Sorensen 116 Bingham Rd Hervey Bay

Date: 12.11.98



and the second s	$^{\prime}$
1 S NOV 1998	
And a second state of the second dependence of the second state of the	İ
RECEIVED	

ر این از دارد بیشند د **سمع**اد منطقه مطلقه

<u> Page 1</u>

QRC/518

SUMMARY

This report has been written in response to a request by the Hervey Bay Branch of the National Party. This request was made on the 8.11.98.

It covers all districts currently in the Hervey Bay Electoral area that are least likely to be affected greatly by a proposed redistribution. It looks at the overall effect this redistribution would have on the existing level of enrolments and how these levels would be affected in the future.

It also involves proposals of new boundaries and other matters that have to be considered within the guidelines of Section 46 of the *Electoral Act 1992*.

Conclusions and Recommendations follow this report.

TABLE OF CONTENTS

Page 2 QRC/S18

Summary

1.0	District	s and boundaries of proposed	
	Redistr	ibution	Page 3
	1.1	District 3 100 110	
	1.1 1.2	District 3 100 101, 102, 103, 104, 105, 106, 107, 112, 115	
	1.3		
	1.4	Districts 3 071 705, 706, 714, 715, 716	
2.0	Reside	nces and enrolment figures	Page 4
	2.1	Hervey Bay	
~ ^			
3.0	Conclu	1sions	Page 5
4.0	Recom	mendations	Page 5
			-
Ap	pendix		
	1. Ma	ap of existing boundaries	
	2. Fig	gures of proposed changes	
	O NL		

3. Map of new boundaries

1.0 DISTRICTS AND BOUNDARIES OF PROPOSED REDISTRIBUTION

<u>1.1</u> District 3 100 110 which currently has its boundaries following the Bunya River, crossing the Hervey Bay/ Maryborough Rd and down the old railway line.

This district, which includes Aldershot and River View could be trimmed to the extent that all those south and west of the Susan River and Hervey Bay/ Maryborough Rd be relocated to another Electoral Area.

All of this area is rural and those living there have more to do with the Maryborough area as opposed to Hervey Bay.(See Appendix 1)

<u>1.2</u> Districts 3 100 101, 3 100 102, 3 100 103, 3 100 104, 3 100 105, 3 100 106, 3 100 107, 3 100 112, and 3 100 115 which cover Toogoom, Torbanlea, Howard and Burrum Heads.

The boundaries which surround them are from the Burrum River, down the coast to Toogoom and down Toogoom Rd. It then completes the circle by following the Bruce Highway back to the Burrum River near Childers. These districts are both rural and residential and would not be affected by any changes in their electoral area. They are closer to the rail line and main highway, thereby being more accessible to Maryborough, Bundaberg and Burnett. (See Appendix 1)

<u>1.3</u> Districts 3 100 108, 3 102 012 and 3 100 114 takes in Dundowran and the as yet, undeveloped part of Eli Waters.

These districts are zoned residential and are currently one of the largest growing areas in Hervey Bay according to the town's Strategic Plan. Their redistribution would lower Hervey Bays yearly growth rate considerably, thereby ensuring this enrolment level is kept within the preferred limits of the *Electoral Act 1992.* (See Appendix 1)

<u>1.4</u> Districts 3 071 705, 706, 714, 715, and 716 which includes Woodgate and Buxton have their boundaries from the Burrum River North. This affiliates them more with Burnett and Bundaberg. There is no easy road, river or rail infrastructure that allows these electorates to get to Hervey Bay. (Appendix 1)

Page 3 QRC/S18

Ì

2.0 RESIDENCES AND ENROLMENT FIGURES

2.1 Hervey Bay

At present, Hervey Bay is 14.09% over the average District Enrolment numbers. With a current yearly growth rate of 2.5%, this would quickly push that percentage rate up even further.

A redistribution of the area is necessary to follow the criteria and conduct of the *Electoral Act 1992* and lower the figures to an average level which is more acceptable.

The suggestions put forward in 1.0 <u>Districts and Boundaries of Proposed</u> <u>Redistribution</u> would lower the figure to 10% under the average. Hervey Bay has, with the districts in place at the moment, a total of 28019 electors. The proposed alterations would lower this figure to 22050. However, with the growth rate of 2.5%, this figure would increase to 23157 within two years. To counteract this and to keep within the criteria of the Act, placing District number 3 120 012 within another electorate would reduce this growth rate to about 1%.

This is preferable and means that it would be approximately 7-10 years before the average rate of district enrolment was reached.

(See Appendix 2)



3.0 Conclusions

This report suggests reasons for the redistribution of electoral districts within the Hervey Bay area. It has kept within the guidelines of the Act and proposed the logical and preferred changes.

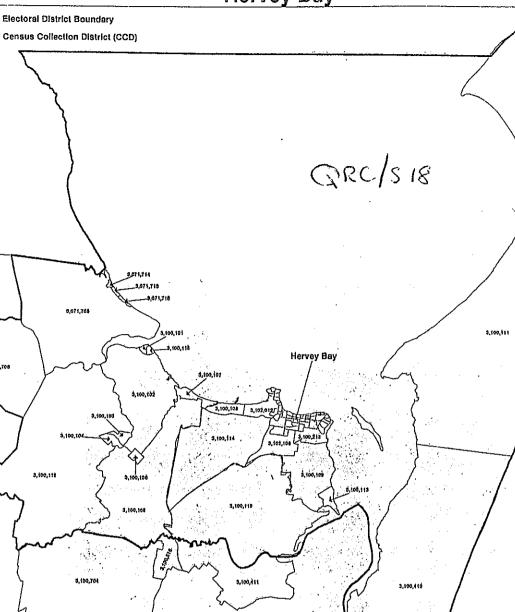
Hervey Bay would then consist of an area which includes Fraser Island, Urangan, Torquay, Scarness, Pialba, Point Vernon, Kawungan, Booral, Nikenbah, Wondunna, Eli Waters, and River Heads. (Appendix 3)

4.0 RECOMMENDATIONS

Hervey Bay is known for its tourism and of course the whale watching. This is the prime industry for this area. It is essential that Fraser Island be kept as part of the Hervey Bay electoral district and also River Heads, being the gateway to Fraser Island.

This very important tourism industry is the livelihood of most people in Hervey Bay.

It is of social, economic and regional significance that these areas be kept within Hervey Bay.



3,071,704

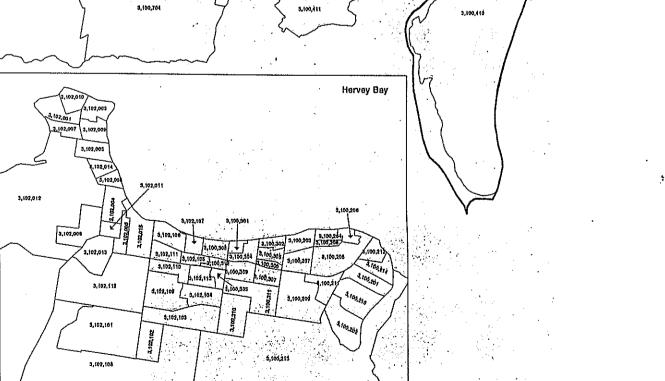
3,071,708

71,707

3,011,712

3,071,713

3,100,701



-

Appendix 1

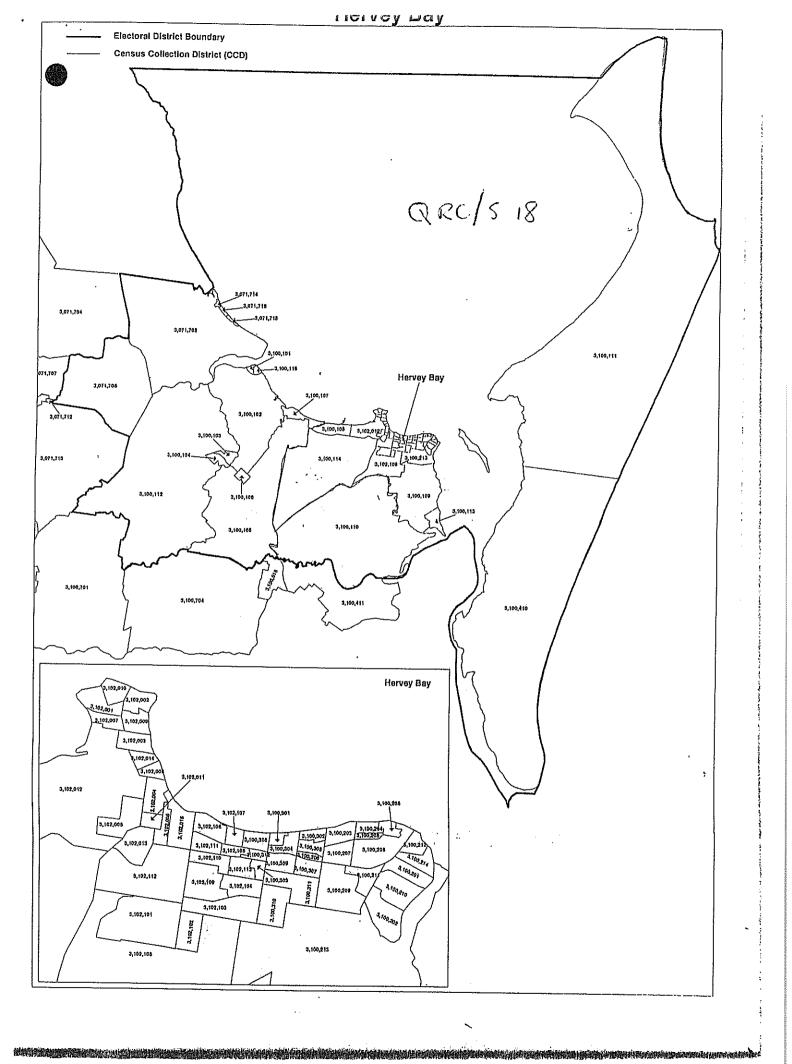
IICIUCY Way

APPENDIX 2

Enrolment Figures for Proposed District Redistribution QRC/518

District	<u>Residences</u>	Gross Enrolment
3 100 110	390	786
3 100 114	5	18
3 100 101	159	297
3 100 102	184	367
3 100 103	95	175
3 100 104	271	509
3 100 105	106	231
3 100 106	137	244
3 100 107	242	452
3 100 108	297	582
3 100 112	252	461
3 100 115	95	178
3 102 012	2	4
3 071 705	132	245
3 071 706	132	301
3 071 714	54	94
3 071 715	126	222
3 071 716	56	123
		 5968
		ملك ومراجع وتجاريهم والم
Total of Electors	28019	
Less	5968	

22051



Appendix 3



Our Ref: 5.05.01

BIGGENDEN SHIRE COUNCIL

ALL CORRESPONDENCE TO BE ADDRESSED TO "THE CHIEF EXECUTIVE OFFICER"

PO BOX 2 47 Edward Street **BIGGENDEN QLD 4621**

PHONE: 07 41 271 177 FAX: 07 41271 590 EMAIL: bigshire@isisol.c www.lgaq.asn.au/biggend.n



DEC

ls 19

YES/IC

YES/I

YES/ID

FILE No. 4 November, 1998 ACTION OFFICER QRC/5 19 REG. No. QR The Secretary DOCUMENTED **Oueensland Redistribution Commission** Locked Bag 3300 SCANNED **BRISBANE 9001** ATTACHED **REPLY BY** Dear Sir/Madam REPLY SENT **Redistribution Suggestions** ECO. RECORDS I refer you to the notice in the Queensland Government Gazette inviting Members of the Public to lodge redistribution suggestions with the Commission.

Your Ref:


The Council considered this matter at the last Meeting. I have been requested to advise the Commission that the Council wishes the whole of the Shire of Biggenden to remain in the Callide electorate. The Council considers that the residents of the Shire would be best served by remaining in the Callide electorate.

It would be appreciated if the Council's request could be taken into account during the redistribution process.

Yours faithfully

07 - N

Allan Menham . CHIEF EXECUTIVE OFFICER



(74 Je H.M.O' SULLIVAN . 308 J. HICKEY MENUE . SLADSTONE 4630 FILE No. EX/79 Front 49733724. ACTION OFFICER DEC QRC/S20 QRC/SZO REG. No. DOCUMENTED YES/NO THE SECRETARY SCANNED YES/NGO QUEENSLAND, REDISTRIBUTION COMMISSION ATTACHED YES/NO LockE BAG. 3300 REPLY BY BRISSANE & 9001 REPLY SENT ECO. RECORDS Down Dir J. Mordan Please find enclosed my quemession Bith respect to redistribution of the State Spat of Seasstone which is currently. 3.9% over queta I lost formand to a garcunable consideration of this continuer.

Your Finnely Acher O' Surening Dip. B. J.P. QUAL A. QUAL

8739 (383 -----RECEIPED

~T

SUBMISSION REDISTRIBUTION OF GLADSTONE ELECTORATE

(1) This submission recommends redistribution of the Gladstone Electorate which is currently over quota by 3.90%, by the removal of the following booth areas.

BOOTH	1998 votes
AMBROSE	234
BENARABY	457
BRACEWELL	64
BUILYAN	69
CALLIOPE	1383
MT LARCOM	299
UBOBO	97

QRC/520

A total of 2603 votes was recorded at these booths at the most recent State Election.

This submission recommends, that these booths be included in the electorate of Callide which is 23.72% under quota.

The following rationale is offered :-

* Between 1995 and 1998 the enrolments within the Gladstone electorate increased by some 7%. This growth trend is expected to continue with several major industrial projects, mooted for the Gladstone region, adding to the already strong industry based economy of Gladstone. As a result, it is anticipated that, in its current format, the Gladstone Electorate would be more than 10% over quota by the year 2001. Votes registered at the booth areas as proposed for exclusion were 2495 in the year 1995, indicating a fairly static position in these areas compared to other sections of the Gladstone Electorate.

* The booth areas proposed for exclusion are in the inland rural area of the electorate and their economic base is not likely to be affected in the short term by the industrial growth of Gladstone.

These areas do not have a commonality of interest with Gladstone City and the Boyne Island/Tannum Sands district both of which are predominantly industrial based areas. Indeed their only connection to Gladstone is as its historical hinterland.

* The Callide Electorate is a predominantly rural based electorate, which has in the past more closely bordered the Gladstone Electorate to its south and west.

The areas proposed to be excluded are within 100 kilometres of Biloela, the main town centre in the Callide Electorate, and as such can be adequately serviced by it.

Between 1983 and 1989 the booth areas of Calliope, Benaraby, Builyan, Nagoorin and Ubobo, which represents a significant proportion of the proposed area for

exclusion, formed part of the Callide Electorate, and as such there is a clear precedent for their re-incorporation in that electorate which is so significantly under quota.

* The proposed new Electorate of Gladstone would include the townships of Boyne Island and Tannum Sands, Gladstone City, and Yarwun. The Bruce Highway would form its Western Boundary, the Narrows Road its Northern Boundary and Coluseum Road its Southern Boundary.

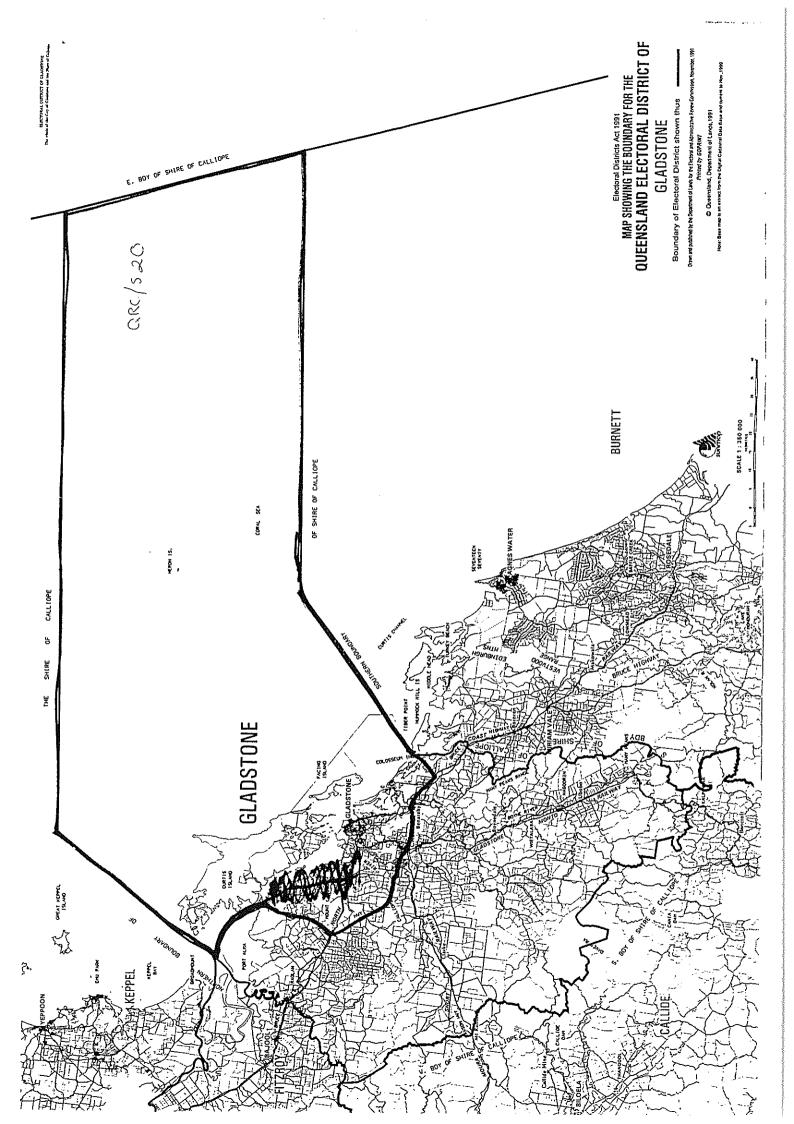
QRC/S20

* The resultant enrollment impact of the proposal is outlined below.

Current Enrolment Gladstone	25518 + 3.90%
Current Enrolment Callide	18733 - 23.72%
New Redistribution Gladstone	22915 - 6.30%
New Redistribution Callide	21136 - 13.52%

* The attached map outlines the new proposed boundaries for the electorate of Gladstone.

Deres X. Bes. J. Hurtay Coranne. \bigcirc .



QRC 5 21

M/S, 379, GELSOMINO RD, CHILDERS, 4660.

ILDERS, E.C.Q. 009020

To Redistribution Committee,


Dear Sir, Madam, I write this letter to you on behalf of the members of the Childers ALP branch. At our monthly meeting on the 7/9/98 with State branch president, Don Brown in attendance, the redistribution of the electorate of Burnett was discussed. Branch members informed Mr, Brown about certain problems they contend with in the electorate, and Mr, Brown invited us to write a letter to the committee on these issues. Firstly, members expressed the view that the square kilometre area of the electorate was toolarge, and out of proportion with other coastal electorates, and certainly needed to be scaled down in size for adequate workability for the following reasons.

During state elections, there are 42 polling booths listed for Burnett, and prior candidates for the seat have complained of the excessive number of booths scattered throughout the district, as well as having no real chance of visiting all of them on polling day. This is surely not in favour of any party wishing to represent itself in the expected manner. Commonly the Childers branch is told that the small coastal town of Woodgate being in the state electorate of Hervey Bay, is not rightly located for electoral purposes. Woodgate, being in the Shire of Isis, has got very strong ties with Childers, and Childers is the local Government establishment for the Isis Shire. The small village of Buxtonville on

the Isis river in the Isis Shire is not left out of the problem. Many Buxtonville residents feel that they are in between Government body decisions in their electorate, and not recognised because of their location. To shed some light on the matter, members of the Childers branch of the ALP have stated that the prior electoral boundry, once called the seat of Isis was more favourable for the residents of the district. The reason being that Childers is better able to service small towns like Howard and Torbanlea, and common community links over time are still strong, with Howard Secondary School students attending the Isis District High School today.

Finally with regard to Federal elections, The seat of Hinkler causes problems on top of those prior issues, as it cuts through the the Burnett electorate, and takes in Woodgate and Buxtonville I hope that these concerns can be noted by you and a reply given to the Childers Branch of the ALP.

> YOURS SINCERLY, JC,GILLESPIE, SECRETARY, CHILDERS ALP.





VIETNAMESE FORUM FOR MULTICULTURALISM ỦY BAN NGƯỜI VIỆT VẬN ĐÔNG ĐA VĂN HÓA

P.O.Box 237, Mount Ommaney, QLD 4074, AUSTRALIA - Email: vnforum@hotmail.com

QRC/SZZ

00902

NC

YES/ND

YES/M

YES/MOD

FILE No.

REG. No.

REPLY BY

DOCUMENTED

Queensland Electoral Commission 484-488 Queens Street BRISBANE 4001

Ref: Submission for Electoral Boundary Changes - Mt. Ommaney Electorate ACTION OFFICER

1.- CURRENT SITUATION.

Currently the suburb of Darra is split between 2 State electorates, Mt. Ommaney and AllACHED Inala. This situation does not occur for Federal and Council electoral boundaries whereby all Darra residents belong to the same electorates, Ryan in the Federal case and Ward of Richlands in the Council case.

REPLY SENT Socially the Vietnamese community in both State electorates are using the same services and facilities. ECO. RECORDS

For schooling, many children from the Centenary suburbs attend the Darra Jindalee Catholic (Primary) School. Similarly high school students from the Darra suburb attend Oxley Secondary College which offers LOTE (Languages Other Than English) subjects and caters specially for students with ethnic backgrounds. It is also envisaged that when the Centenary State High School opens at the start of the 1999 school year, it will attract a large number of enrolments from Vietnamese students in

Culturally, the Council library in Mt. Ommaney is well patronaged by Vietnamese residents in Darra since the Vietnamese language section was established there 2 years ago.

Economically, Vietnamese specialty shops in Darra are supported by the community living in both Darra and Centenary suburbs.

2.- IMPACT.

As far as the Vietnamese community in the south-western suburbs is concerned, the current situation of belonging to 2 different State electorates has the following

(a) Confusion: Voters find that in some elections, they have the same candidates to choose from as their neighbours on the next street, but in otherelections, they don't. The confusion is more noticeable among voters of Vietnamese CONTISSION background with limited knowledge of English to comprehend the reason of such.

16 NOV 1998

QRC/522

Submission for Electoral Boundary Changes - Mt. Ommaney Electorate (p.2)

(b) Lack of cohesiveness in the community activities: With one half of the community in Darra belonging to the electorate of Mt. Ommaney and the other half Inala, it has become difficult to coordinate community activities, especially when approaches to State authorities are necessary.

3.- PROPOSAL.

More and more Vietnamese people have moved in to reside in the Centenary suburbs, increasing the community population on the western side of the railway line. A unique representation in Parliament is necessary for the whole community in the area.

For all of the above reasons, the Vietnamese Forum For Multiculturalism submits that the remainder of the Darra suburbs should be annexed into the Mt. Ommaney state electorate for cohesiveness and overall community benefits.

Brisbane 16 November 1998

H.V. Tran

(Mr.) Viet TRAN Convenor

QRC/S 23

P.O. Box 213 BUNDABERG Q 4670 11 November, 1998

The Secretary Queensland Redistribution Commission Locked Bag 3300 BRISBANE Q 9001

EX/79 FILE No. ACTION OFFICER DEC /s 27 Ret REG. No. DOCUMENTED YES/MD SCANNED YES/10 ATTACHED YES/NO REPLY BY REPLY SENT ECO. RECORDS


Dear Secretary.

As it has been proposed that there should be a re-drawing of the Queensland Electoral boundaries. I have a suggestion to make regarding the composition of the State seat of Bundaberg.

I am a teacher at the Avoca State School and so am well aware that during the recent State election residents in that suburb of Bundaberg were confused, and indeed some were very annoyed, when they found that although they are citizens of Bundaberg, and pay rates to the Bundaberg City Council, they must for vote in the electorate of Burnett for a State representative.

The suburb of Avoca, to the boundary of McCoy's Creek, is very much a part of the urban make-up of Bundaberg, and is quite close to the Bundaberg CBD. The community interest of its residents certainly lies with Bundaberg rather than with distant parts of Burnett region. For this reason I believe that it should be included in the State seat of Bundaberg.

Yoursfaithfully 19 Fairc loth PatFaircloth



QRC S24 FILE No. ï. J. Hoge P. D. Box 890 ACTION OFFICER DEC Buddina, 0., 4575 14-11-98 QIC/S24 REG. No. DOCUMENTED YES/NO Old Redistribution Comm. SCANNED YES/REA ATTACHED YES/NO Dear Sir/Madam **REPLY BY** REPLY SENT ECQ. RECORDS SUGGESTIONS FOR ELECTORAL REDISTRIBUTION

Currently the coastal region of the Caloundra City Council is split between two seats - Caloundra and Mooloolah.

The split occurs in the residential area known collectively as Kawana Estates.

The Kawana residents who are included in Mooloolah, in general, feel a closer affinity to the seat of Caloundra than the areas covered by Mooloolah.

Not only are we separated from Caloundra township representation we are also divided in our local community between two electorates.

My recommendations are :-

1. The whole of Kawana Waters be included in Caloundra, with the rest of coastal Caloundra (within boundary size limits).

2. If that is not possible the whole of Kawana be included in the one seat - eliminate the split down the middle of the area.

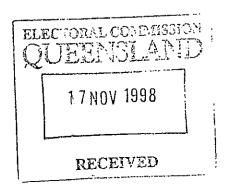
Kawana Waters is, in my opinion defined as the coastal area north of Currimundi Lake and up to the Mocloolah river.

This community has strong economic, social, lifestyle and communications links with Calcundra City and should be, if possible, included in the same electorate.

Yours faithfully

Hooe

(Terrence John Hoge)



328 Avalon Road SHELDON QLD 4157

16 November, 1998

Electoral Commissioner

Mr Des O'Shea

Fax: 3229-7391

Dear Sir,

QRC/S 25 FILE No. ACTION OFFICER DEC 1525 R REG. No. Electoral Commission of Queensland YES/NO DOCUMENTED SCANNED YES/X00 YES/ICO ATTACHED Reference: Electoral Redistribution REPLY BY REPLY SENT

I am hereby formally lodging my personal comments for the Electoral Redistribution in the ECQ, RECORDS hopes of achieving what I believe would be best for my area.

Sheldon, the area I live in, is very much unique in a number of ways from other areas of Capalaba Electorate. This is because:

- It is not a built-up highly residential area.
- There is nothing in common between it and the remainder of the electorate.
- Sheldon's location is in the very midst of the Co-ordinated Conservation Area of the • Koala Coast and subject to the Government's conservation proposals for this region.
- Because of it's isolation, it's semi-rural and natural make up, relatively low-density population and a future unlikely to change greatly.

Sheldon has a greater community of interest with the Redlands electorate, with almost identical similarities and consequently should be aligned with it.

Sincerely Yours

QEL. L

Robert Dickinson

07 38931136



QRC/SZ6

Electrol Commission Queensland G.P.O. Box 1393 Brisbane 4001

Re: State Redistribution

Bayside Family Day Care

Shop 4

66 Bay Terrace Wynnum 4178

To Whom It May Concern

I am writing to you regarding the coming State redistribution. I am a community worker in the Wynnum Area and I am a member of the Bayside Interagency Network comprising eighty two community organisations.

On numerous occasions I have participated in community network discussions regarding our community of interest. People in this locale do not consider the areas of Capalaba/Redlands or Cannon Hill/Morningside to be a part of the local community.

Therefore, in any redistribution where Lytton absorbed more area I would suggest a thorough examination of our community of interest be undertaken before the final decision is made. Manly West, Hemmant and Tingalpa are areas which would blend easily into the Lytton electorate.

Yours Faithfully

Linda Harnett Coordinator

16.11.98

FILE No. EXIX DEC ACTION OFFICER Q 's 26 REG. No. DOCUMENTED YES/NO SCANNED YES/NO ATTACHED YES/NO REPLY BY REPLY SENT ECO. RECORDS

FILE No. AF ACTION OFFICER c/s 27 61 REG. No. BOCUMENTED YES/RO QRC/S27SCANNED YES/NO YES/NO ATTACHED REPLY BY REPLY SENT ECQ. RECORDS

November 16, 1998

The Secretary Queensland Redistribution Commission Locked Bag 3300 BRISBANE Q 9001

Dear Sir/Madam,

In reference to the Newspaper advertisment inviting submissions from interested persons for the Queensland State electoral boundaries redistribution, I submit the following suggestions.

My submission is for the Western boundary of the Electorate of Bundaberg to be extended to Cummins Road back to the Burnett river, with the Southern boundary to be extended to Langbeckers Road.

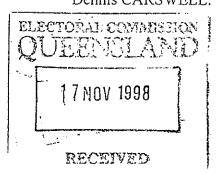
This would bring the boundaries of the Local Government area of Bundaberg and the State seat of Bundaberg into nearly the same area.

I have several reasons for this submission, as follows:

- 1. Reduce the confusion by electors of the City of Bundaberg having to vote for the Council of the City of Bundaberg, but in many cases being now placed in the electorate of Burnett in State elections.
- 2. The large growth area of population in this city would be in the added areas to the West and South.
- 3. Reduce the numbers in the area of Burnett and increase the number in Bundaberg to cover for many years.
- 4. To place such landmarks as the Bundaberg Campus of the Central Queensland University, the Bundaberg Airport, and the thriving business centre known as Sugarland Shoppingtown which comes under the umbrella of the area represented by the Member of Bundaberg.

Yours faithfully

Dennis CARSWELL.



K.A.D.R.A. Karana Downs & District Ratepayers Association Inc.

RE:

The Secretary,

Forestry House 160 Mary Street,

Dear Sir/Madam,

BRISBANE, QLD. 4000,

Floor 6.

\$

QRC/5 28

2 Nalya Crescent, Karana Downs, 4306.

16th November, 1998

モメ/ っく FILE No. Queensland Redistribution Commission DEC ACTION OFFICER x/s 23 REG. No. DOCUMENTED YES/MØ SCANNED YES/MO ATTACHED YES/NO **REPLY BY** REF: QRC/S. REPLY SENT We are writing to you to convey the community viewpoint that we wish to remain ECQ, RECORDS within the State Electorate of Moggill.

Mr. Des O'Shea, the Queensland Electoral Commissioner, has recently handed down the Commission's decision to place the areas of Karana Downs, Mt. Crosby, Kholo & Lake Manchester under the local authority of the Brisbane City Council, in the year

It was determined by the Boundary Review Commissioners, including Mr. O'Shea that our Community of Interest was with Brisbane and not with Ipswich. The above was gazetted (Vol cccxix Tuesday, 29th September, 1998, No. 22). Approximately 1874 residents voted in March to be part of Brisbane, whilst 435 voted to remain with Ipswich City Council.

We feel that as the people living in above areas, will be under the local authority of Brisbane, in the Pullenvale Ward, in the year 2000, then we should remain in the electorate of Moggill.

Yours faithfully,

Andrea Shearer - President.



Bwgcolman Community School

Post Office Palm Island Q 4816

The Secretary Queensland Redistribution Commission Locked Bag 3300 Brisbane QLD 9001. Phone: (077) 701127 Fax: (077) 701165

FILE No.

REG. No.

REPLY BY

REPLY SENT

ECO. RECORDS

ACTION OFFICER

DOCUMENTED

2

15

YES/RC

YES/M

YES/MC

Dear Sir, Madam

In response to the advertisement concerning the redistribution of State Electoral boundaries. We wish to bring to your attention the importance of Palm Island remaining in the Townsville Electoral District.

Reasons to support Palm Island remaining in the Townsville electorate are

Historical links: After removal from homelands, Townsville was the link to the mainland. Ninety eight years of lack of consultation in regard to government. Ninety eight years of forced history with communication through Townsville.

Government Links . All of Palm island links at all levels of government are through Townsville eg. Health: the Townsville General Hospital, Kirwan Women's Hospital, Education: State and commonwealth levels for both Catholic And State Schhools

Links to Barrier Reef Tafe, James Cook Cook University, Remote Area Teacher Education program, Primary and Secondary District Offices. Corrective services: Stuart Creek, Cleveland Centre.

Family Services: Stuar Creek, Creverand V Family Services Employment services: Centilink Natural Resources Marine parks Police Transport

Communication Links: Ferries, aeroplanes, barges, charters through Townsville with the links then to other places throughout the Queensland, Australia, and overseas. Townsville is the source of Radio, Television, and Telephone links,

Economic links: All major and minor business is directed through Townsville eg shops, clothing, retail, automotive, marine, hardware, building materials to name just a few.

Social Links: The huge Majority of people on Palm Island have family links through Townsville. These links provide family support for the people on Palm Island eg. Aplace to stay, friendship and, support

Political Links: Palm Island has historically been all three electorates. Past experiences have proved Townsville represents the best interests of Palm Island regardless of political affiliations. This is because of all the links centered on Townsville. Politicians from Thuringowa and Hinchinbrook have not been nearly as effective, due to the lack of links within these electorates.

We support and endorse the submission by Palm Island Council for Palm Island to stay in the electorate of

Townsville v/Armit

On behalf of the Bwgcolman Community School

GRC/5 29



4560

Member for NICKLIN PO Box 265 Nambour

Phone: (07) 54 416 933 Fax: (07) 54 416 255

QLD

QRC/S 30

Mr Des O'Shea Electoral Commissioner Queensland Electoral Commission GPO BOX 1393 BRISBANE 4001

Dear Sir

I refer to the current electoral redistribution and here by submit the following.

All redistribution's should take into account current local government boundaries, and work as closely as possible to comply with these in relation to the redistribution.


The commission should also insure that the redistribution will provide for a common community of interest.

Please have your office notify me as soon as further information becomes available.

Yours sincerely

111/11/14

Peter Wellington MP Member for Nicklin.





Please address all correspondence to: THE STATE SECRETARY, ALP (Qld.), P.O. Box 5032, West End Q 4101 1st Floor, TLC Building, 16 Peel Street, South Brisbane Q 4101



Tel: 07 3844 8101 Fax: 07 3844 8085

Ref:mk:sj:1117shanahan.doc

17 November 1998

His Honour Judge J P Shanahan Chairperson Queensland Redistribution Commission Locked Bag 3300 Brisbane 9001



Dear Judge Shanahan

Please find attached the Australian Labor Party Submission for the redistribution of Queensland State electoral districts.

The ALP would like to thank the Commission for permission to use the EDAMS computer mapping system and also thank ECQ staff for their assistance, advice and patience during the preparation of this submission and associated maps.

Please do not hesitate to contact me if you require clarification of any maters contained in this submission.

Yours sincerely

Mike Kaiser STATE SECRETARY

FILE No. ACTION OFFICER ACTION OFFICER REG. No. CC /S 31 DOCUMENTED SCANNED ATTACHED REPLY BY REPLY SENT ECQ. RECORDS

encl

Australian Labor Party

245Pm 2745Pm 171151121

Submission

to the

Queensland Redistribution Commission

November 1998

QRC/S

1.0 Introduction

7

QRC/5 31

- 1.1 The ALP welcomes the opportunity to make a submission for consideration by the Queensland Redistribution Commission for the drafting of new boundaries for the 89 state electorates.
- 1.2 The ALP is also pleased that this is the first opportunity after the EARC report into electoral fairness that Queensland electors have the opportunity to have a fair and independent review of electoral boundaries.
- 1.3 As the Redistribution Commission would be aware the Queensland Electoral Act 1992 was drafted in line with recommendations from the community and EARC. As such this the first opportunity for some parts of the Act to be used and the full meaning of Section 46(1-2) of the Act to be interpreted.
- 1.4 The ALP's submission will deal initially with the broad principles contained within the Act and then with specific recommendations for the 89 electorates.

2.0 Numerical criteria

- 2.1 Sections 45(1) and 45(2) allow for electorates to have an electoral tolerance of between +10% and -10% above or below the quota or average enrolment at the outset of the redistribution.
- 2.2 This criteria is similar to corresponding Commonwealth Electoral Act criteria.
- 2.3 For the purposes of the current re-distribution quota has been set at 24,559. This allows for a minimum electoral population of 22,103 and a maximum of 27,015 for each of the districts at the time of the distribution.
- 2.4 The Act also has an acknowledgment of the need for 'additional large districts' to have an additional number to be added to the number of electors for districts over 100,000 km². This additional number is calculated as 2% of the number of km² of the electorate. This currently applies to five electorates in the west and north of the State.

3.0 Further matters to be considered by Redistribution Commission

- 3.1 Section 46(1-2) sets certain policy criteria for the Redistribution Commission to consider when drafting the new electoral boundaries.
- 3.2 The first four criteria 46(1)(a-d) are similar to considerations contained in the Commonwealth legislation and provide for certain argumentative criteria around 'community of interest' and geographic considerations.
- 3.3 Section 46(1)(e) however is separate from the previous four because it provides a guide as to how the Redistribution Commission should handle demographic (growth) trends within the State.
- 3.4 Section 46(2) provides a guide as to the use of local government boundaries and certainly has been given strong observance in the drafting of the current regional and rural electorates.
- 3.5 The ALP submission will deal with each of these criteria in turn.

.

3.6 Community of Interest

QRC/531

- 3.6.1 Section 46(1)(a) needs to be given fair weight by the Redistribution Commission as this goes to the heart of electors feeling that they have a say in State Parliament from the local community. Evidence such as town, suburb, postcode boundaries should all be considered by the Redistribution Commission as guides for defining communities of similar social interaction and interest.
- 3.6.2 Input from community groups such as childcare centres, football clubs and Neighbourhood Watch Committees should also be considered.
- 3.6.3 Economic communities, State Regional Development areas and the distribution and catchment areas of shopping centres are also important considerations for the Commission.
- 3.6.4 Consideration of government service provision should also be taken into account when drafting electoral boundaries. Electorates serve the purpose by which electors vote for their Parliamentary representative, but also between elections how electors access government services and resolve problems. Parliamentarians are a key part of the day to day functioning of our system of government. Their role should be made as useful as possible by wherever possible matching government service catchments to electoral boundaries.

3.7 Means of Communication and Transport

- 3.7.1 Methods of transport such as roads should be considered in two ways. Roads can provide the spine of a community's interaction as well as providing a physical barrier to community interaction.
- 3.7.2 Each case needs to be taken on the merits of opposing arguments. There is no absolute rule that can be applied to how say freeways or main roads should be dealt with across the State.
- 3.7.3 In all areas communities on islands such as Bribie or Fraser Island should be considered with the both communication and transport in mind. Air routes and to a lesser extent ferry routes should provide the Redistribution Commission with clear guides as to the relationships between these island communities and the respective parts of the mainland.

•

3.8 Recognition of Physical features

Physical features whether natural or built can often provide a strong starting point for defining electoral boundaries. Rivers and mountain ranges should be taken into account as dividing different communities between electorates.

3.9 Recognition of Existing Electoral boundaries

- 3.9.1 This criteria should be viewed in the context that the current distribution of electors is such that large scale re-drafting of some boundaries will be necessary. However in the process of re-drafting if existing boundaries can be re-used then the ALP feels this would provide some electoral continuity for voters.
- 3.9.2 Existing boundaries will also provide a guide to existing communities of interest.

3.10 Growth Trends

GRC/S 31

- 3.10.1 The ALP submits to the Redistribution Committee that growth plays a role, but only of equal significance to the preceding four criteria.
- 3.10.2 It is deliberately placed in the legislation in Section 46(1) and not in the context of the quota tolerance of Section 45(1). It differs from the Commonwealth legislation that requires electorates to be within plus or minus two percent within 3.5 years after the redistribution has taken place.
- 3.10.3 Section 46(1)(e) refers to the need for electorates to be drafted in such a way as the need for the next re-distribution is be after 7.5 years or one year after the third election after the redistribution, whichever is the latter.
- 3.10.4 The need for a redistribution to take place arises when more than one third of electorates have exceeded the tolerance above or below the then quota for two consecutive months (Section 38).
- 3.10.5 It is interesting to note that the enrolment growth estimates provided by the Electoral Commission (ECQ) only run as far as a seven year prediction. The ALP is concerned that figures compiled for the redistribution exercise have certain inbuilt assumptions that may or may not hold true. The growth figures utilised by the ECQ' differ significantly from those used by the Australian Electoral Commission (AEC) and Australian Bureau of Statistics (ABS), particularly for inner-city Brisbane electorates.
- 3.10.6 The ALP suggests that reference also be made to the combined AEC/ABS data that has been used in many previous electoral distributions and can provide a useful benchmark for this distribution of Queensland state electorates.
- 3.10.7 The ALP believes that Section 46(1)(e) only sees the growth estimates as a guide to provide a general trend and that strict adherence to the numerical estimates would provide a less than satisfactory outcome.
- 3.10.8 The ALP believes that Section 46(1)(e) should be used as guide and not an absolute rule. The section is clearly provided in the context of the other criteria in Section 46. However, Section 46(1)(e) does give the Redistribution Commission the capacity to set particular enrolments knowing some electorates may grow beyond or decline below the 10% quota tolerance. In these instances it is only enough to ensure that Section 45 is fulfilled and that therefore Section 46(1)(a-d) can be given greater prominence.

4.0 Regional Seat Analysis

4.1 General Methodology

- 4.1.1 The issue of where and at which point the Redistribution Commission should begin its deliberations is vital. Queensland is a large state which a high proportion of regional urban centres. It is important to recognise the primacy of these centres. the regions which surround them and the key geographical features which influence demographic trends and general infrastructure development.
- 4.1.2 This submission has deliberately adopted a strategy of grouping electorates into distinct geographical blocks for the purpose of analysing enrolment trends and providing possible solutions for the Commission's consideration. The following

QRC/S 31

electorate analysis recognises these distinct regional blocks and proposes new sets of boundaries which acknowledge the inter-connectedness between electorates and regional groupings of electorates.

- 4.1.3 While the ALP does not propose that any particular grouping of electorates is more critical to this redistribution that any other, it is important that the Commission has a clear understanding of the general demographic tensions that exist throughout the state of Queensland. These tensions exist between areas of low enrolment growth — throughout the west of the state and in well-established urbanised areas like inner-city Brisbane — and high growth areas like the Sunshine Coast and Pine Rivers regions and the Logan-Beenleigh region.
- 4.1.4 The ALP does suggest, however, that the Commission begin by examining seats in the west, south-west and outer south-east of the State. The enrolment needed to build these seats to a level that will satisfy section 46(1)(e) of the Act will impact upon the remaining distributions that must occur between the low and high growth electorates along the Queensland coast.
- 4.1.5 A series of maps, produced on the ECQ's EDAMS software, has been provided to assist the Commission and should be considered in conjunction with the following arguments and comments. It is intended that the suggested boundaries illustrated on these maps indicate the general direction or flow of enrolments among electorates, and not necessarily hold the ALP to a specific view as to where a particular boundary should in fact be placed.
- 4.2 Western Region (Mount Isa, Gregory, Warrego, Charters Towers)
 - 4.2.1 The western seats are characterised by two key constraints: state borders and low enrolments. These constraints mean that these seats must expand to the coast to capture sufficient enrolment and area to fulfil the requirements of section 45(1)(b) of the Electoral Act.
 - 4.2.2 The low enrolments (even with additional large district numbers) and the lack of predicted enrolment growth suggest these seats must be set to the upper limit of the 10 per cent tolerance from the quota.

t

4.3 Cape York Region (Cook, Barron River, Cairns, Mulgrave, Tablelands, Hinchinbrook)

- 4.3.1 The seat of Cook has sufficient weighted enrolment and predicted growth to require very little change to its boundaries. The problem centres around the city of Cairns and south where low enrolments exist in all seats but Mulgrave.
- 4.3.2 This low enrolment, the lack of voters to the west and the natural boundary of the Great Dividing Range means that, starting with Barron River, these seats must move south progressively absorbing votes from the seat immediately below (see Map 1).
- 4.3.3 The current boundary between Tablelands and the coastal seats provides a reasonable division of community of interest and should be maintained. Kuranda is linked economically to Cairns, through tourism ventures like the Skyrail and the Kuranda scenic train. Strong infrastructure investment in both road and rail transport modes between Cairns and Kuranda reinforce this community of interest. Barron River logically should move south through the suburbs of Edge Hill and

November 1998 RC/S 31

Manunda, while Cairns absorbs enrolment from Bayview Heights and Moree, and Mulgrave can then take enrolment from the seat of Hinchinbrook by moving further south to include all of Innisfail and the towns of Mourilyan and Johnstone South.

- 4.3.4 Tablelands also needs to expand south, however there is little enrolment between the current southern boundary of Tablelands and the city of Charters Towers itself, nor is there sufficient area to incorporate which would allow section 45(1)(b) to apply. Tablelands needs to move to the coast south of the seat of Mulgrave via the region serviced by the Palmerston Highway. The seat of Hinchinbrook will be abolished with its vote absorbed by Charters Towers, Tablelands and Mulgrave (see Map 1).
- 4.4 Townsville Region (Townsville, Mundingburra, Thuringowa, Burdekin)
 - 4.4.1 As argued in the statement of broad principles, the Ross River represents a natural geographical boundary dividing Mundingburra and Townsville to the north from Burdekin to the south. Townsville should expand north to the Black River taking in the areas of Deeragun, Mount Low and Annaville.
 - 4.4.2 Palm Island should be retained in the seat of Townsville. This community accesses the bulk of its government services health, education and other social services from Townsville. Air and shipping (passenger and barge) links to and from Palm Island are almost exclusively to and from Townsville. Nearly all regionally sourced goods and services originate from Townsville. More significantly, family and community links with Townsville are very strong as a large number of former Palm Island residents now live in Townsville.
 - 4.4.3 These changes to the seat of Townsville allow Mundingburra to excise the suburb of Vincent up to Palmerston Street. Mundingburra can also expand west and excise sections of Kirwan from Thuringowa. These changes will provide sufficient new enrolment in the Townsville seats and, combined with movements to Charters Towers, bring the high growth seat of Thuringowa back to within current enrolment and growth tolerances (see Map 2).

4.5 Whitsunday Region (Whitsunday, Mackay, Mirani)

- 4.5.1 As with most urban regional seats in Queensland, the seat of Mackay has failed to grow in enrolment compared to its neighbouring seats. This allows the seat of Mackay to gain from Mirani the Andergrove and Beaconsfield areas to the north of the city (see Map 3).
- 4.5.2 The seat of Mirani currently forms an unusual upside-down 'L' shape. By absorbing enrolments from the seat of Charters Towers as it moves further north. Mirani can drop its 'tail' along the Capricorn Coast and form a more compact seat extending from the Hay Point coal loading facility through Sarina out to the coal areas of Glenden and Moranbah (see Map 4).
- 4.5.3 Current enrolment and growth in the seat of Whitsunday are within tolerance levels and consequently the seat requires little adjustment.

RRC/5 31

4.6 Central Coast Region (Keppel, Rockhampton, Fitzroy, Callide, Gladstone)

- 4.6.1 As in most regions, growth in the coastal communities has far outstripped the older and more established communities inland. In this case the Capricorn Coast seat of Keppel will need to shed enrolment to neighbouring Fitzroy and Rockhampton (see Map 5).
- 4.6.2 The movement of Mirani to the coalfields to the north and pressure from the Rockhampton seats will allow Keppel to shed suburbs and communities north of Rockhampton and extend north to below Cape Palmerston (see Map 6).
- 4.6.3 Fitzroy, with low enrolment and little expected growth, will continue to absorb communities to the south and north of Rockhampton.
- 4.6.4 As Gladstone sheds sections of Calliope Shire and Burnett moves south to accommodate growth in the Elliott Heads-Moore Park region, Callide can then absorb this excess enrolment and move south to accommodate shifts in the seats of Barambah and Crows Nest. These changes will ensure that Callide continues to maintain a level of enrolment compatible with expected growth in quota tolerance levels.
- 4.6.5 The abolition of Hinchinbrook and the subsequent associated movement of Charters Towers, Mirani, Keppel and Fitzroy, guarantees that Callide be retained, otherwise the Commission may have to consider its abolition as the current enrolment of Callide is massively low (18, 733 23% below quota) with no expected growth.

4.7 Wide Bay-Burnett Region (Hervey Bay, Maryborough, Gympie, Burnett, Barambah, Bundaberg)

- 4.7.1 The seat of Bundaberg is bordered on all sides by the seat of Burnett. The low enrolment of Bundaberg and the high enrolment of Burnett allow a simple swap of voters. The seat of Bundaberg can be extended south and west to areas such as Thomsen Heights, Avoca and Thabean (see Map 7).
- 4.7.2 Burnett will also need to shed enrolment to Callide which is under quota and also under further pressure from western seats like Gregory. This can be compensated for by including the remainder of the Isis shire and the town of Woodgate, currently in the seat of Hervey Bay, into Burnett. The Isis and Burrum Rivers then become natural boundaries between Burnett, Maryborough and Hervey Bay (see Map 8).
- 4.7.3 A similar swap between the high growth seat of Hervey Bay and the low enrolment seat of Maryborough is also required. Maryborough should move up to the Isis River, down along the Burrum River, taking in the towns of Howard and Torbanlea, then extend across to the Great Sandy Strait between Urangan and River Heads. This will ensure Hervey Bay, which will continue to grow, remains within the predicted tolerance levels as determined by the Commission.
- 4.7.4 The ALP also recommends the boundary between Maryborough and Gympie be realigned to accommodate current community of interest considerations. The communities south of the Gunalda Range are more closely linked to the city of Gympie than Maryborough, making use of commercial and health services to the south, not north. Similarly the Tin Can Bay area, currently in Gympie, is more closely linked to the coastal parts of Maryborough via the Cooloola Coast Highway (see Map 10).

November 1998 QRC/S 31

4.8 Sunshine Coast Region (Noosa, Maroochydore, Mooloolah, Nicklin, Caloundra)

- 4.8.1 This region is characterised by very high growth in enrolment. These seats are following the trend experienced in the Gold Coast region for some time now. As the urban corridor along the coastal strip expands, the electorates shrink to fit the growing urban population.
- 4.8.2 The seats of Maroochydore and Nicklin, combined with excess hinterland vote from Mooloolah and Caloundra, form three seats. They consist of one based on the coast from Perigian Beach down to Maroochydore ('Coolum'), one based around Nambour ('Nambour), and a third seat covering the hinterland of the Sunshine Coast ('Nicklin') (see Map 9).
- 4.8.3 Nambour and its satellite towns is a logical seat in its own right as Nambour is the major regional centre in the Sunshine Coast region.
- 4.8.4 All these seats will need to be set at the lower end of the quota tolerance to ensure they remain within tolerance for as long as possible.

4.9 Pine Rivers Region (Caboolture, Kallangur, Kurwongbah, Murrumba, Redcliffe)

- 4.9.1 This region is characterised by extreme high growth along both sides of a major north-south transport corridor (road and rail). Like the Sunshine Coast region, the seats of Kurwongbah, Kallangur, Caboolture (and Ferny Grove) consist of growing urban centres to the east and large rural and semi-rural to the west. This large urban growth (now and into the future) requires seats like Caboolture, Kurwongbah and Kallangur to shed the bulk of their rural and semi-rural areas (along with Ferny Grove) into a new seat 'Dayboro'.
- 4.9.2 A new seat ('Pine Rivers') will also be necessary to accommodate this extreme growth and ensure this series of seats maintain enrolment levels within tolerance for as long as possible (see Map 10)
- 4.9.3 The seat of Redcliffe must draw enrolment from the seat of Murrumba which can then take enrolment from Kallangur and maintain good growth through urban developments like Mango Hill.

4.10 Brisbane (north of the Brisbane River)

.

- 4.10.1 As indicated previously, the inner north of Brisbane is currently starved of enrolment and great pressure exists to abolish a seat and distribute its enrolment to neighbouring seats. The north of Brisbane is interesting in that it is bounded by Moreton bay in the east, the Brisbane River to the south and mountains to the west.
- 4.10.2 The seats of Clayfield to Sandgate to the east. Brisbane Central to the south and Ashgrove and Everton to the west, all place pressure on the seat of Aspley which forms the apex of this grouping of seats and lies immediately below the Pine Rivers region. The effect of high growth to the north of the city is to effectively transfer a seat from the northside up to the Pine Rivers region.
- 4.10.3 The ALP urges the Redistribution Commission to ensure minimal disruption along the boundaries of those seats which will remain.

November 1998 QRC/S 31

4.11 Darling Downs Region (Warwick, Cunningham, Toowoomba North, Toowoomba South, Western Downs)

- 4.11.1 The city of Toowoomba has now grown to the extent that its population is serviced by three seats (Cunningham, Toowoomba North and Toowoomba South). Both Toowoomba North and Toowoomba South are highly urbanised, low enrolment seats with population growth occurring in the seat of Cunningham to the south and the seat of Crows Nest to the north.
- 4.11.2 The ALP recommends Toowoomba North expand to include Blue Mountain Heights and Highfields, while Toowoomba South expand to the south of the city. drawing from the seat of Cunningham (see Map 11).
- 4.11.3 Warwick, bounded by the Great Dividing Range and the NSW border, should expand west into Cunningham by following the Cunningham Highway and taking in the towns of Yelarbon and Goondiwindi by following the boundary of the shire of Waggamba (see Map 12)
- 4.11.4 Cunningham, in turn, should move into Crows Nest, taking in Oakey and using the Warrego Highway as a boundary. Combined with the pressure from the west through Warrego and Western Downs, Crows Nest is then pushed back across the range which can then form a natural boundary between the Downs seats and West Moreton seats (see Map 12).

4.12 West Moreton Region (Beaudesert, Lockyer, Crows Nest)

- 4.12.1 Changes to this group of seats are the result of two factors: low enrolments in the west and high growth in the southern reaches of Brisbane and Logan areas.
- 4.12.2 A high growth in the Logan area will require a new seat based on the Greenbank area and will draw enrolment from the seat of Beaudesert. Also low enrolment seats of Warrego, Gregory and those based around Toowoomba, will absorb much of the enrolment of the seat of Crows Nest.
- 4.12.3 The result forces the amalgamation of the seat of Lockyer and the remainders of Crows Nest, Beaudesert and Ipswich West seats into a new seat ('Fassifern') and a new 'Lockyer' seat based on the Warrego Highway corridor between western Ipswich and the foot of the Toowoomba Range (see Map 12).

4.13 Ipswich Region (Ipswich West, Ipswich, Bundamba, Inala)

- 4.13.1 The ALP recommends the abolition of the seat of Ipswich West. This will provide sufficient enrolment to the west to accommodate the deficiency in votes through the greater south west of Queensland (see West Moreton Region).
- 4.13.2 This move has the added benefit of allowing a seat to be centred on the city of Ipswich. Consequently, the seats along the Ipswich-Brisbane corridor will shift to the west, providing relief to the pressure currently being placed on the inner southside seats of Brisbane (see below) (see Map 13).
- 4.13.3 The Commission will need to consider the appropriate renaming of seats along this corridor.

4.14 Brisbane (south of the Brisbane River)

QRC/5 31

4.14.1 Unlike for the northside of Brisbane, this adjustment of the Ipswich-based seats will mean that no seat will need to be abolished on the inner southside of Brisbane where similar pressure exists because of lower enrolments. Growth on the southern reaches of the Brisbane City Council area is sufficiently strong to ensure that enrolment can be transferred through a strategic shift of boundaries, rather than removing a seat and radically altering neighbouring electorates (see Map 14).

4.15 Redland Shire Region (Capalaba, Redlands, Cleveland)

- 4.15.1 Growth in the Redland Shire now provides for three seats to be located wholly within the boundaries of the Redland Shire, which has developed a strong identity separate from Brisbane itself. The community of interest surrounding the bay suburbs and the Redlands shire and linked by key transport corridors like Redland Bay Road, support a strong case for three seats based wholly within Redlands shire.
- 4.15.2 Currently the southern end of the seat of Redlands is located in the shire of Logan. however the majority of electors in Redlands is based in the north in the suburbs and islands of Moreton Bay and have a stronger community of interest with the urban centres of Redland shire than with Logan.
- 4.15.3 The high levels of enrolment and expected growth in the Seat of Redlands further supports the need for the shedding of the Logan shire area.

4.16 Logan Region (Waterford, Logan, Springwood, Woodridge)

- 4.16.1 The Logan region is characterised by both high and low enrolment seats. Both Springwood and Woodridge need to absorb enrolments, while the neighbouring seats of Sunnybank, Logan and Waterford contain excess enrolment.
- 4.16.2 The new seat of Beenleigh (see below) allows the creation of a seat bounded by the Logan River and the Logan-Redlands local government boundaries. This seat, based on the Logan City Council divisions six and ten, brings together the suburbs based around the Logan Hyperdome precinct (see Map 15).
- 4.16.3 The seat of Springwood is bounded by the Pacific Motorway and the Redlands Shire. The ALP urges that Springwood be expanded across the Motorway to Logan and Kingston Roads and down to Paradise Road. The number of crosslinks between the Rochedale-Springwood and Underwood areas mean that this major road is not a barrier. Many Rochedale families send their children to the Eight Mile Plains School on Logan Road and many Slacks Creek residents work in the Moss Street business precinct. Moving the electorate south along the Motorway would serve not benefit but to split the new south Logan seat in two and isolate large number of electors.
- 4.16.4 The remainder of the seat of Woodridge and the Marsden end of the seat of Logan can then form a new seat based on Woodridge, Kingston and Marsden and covering the Logan Central shopping and government services district.
- 4.16.5 This leaves adequate enrolment for a seat based on Browns Plains, Regent Park and developments along the Mount Lindesay Highway south to the Logan River.

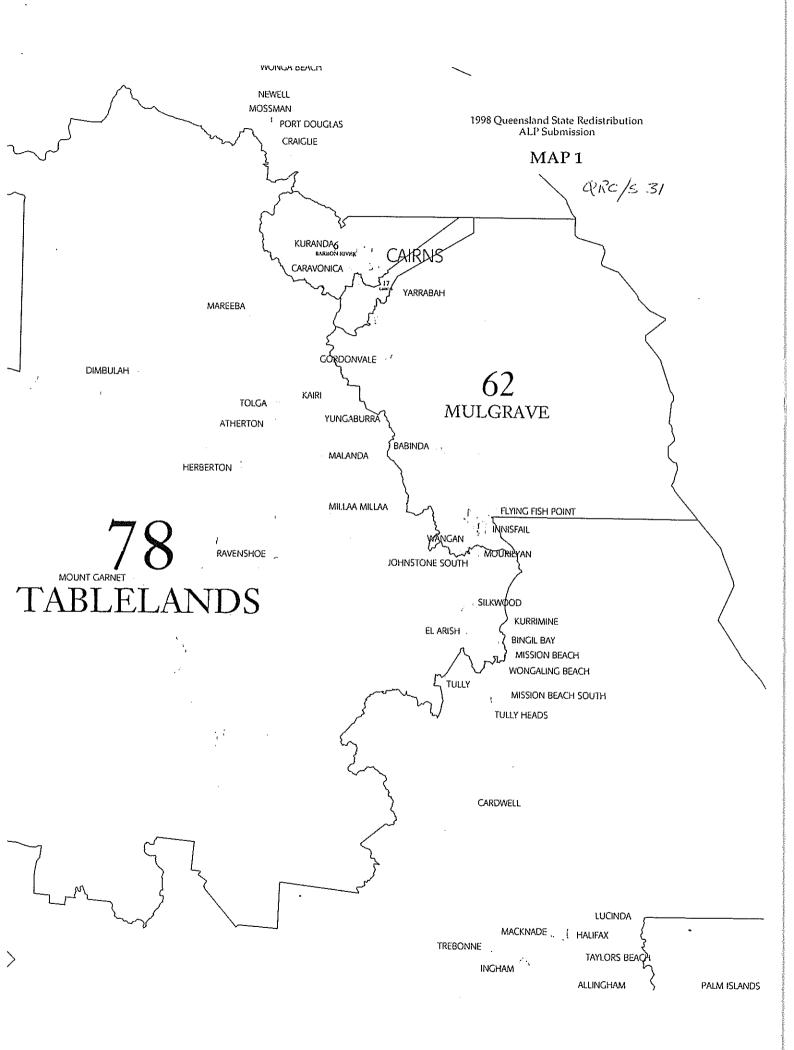
November 1998 RC/S 31

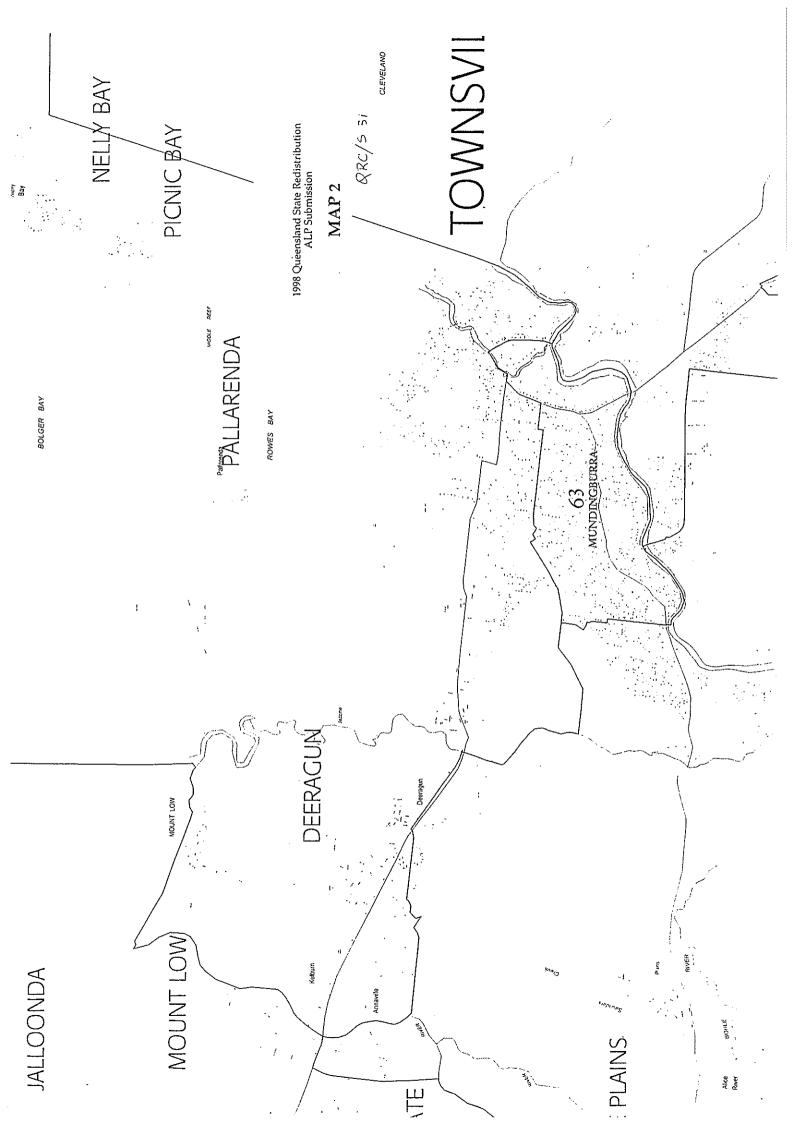
These communities south of the Logan City boundary hold a greater community of interest to the north than to Beaudesert to the south.

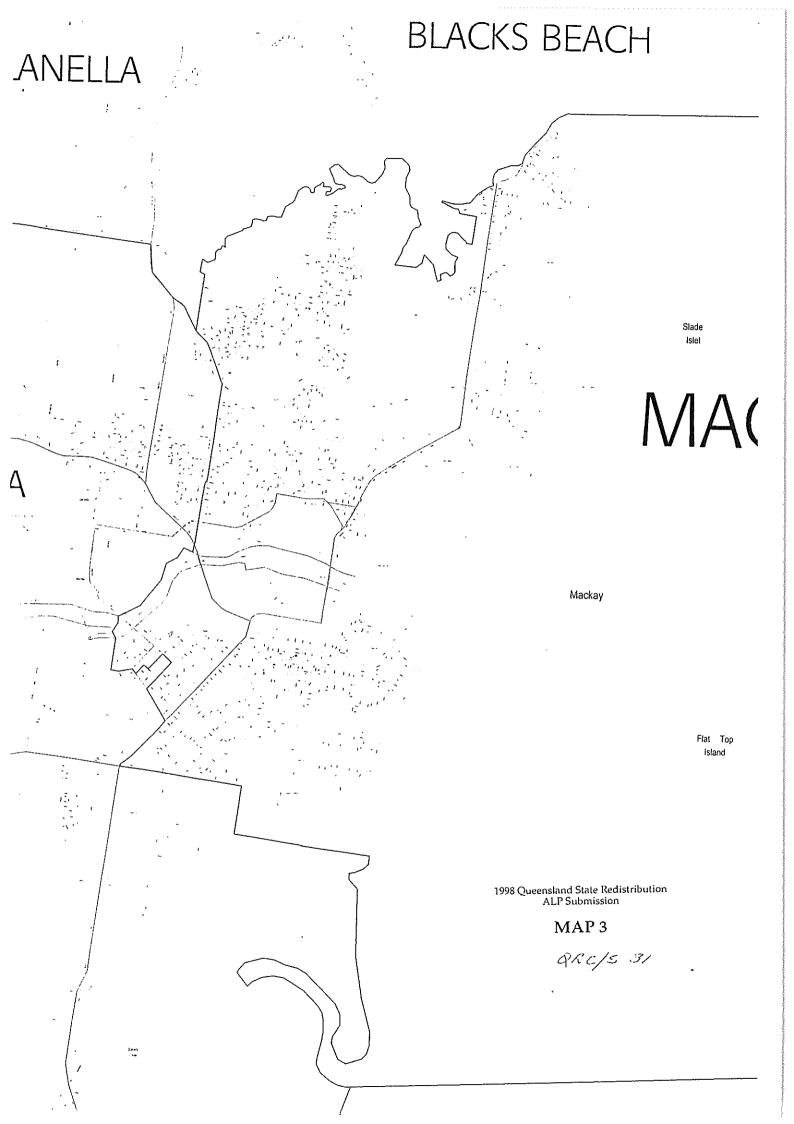
- 4.16.6 New district names will need to be considered for these Logan seats as the substantial redrafting of boundaries makes their current designations less likely.
- 4.17 Gold Coast/Albert Region (Currumbin, Burleigh, Nerang, Merrimac, Southport, Surfers Paradise, Broadwater, Albert)
 - 4.17.1 The strip of coastal seats show moderate to low enrolment growth and are bordered by Nerang and Albert, both high enrolment seats that will continue to grow. These coastal seats have capacity to absorb a portion of excess enrolment, particularly from Nerang. However, these high levels of enrolment and expected continued high growth levels, combined with pressure from the Logan area to also shed excess enrolment, strongly suggests that a new seat be created in the Brisbane-Gold Coast corridor.
 - 4.17.2 The ALP, in line with its belief that regional centres should be recognised, urges the Commission to create a new seat based on Beenleigh and bordered by the Logan River to the north and the Albert River to the south. This seat should be named 'Beenleigh' (see Map 15)
 - 4.17.3 While the Gold Coast region as a whole sustains a community of interest, it is important to consider how the hinterland regions link in to local communities on the coast. The current boundary between Currumbin and Burleigh is a clear case of how a restructured boundary will better provide for communities of interest and modes of transport between hinterland electors and those on the coast.
 - 4.17.4 The seat of Currumbin contains the two river valleys of Currumbin and Tallebudgera which extend in parallel and end at the foot of the McPherson Range. There is a major road running the length of each valley. Tallebudgera and Tallebudgera Valley (currently in the seat of Currumbin) have a stronger community of interest with West Burleigh.
 - 4.17.5 Extending the seat of Burleigh down the Tallebudgera Valley and moving the remainder of Palm Beach into the seat of Currumbin will produce two seats with good enrolment and associated growth and a similar mix of coastal and hinterland votes (see Map 16)

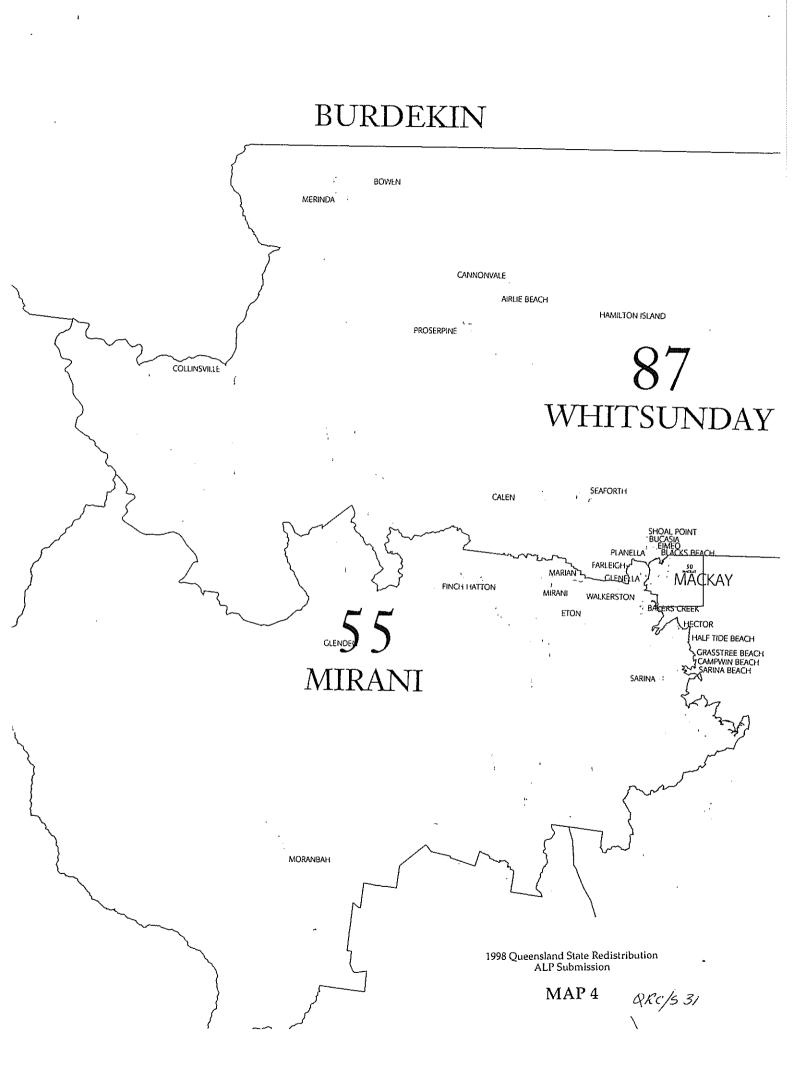
5.0 Conclusion

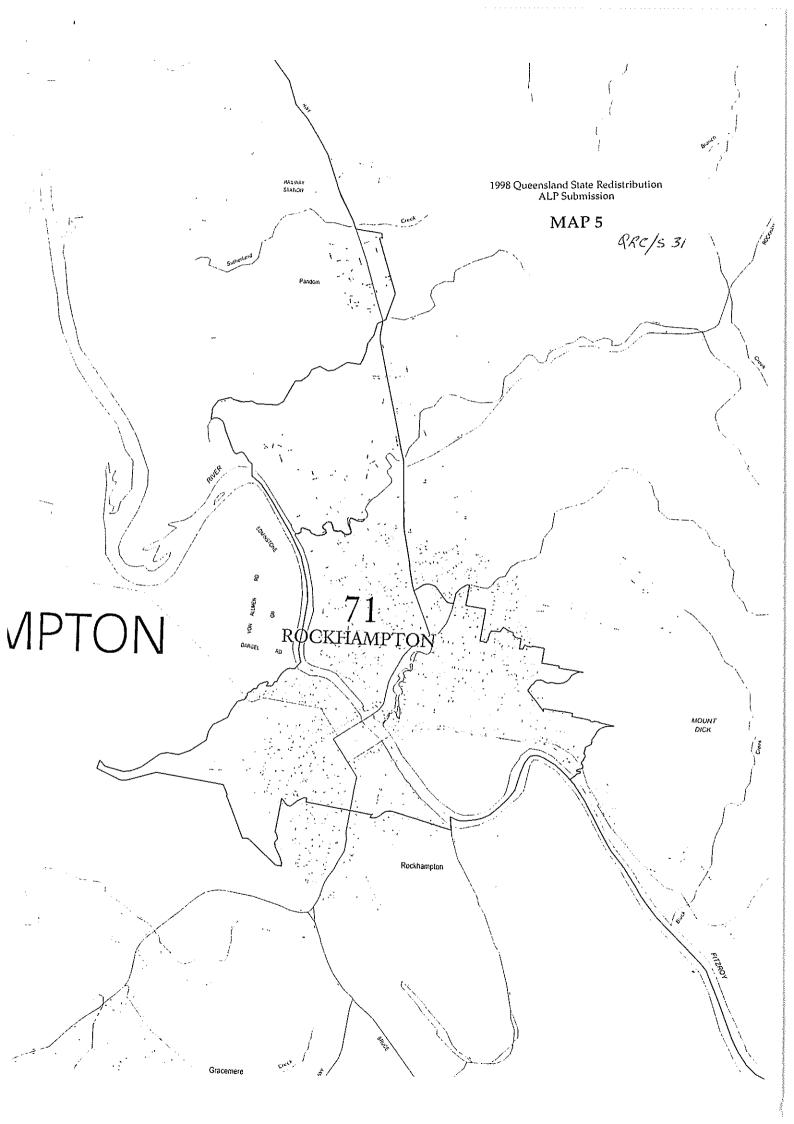
5.1 The ALP Submission offers a comprehensive proposal for the entire state of Queensland. This proposal recognises the obvious demographic tensions that exist, but has attempted to maintain the integrity of existing boundaries wherever possible and has attempted to make use of natural features as appropriate where they form natural divisions between communities and electorates.

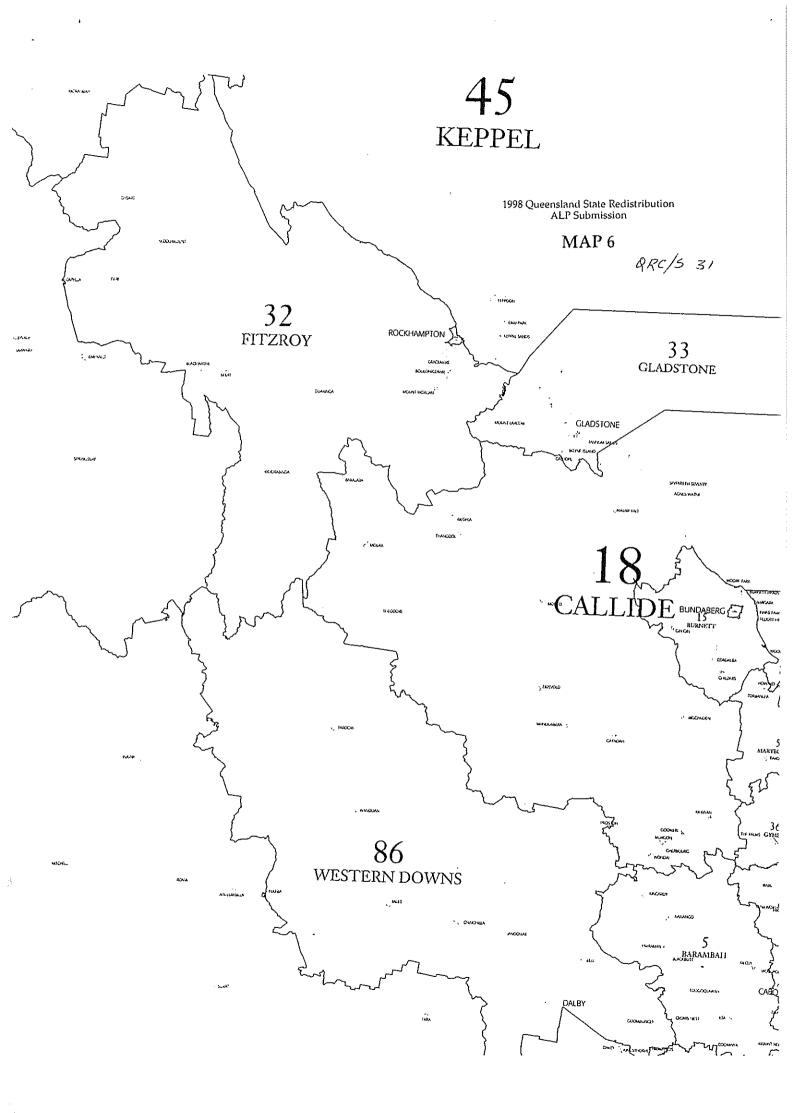


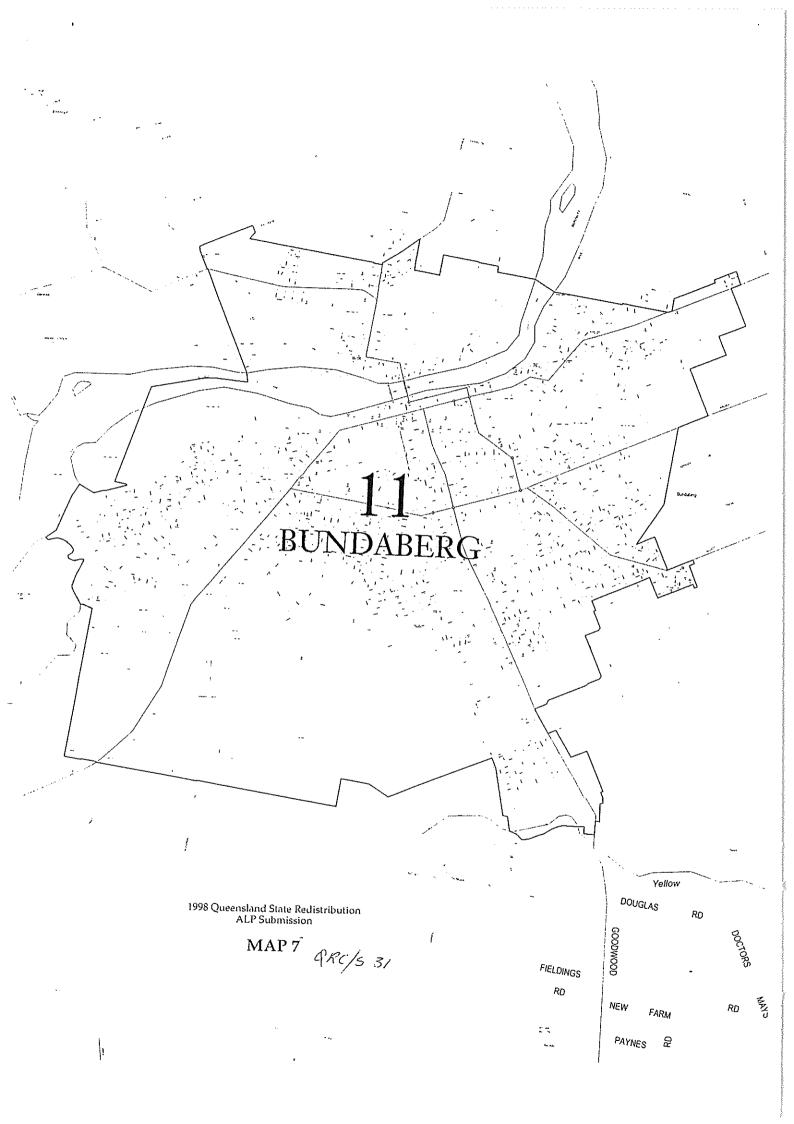


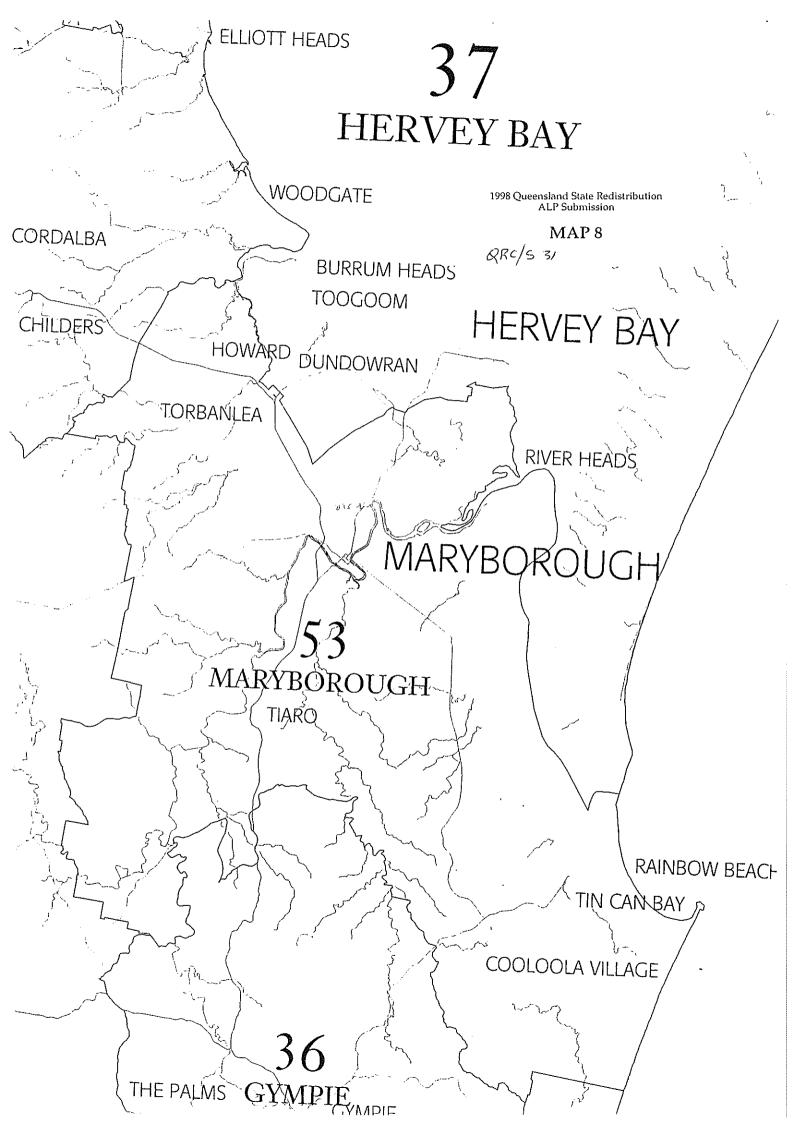


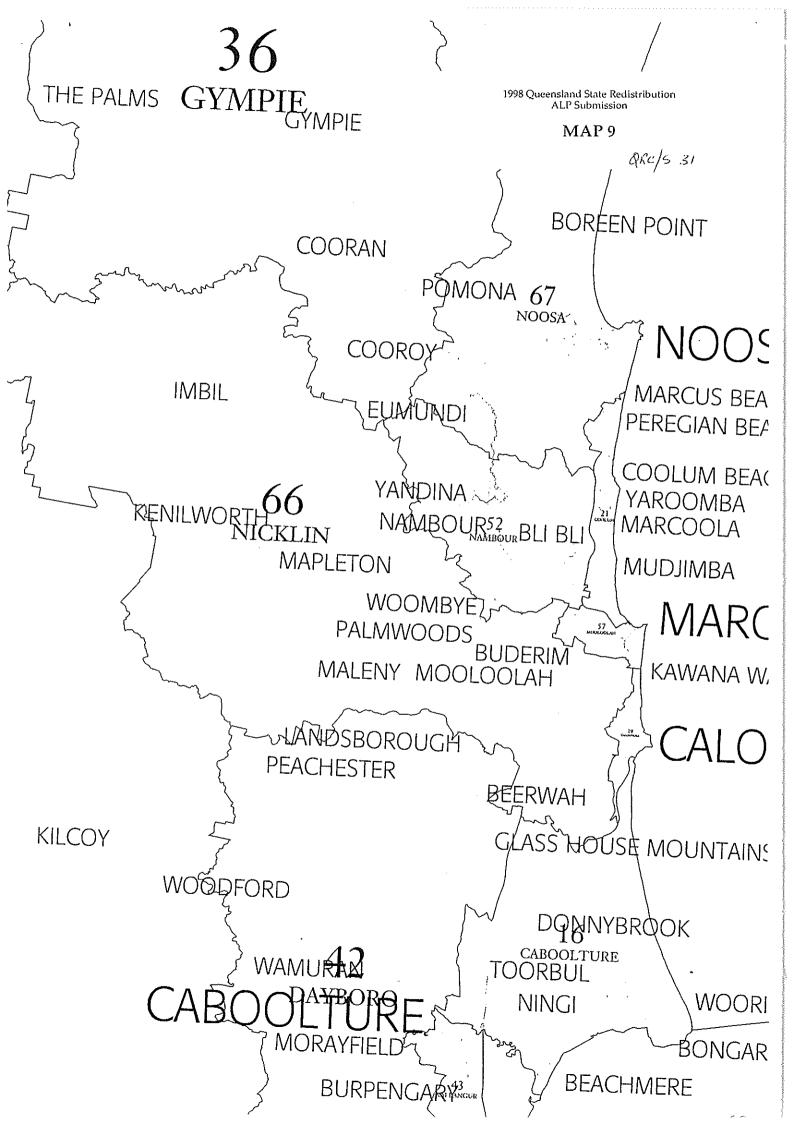


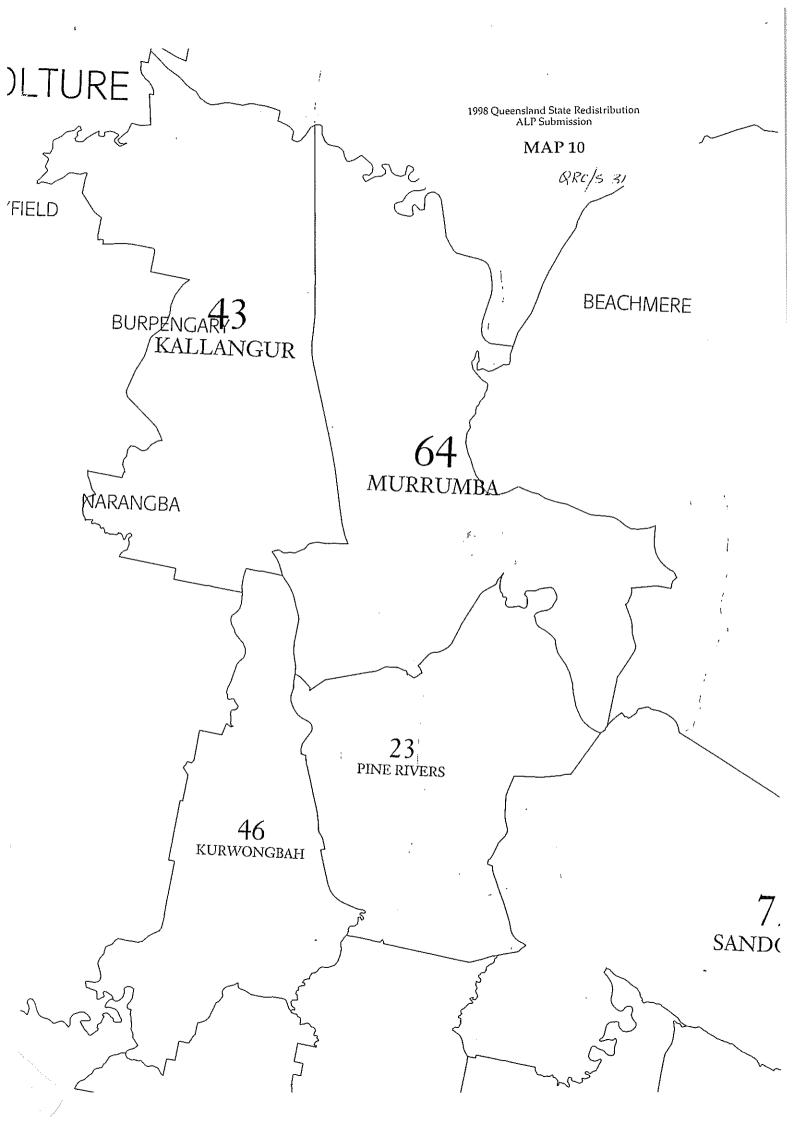


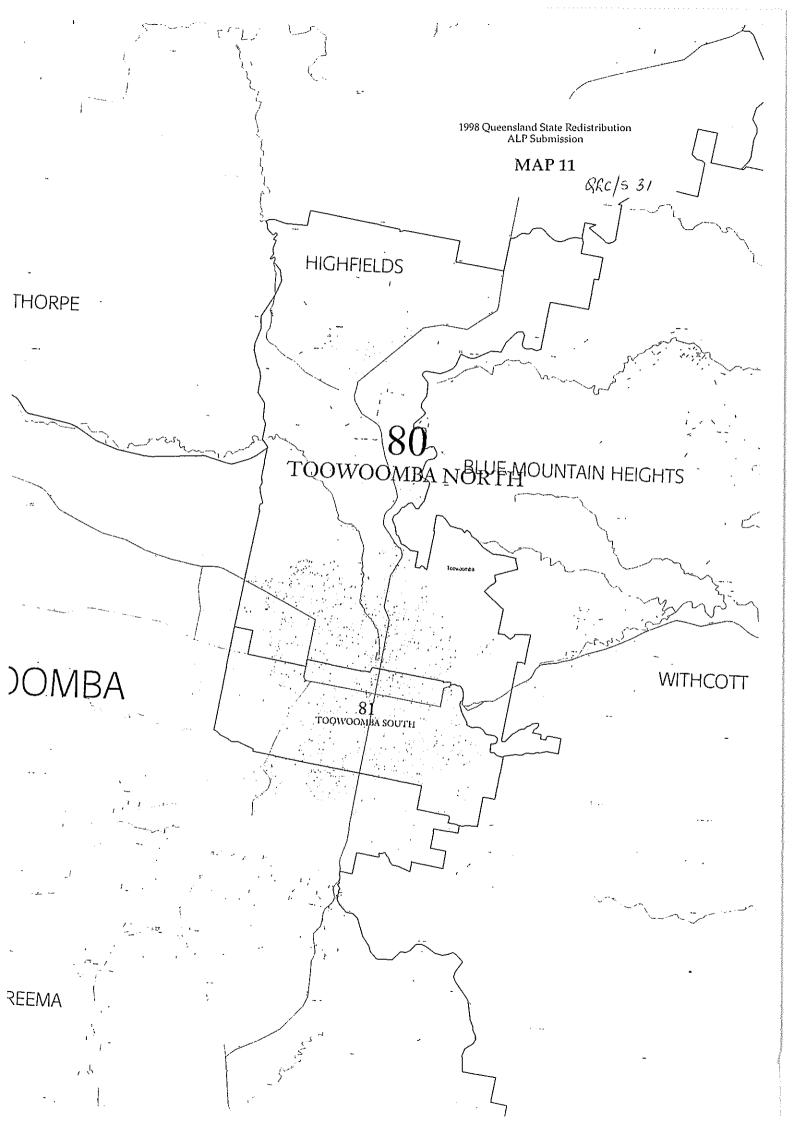


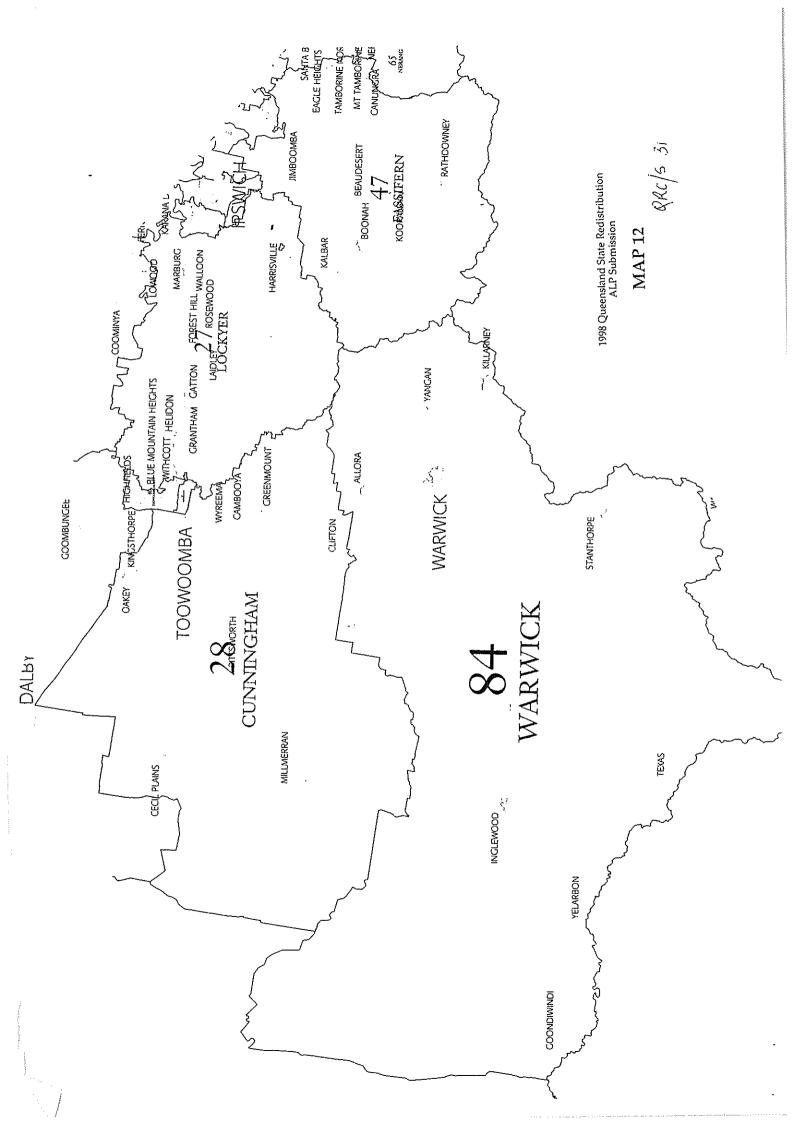


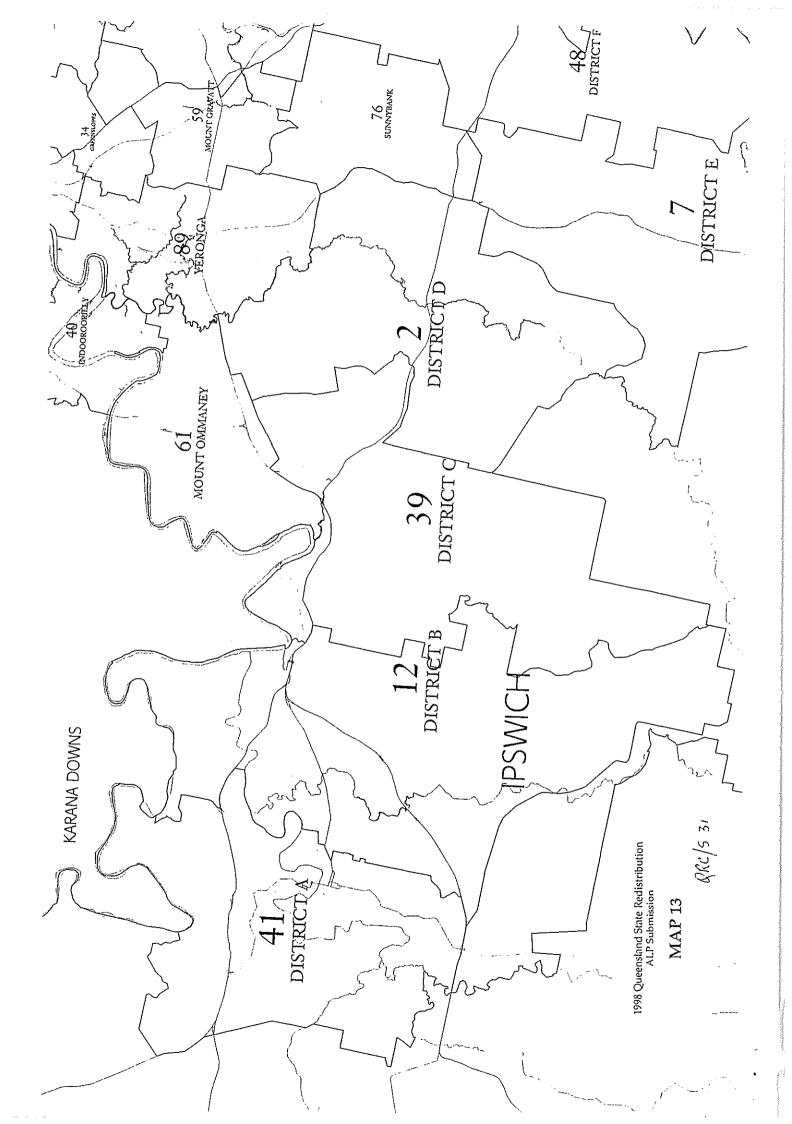


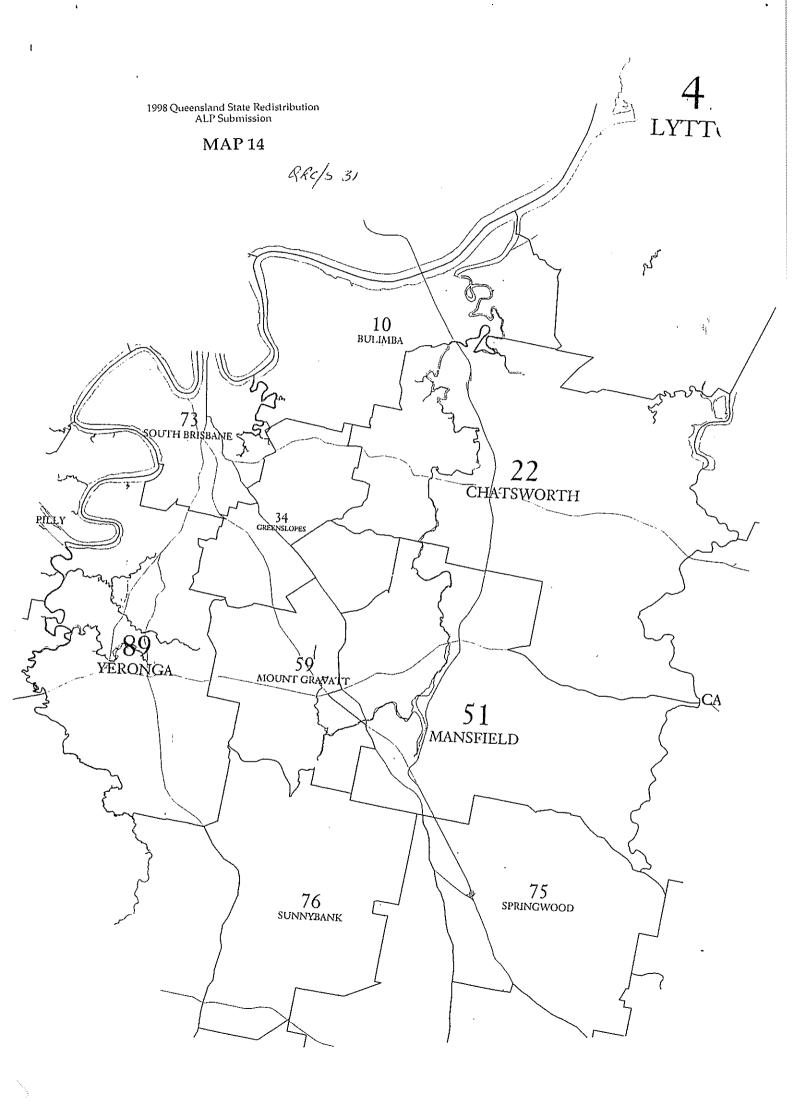


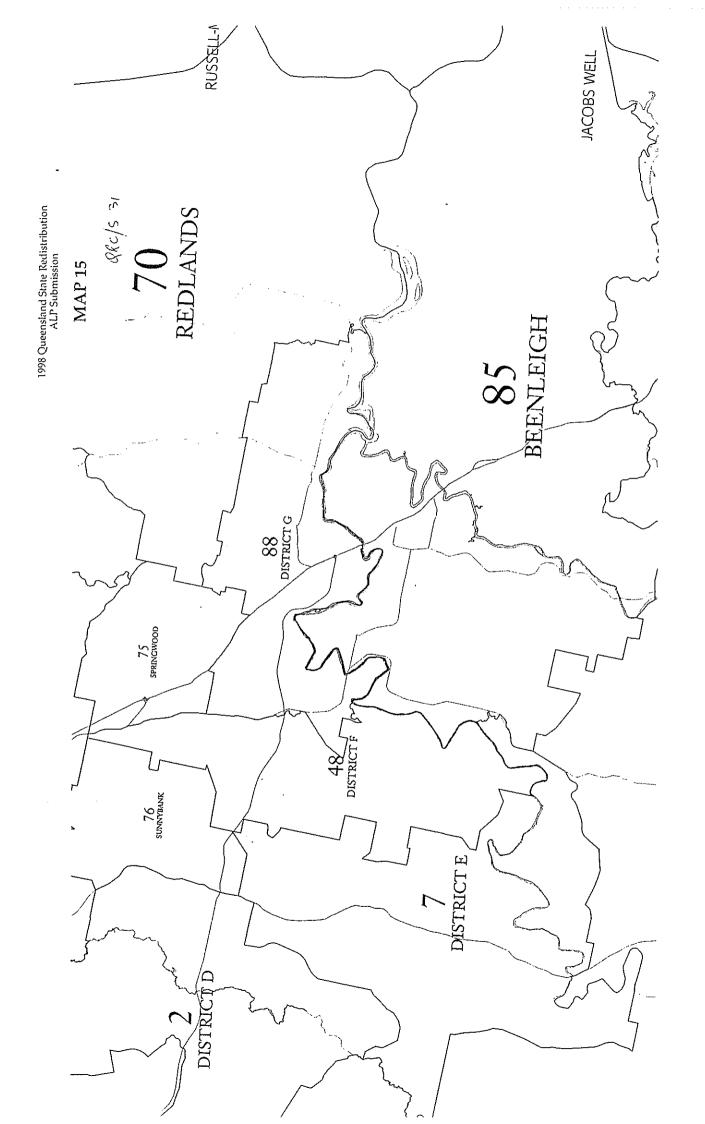


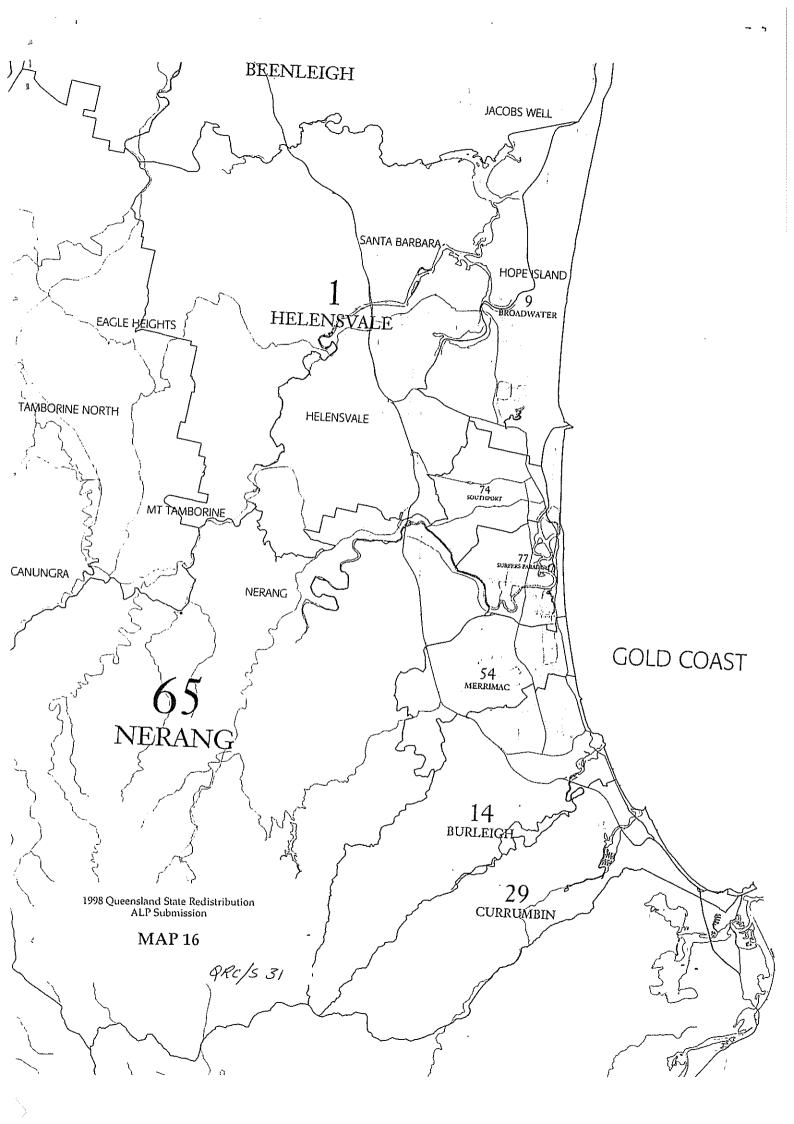

















Postal Address: PO Box 5940, WEST END Q 4101 Australia Telephone: (07) 3844 0666 Fax: (07) 3844 0388 email: npa@npa.org.au

RRC/S 32

TUESDAY, NOVEMBER 17, 1998

THE SECRETARY QUEENSLAND REDISTRIBUTION COMMISSION LOCKED BAG 3300 BRISBANE QLD 9001

Dear Sir,

This letter and enclosed indicative lists of census collection districts comprise the suggestions of the National Party of Australia - Queensland relating to the present redistribution. They are offered in response to your invitation under Section 42[1] of the Electoral Act of 1992.

The comments below provide a broad framework of our suggestions and outline the principles underlying them.

In making our suggestions we have been conscious of the requirements of the redistribution set out in Section 46 of the Act and the need to incur the least possible disruption to electors.

Our suggestions fall within the acceptable statutory requirements for current enrolments but there are a few proposals which deviate marginally from the projected quota. That is consistent with the requirements of the Act, particularly Section 46[1][e].

Our suggestions maintain the 5 large area electorates and support **minimal change** where possible. As a consequence of contracting enrolments in regional Queensland and inner Brisbane, the rapid growth in outer Brisbane and the North and South Coast areas there is an inevitable movement of electorates from the low growth areas to the high growth areas.

We believe it is essential to accommodate the large area seats for a fair redistribution particularly as enrolments in these electorates continue to fall in response to difficult and changing economic and social circumstances. We continue to support the rationale for these seats as identified by the former Electoral and Administrative Review Commission.

Large Area Electorates

RRC/S 32

In making our suggestions we have maintained existing service centres, transport corridors and communication and community links.

The areas that have been added to the large area electorates are compatible with the established electorates.

Mt Isa is an immediate challenge as it has an enrolment of negative 21.82%. To address this we worked several scenarios taking into consideration the flow on consequences to adjoining large area seats and the Far North Queensland Region to arrive at what we believe meets the requirements of the Act.

We recognise that Mt Isa has to become a very large area to meet the quota. We are of the view from our research that the growth projections for this region are reasonable. We believe by including the Shire of Carpentaria in Mt Isa to meet the quota the community, economic and social interests of electors are enhanced. The inclusion of the Port of Kuramba is in recognition of its importance to the North West Minerals Province and the live cattle export industry which is developing in the North West. Two neighbouring shires currently in Charters Towers were also included in Mt Isa to reach its quota.

This suggestion enables the five large area electorates to continue to exist with **minimal change** and to keep their identities established in the previous distribution.

Although **Cook** is currently within quota, the adjustments to Mt Isa required consequential changes which involved adding enrolments from Barron River. This maintains Cook as a large area Peninsula seat with a service centre based on Cairns City.

Our suggestion for **Charters Towers** keeps the original character of this electorate and gains numbers by the rearrangment of the far north Queensland electorates.

Our suggested changes to **Gregory** are minimal and are a consequence of its having to reach the quota. It retains the same service and economic centres.

Our suggestions for **Warrego**, with a deviation of negative 12.77% coupled with negative enrolments in adjoining electorates, have resulted in changes to the eastern end of the electorate. Importantly it retains its character and service centres and the proposed additions of Shires from the western end of Western Downs is in harmony with the existing economic and social character of the electorate.

RRC/S 32

Far North Queensland Electorates

(Barron River, Cairns, Mulgrave and Hinchinbrook, and Tablelands)

Based on the need to maintain the five large area electorates and the lack of growth in the Barron River, Cairns Tablelands and Hinchinbrook and marginal growth in Mulgrave some hard decisions had to be made. Our proposal endeavours to maintain community of interest as far as possible whilst recognising low growth in electorates already under quota.

To meet the statutory requirements there appear to be few proposals if any that do not involve significant change between the greater Cairns area and its hinterland. This is made more apparent by the changes necessary to maintain the integrity of Charters Towers, Mt Isa, Gregory and Cook as large area seats.

North Queensland Electorates

(Thuringowa, Townsville, Mundingburra, Burdekin, Whitsunday Mackay and Mirani)

This is an area of **minimal change**. In the greater Townsville area some change was necessary to balance the positive and negative growth between the three electorates.

Our proposals leave Burdekin and Whitsunday unchanged.

A small adjustment was required to one suburb to balance out the high and low growth between Mirani and Mackay.

Central Queensland

(Keppel, Rockhampton, Fitzroy and Gladstone)

Our approach to these electorates again is **minimal change** however, the significantly high growth in Keppel coupled with the static growth in the neighbouring Fitzroy and Rockhampton required some interchange between these three electorates.

Gladstone is unchanged.

Burnett/ Wide Bay Electorates

QRC/5 32

(Burnett, Bundaberg, Hervey Bay, and Maryborough)

This area has a combination of very high growth in new areas combined with static enrolments in established city areas. To accommodate this diversity Burnett sheds substantial numbers to Bundaberg as well as two Shires to Callide whilst Maryborough takes the surplus from Hervey Bay.

This proposal recognises that there must be some adjustment to fulfil the obligations of the Act, but **minimises change** as far as possible.

Sunshine Coast

(Gympie, Noosa, Maroochydore, Mooloolah, Caloundra, Caboolture, Nicklin)

The massive historical growth coupled with the projected growth in this area presents many challenges. Our submissiion endeavours to put forward a proposal which accommodates the rapid changes taking place in this area in a balanced and fair way for the communities involved.

Gympie is largely unchanged, except for minor adjustment.

The existing enrolments combined with high growth projections for the coastal strip electorates of Noosa, Maroochydore, Mooloolah, Caloundra and Caboolture demands that they shed hinterland.

The hinterland electorate of Nicklin also has high existing enrolments and high projected growth.

A new electorate (Coolum) is able to be formed in this area but there are still significant numbers available to contribute towards a second additional seat which has its genesis in the low growth metropolitan electorates north of the Brisbane River.

RRC/5 32

Brisbane North including Redcliffe and Pine Rivers

Low or nil growth is a common thread running through the long established inner suburbs north of the Brisbane River. This means that to obtain quota electorates have to gain additional enrolments from neigbouring territory. The low growth of the inner suburbs is offset by high growth in the outer suburbs.

The sum total of this is that there is loss of an electorate in inner Brisbane to the area north of Kallangur and the southern end of Nicklin. This electorate is nominated as D'Aguilar in our submission.

Brisbane South including the Logan area

A similar pattern emerges on the South side. However the low growth inner suburbs balance out the high growth outer suburbs without the loss of a south side Brisbane electorate.

Gold Coast

There is **minimal change** to the coastal electorates. However high growth, both existing and projected in the hinterland, results in changes to existing Albert, Nerang and Beaudesert with an additional electorate emerging in this area which we have called Lamington.

Ipswich Electorates (Bundamba, Ipswich, Ipswich West, Lockyer)

To minimise change our proposal has balanced these electorates between themselves. The exception being Lockyer which has shed Boonah Shire to Beaudesert.

Toowoomba Electorates, Warwick, Cunningham, Western Downs, Crows Nest, Barambah and Callide

QRC/5 32.

With the exception of Crows Nest and Cunningham the electorates in this group are under quota and have low projected growth. To meet the requirements of the Act there have been substantial rearrangements between these seats which result in mergers. Our proposal maintains the integrity of the Toowoomba electorates and provides for rural electorates based on strong communities of interest and transport and communication links.

Where possible we have endeavoured to minimise change.

Summary

Attached is a list of 89 electorates each described by an indicative list of CCDs.

These lists have been compiled to assist the Commission to understand the detail of our suggestions.

The National Party of Australia - Queensland thanks the Electoral Commission for its courtesy in providing access for political parties to its mapping systems. The data used to craft our submission has been sourced from the databases provided by the Commission when submissions were first called.

Yours Sincerely,

Ken Crooke

State Director

RRC/S 3Z

3252203	[SPUT]			
3160202				
3160203 3160204				
3160204				
3160207				
3160208				
3160211				
3160303				
3160304				
3160306				
3160307				
3160308				
3160310 3160311				
3160312				
3160501				
3160503				
3160504				
3160505				
3160507				
3160508				
3160509				
3160511 3160512				
3160602				
3160604				
3160606				
3160608				
3160610				
3160611				
3252401				
3252403				
3252404 3252405			•	
3252405				
3252803				
3252807				
3252808				
3252809				
3252810				
3252813 3252902				
3252902				
3252904				
3252905				
3252906				
3252907				
3252908				
3252909				
3252910				
3252911 3252912				
3252912				
7696213				

Redistribution	Submission
Redistribution	Cubintobioti

3242301 3242302 3242303 3242304 3242305 3242306 3242307 3242308 3252102 3252107 3252301 3261601 3261603 3261604 3261605 3261702 3261703 3261801 3261802 3261803 3261804 3261805 3261803 3261804 3261805 3261901 3261901 3261902 3261901 3261902 3261903 3261904 3261905 3261904 3262402 3262401 3262402 3262403 3262404 3262405 3262405 3262405 3262407 3262408 3262407 3262408	[SPLIT] [SPLIT]
3262507 3262508 3262509 3262701 3262702	(SPLIT)
3262704 3262707 3262708 3262811	(SPLIT)
3262908 3262910	(SPLIT) (SPLIT)

RRC/S 32

.

.

.

QRC/S 32

.

3191705	
3191706 3191707	
3191708 3191711	
3192003 3192004	
3192010 3192011	
3221007 3221008	
3221000 3221009 3221010	
3221011	
3221012 3221013	
3221201 3221202	
3221205 3221207	
3230201 3230309	
3230310 3230409	
3230503 3230504	
3230506 3230507	
3230508 3230511	
3230512 3230513	
3230601 3230602	
3230603 3230604	
3230605 3230606	
3230607 3230608	
3230609 3230610	
3230611 3230701	
3230705 3230706	
3230708 3230709	
3230801 3230901	
3230902 3230903	
3230904 3230905	
3230906 3230907	
3230908 3230909	
3230910 3230911	
3231001 3231002	
3231003 3231004	
3231005 3231005	
3231007 3231008	
3231009	

.

3231010

QRC/S 3Z

ASPLEY

.

3181301 3181302
3181303
3181304 3181305
3181401
3181402 3181403
3181404
3181405 3181407
3181501
3181502 3181503
3181504 3181505
3181506
3181507 3220101
3220102
3220103 3220104
3220105
3220106 3220107
3220201 3220202
3220203
3220204 3220205
3220206
3220207 3220208
3220209
3220210 3220211
3220309 3220310
3220311
3220312 3220313
3220501
3220502 3220503
3220504 3220601
3220602
3220603 3220604
3220701
3220707 3222001
3222002
3222003 3222005

.

.

.

.

.

RRC/S 32

•

3101401 3101409 3101410	
3101411 3101412 3101601	
3101602 3101603 3101604	
3101605 3101606 3101607 3101608	
3101609 3101610 3101611	
3101701 3101702 3101703	
3101704 3101705 3101706 3101707	
3101708 3101708 3101709 3101710	
3101711 3101801 3101802	
3101803 3101804 3101805 3101805 3101806	
3101807 3101808 3101809	
3101810 3101811 3101812 3101901	
3101902 3101903 3101904	
3101905 3101906 3101907 2101007	
3101908 3101909 3101910 3120101	
3120102 3120103 3120104	
3120105 3120106 3120107 3120108	
3120109 3130101 3130102 3130103	
3130104 3130105	
3130106 3130107 3130108 3130108 3130109	
3130110 3130111 3130201	
3130202 3130203 3130204 3130205	
3130205 3130206 3130207	

3130207

BARAMBAH

.

.

-

QRC/S 32

3011908 3011909 3011910 [SPLIT] 3011910 [SPLIT]	3011909 3011910 3011910 3011910 3011910 3011910 3011911 3011912	[SPLIT] [SPLIT]
	3011908 3011909 3011910 3011910 3011910	[SPLIT]
	3030102 3030103 3030104 3030105	(SPLIT) (SPLIT) [SPLIT]
3030102 [SPLIT] 3030103 [SPLIT] 3030104 [SPLIT] 3030105 [SPLIT]	3030106 3030201 3030203	(SPLIT)
3030102 [SPLIT] 3030103 [SPLIT] 3030104 [SPLIT] 3030105 3030106 3030201 [SPLIT]	3030204 3030205 3030207 3030210 3030301 3030302 3030303 3030304 3030305 3030306 3030306 3030306 3030306 3030307 3030308 3030310 3030311 3030312 3030314 3030401 3030402	(SPLIT] [SPLIT]

QRC/5 32

Queensland Nationals

BARRON RIVER

.

.

.

RRC/S 3Z

.

.

.

.

RRC/S 3Z

3130404 3130405 3130406 3151201 3151202 3151203 3151204 3151205 3151206 3151207 3151208 3151209 3151210 3151212 3151212 3151213 3151215 3151301 3151215 3151301 3151302 3151305 3151306 3151307 3151308 3151307 3151508 3151507 3151508 3151507 3151508 3151507 3151508 3151507 3151508 3151507 3151508 3151507 3151603 3151601 3151611 3151602 3151603 3151604 3151605 3151603 3151604 3151603 3151604 3151603 3151604 3151603 3151604 3151605 3151603 3151604 3151603 3151604 3151703 3151704 3151703 3151704 3151703 3151704 3151703 3151704 3151703 3151704 3151703 3151714 3160101 3160209 3160210 3160302 3160309 3252901	(SPLIT) (SPLIT)
--	--------------------

٠

•

QRC/5 32

3190108 3190111 3190609 3190901 3190902	
3191001 3191501 3191505 3191505 3191506 3191701	
3191702 3191703 3191703 3191704 3191709 3191710	
3191712 3191713 3191801 3191802 3191803	
3191804 3191805 3191806 3191807 3191808	
3191809 3191901 3191902 3191903 3191903 3191904	
3191905 3191906 3191907 3221001 3221002 3221003	
3221004 3221005 3221006 3221101 3221102	
3221103 3221104 3221105 3221106 3221106 3221107	
3221108 3221109 3221110 3221111 3221111 3221112 3221113	
3221203 3221204 3221206 3221301 3221302 3221303	
3221304 3221305 3221306 3221307	
3221308 3221309 3221310 3221311 3221312 3221312 3221313	
3221313 3221314 3221315 3221401 3221402 3221403	
3221 404 3221 405 3221 406	

۰

.

.

QRC/S 32

3221407
3221408
3221409
3221410
3221411
3221412
3221601
3221602
3221603
3221604
3221605
3221606
3221607
3221701
3221704
3221705
3221706
3221707
3221708
3221709
3221710
3221711
3221712

3221713

.

.

3160301 3160902 3160903 3160904 3160905 3160906 3160907 3160909 3160910 3160910 3160911 3160912 3160913 3161101 3161102 3161103 3161104 3161105 3161106 3161107 3161108 3161107 3161108 3161107 3161108 3161107 3161108 3161301 3161301 3161301 3161301 3161302 3161303 3161304 3161305 3161306 3161307 3161308 3161309 3161310
3161405 3161406 3161407 3161408 3161409 3161409 3161501 3161502 3161503 3161504 3161505 3161506 3161507 3161508 3161509 3161510 3161511 3161512 3161513 3161514 3161602 3161603 3161605 3161605 3161607 3161608 3161612 3161701 3161709 3161710 31612301

QRC/S 32

3200601 3200602 3211306 3211401 3211402 3211403 3211404 3211405 3211406 3211407 3211408 3211501 3211502 3211503 3211504 3211505 3211505 3211506 3211507 3211508 3211509 3211601 3211602 3211603 3211604 3211605 3211605 3211605 3211605 3211605 3211605 3211701 3211702 3211703 3211704 3211705 3211706 3211707 3211708 3211707 3211708 3211707 3211708 3211707 3211708 3211707 3211708 3211710 3211710 3211710 3211710 3211717 3211710 3211717 3211710 3211717 3211710 3211717 3211710 3211717 3211710 3211717 3211710 3211717 3211710 3211717 3211710	[SPLIT]
3211207 3211204 3211205 3211206 3211802 3211806 3211807 3211808 3211808 3211809 3211803	[SPLIT]
3211805 3211810 3211804 3211812 3212106 3212204	

QRC/S 32

.

,

.

QRC/5 32

3070901 3070902 3070903 3070904 3070905 3070906 3070907 3070908 3070909 3070910 3070910 3070911 3070911 3071201 3071201 3071202 3071203 3071205 3071205 3071207 3071209 3071210	(SPLIT) [SPLIT]
3071213 3071214 3071215	[SPLIT]
3071216 3071217 3071301 3071302	(SPLIT)
3071303 3071304 3071305 3071306 3071307 3071308 3071309 3071309 3071310 3071311 3071312 3071312 3071401 3071403 3071404 3071404 3071409 3071409 3071411 3071501 3071502 3071503 3071504 3071505 3071506 3071507	(SPLIT)
3071508 3071509 3071510 3071511 3071512 3071513 3071514 3071514 3071601 3071602 3071603 3071603 3071605 3071606 3071606 3071608 3071609 3071610 3071611	(SPLIT) (SPLIT) (SPLIT)

•

.

.

.

QRC/5 32

3130705 3130801 3130802 3130803 3130803 3130804	[SPLIT]
3130805 3130806 3130807 3130808 3130808 3130809	
3130810 3130811 3130901 3130902 3130903	
3130904 3130905 3130906 3130907	
3131008 3131009 3131201 3131203 3131203 3131204	[SPLIT]
3131205 3131206 3131207 3131208 3131209	
3131210 3131211 3131212 3131212 3131301 3131302	
3131303 3131304 3131305 3131305 3131306 3131307	
3131401 3131402 3131403 3131403 3131404	
3131405 3131406 3131407 3131408 3131408 3131409	
3131410 3131411 3131501 3131502 3131503	
3131504 3131505 3131514	

.

QRC/S 32

BURDEKIN

.

ţ

•

QRC/S 32

•

ý.

*

.

3170101 3170102 3170103 3170104 3170105 3170106 3170107 3170109 3170109 3170110 3170110 3170111 3170112 3170113 3170201 3170301 3170302 3170304 3170305 3170306 3170306 3170307 3170308 3170309 3170310 3170311 3170312 3170313	
3170314 3170401	[SPLIT]
3170403 3170404 3170408	(SPLIT)
3170410 3170411	
3170412 3170413 3170414 3170901 3170904 3170905 3170906 3170907 3170908 3170910 3170910 3170911 3170912 3170913 3170915 3171001 3171002 3171003 3171004 3171005 3171006 3171007 3171008 3171007 3171008 3171007 3171008 3171009 3171010 3171010 3171101 3171101 3171102 3171103 3171104 3171105 3171106 3171107 3171108 3171107 3171108 3171101 3171103 3171104 3171105 3171107 3171108 3171107 3171108 3171101 3171101 3171103 3171104 3171105 3171107 3171108 3171107 3171108 3171101 3171104 3171105 3171107 3171108 3171101 3171101 3171103 3171104 3171105 3171103 3171104 3171105 3171104 3171105 3171107 3171108 3171107 3171108 3171107 3171108 3171107 3171107 3171108 3171107 3171108 3171101 3171101 3171107 3171108 3171107 3171108 3171101 3171101 3171101 3171101 3171101 3171101 3171101 3171101 3171101 3171101 3171101 3171101 3171101 3171101 3171101 3171101 3171101 3171101 3171101 3171107 3171108 3171107 3171107 3171107 3171107 3171107 3171108 3171107 3171117 317	[SPLIT]

QRC/5 32

BURLEIGH

.

.

.

QKC/S 32 .

3171204 3171804

.

n, 14 Anno 14

[SPLIT]

-

.

.

3070701307070230707033070704307070530707083070709307070930707103070711307071230707133070714307071530708013070802307080330708043070805307080630708073070808307080930708093070801307080830708093070809307100130710023071003307100430710053071005307100630710073071008307100930710013071001307100230710033071004307100530710053071007307100830710093071101307110230711033071104307110530711053071106307110730712063071215307140330714	[SPUT] [SPUT] [SPUT] [SPUT] [SPUT]
3072507	

QRC/S 32

3072507

BURNETT

.

.

.

.

.

RRC/5 32

3072508 3072509

.

CABOOLTURE

.

RRC/S 32

3120401 3120402 3120405 3120406 3120407 3120408 3120409 3120411 3120412 3120412 3120501 3120502 3120504 3120505 3120506 3120507 3120508 3120507 3120508 3120509 3120510 3120511 3120512 3120513 3120514 3120601 3120602 3120603 3120604 3120605 3120606 3120607 3120608 3120607 3120608 3120601 3120610 3120611 3120612 3120613 3120614 3120804 3120804 3120804 3120804 3120805 3120806 3120807 3120806 3120807 3120808 3120804 3120805 3120806 3120807 3120808 3120809 3120809 3120809 3120809 3120809 3120809 3120809 3120809 3120801
3120804 3120805 3120806 3120807 3120808

١

-

3011002 3011005 3011007 3011008 3011009 3011010 3011101 3011102 3011103 3011103 3011104 3011105 3011105 3011106 3011107 3011108 3011109 3011110 3011110 3011110 3011110 3011111 3011202 3011203 3011204 3011205 3011206 3011205 3011206 3011205 3011206 3011207 3011208 3011207 3011208 3011210 3011211 3011212 3011211 3011215 3011216 3011217 3011218 3011217 3011218 3011301 3011302 3011303 3011304 3011305 3011306 3011307 3011308	
3011301 3011302 3011304 3011305 3011306 3011307 3011308 3011307 3011308 3011307 3011308 3011307 3011308 3011309 3011309 3011310 3011311 3011312 3011314 3011314 3011315 3011401 3011401 3011402 3011403 3011404 3011405 3011402 3011501 3011502 3011503 3011504 3011505 3011505 3011506 3011507 3011508 3011509 3011510 3011510 3011510 3011511	
3011512 3012003 3012004 3012006	

QKC/5 32

CAIRNS

.

•

.

.

QRC/5 32

.

3061701 3061702 3061703	
3061704 3061705 3061706 3061707	
3061708 3061801 3061802 3061803	
3061804 3061805 3061806 3061807	
3061808 3061809 3061810 3061811	
3061812 3061901 3061902 3061903	
3061904 3061905 3061906 3061907	
3061908 3061909 3061910 3061911	
3061912 3061913 3061914 3071801	
3071802 3071803 3071804 3071805	
3071806 3071807 3071808 3071809	
3071810 3071901 3071902 3071903	
3071904 3071905 3071906 3071907 2071907	
3071908 3071909 3072001 3072002 3072003	
3072004 3072005 3072006 3072007	
3072008 3072101 3072102 3072102	
3072104 3072201 3072202 3072202	
3072302 3072303 3072304 3072305	
3072306 3072401 3072402 3072403	

QRC/5 32

CALLIDE

.

.

.

QRC/S 32

3072404 3072405 3072406 3072407 3072408 3072409 3080401 3080510 3080511 3080512 3080501 3080901 3080902 3080904 3080905	[SPLIT]
3080906 3080907 3080908	
3080908 3080909 3080910 3080911	
3081001 3081002	
3081003 3081004 3081005	
3081006 3081007 3081008	
3081009 3081010 3081011	
3081012 3081013 3081014	
3081101 3081102 3081103	
3081104 3081105 3081105	
3081107 3081108	
3081109 3081110 3081111 3081112	
2001112	

RRC/S 32

311130131113033111304311130531113063111307311130831113093111310311131131113143111314311131431114023111403311140431114053111405311140631114073111408311140831114093111411311150131115013111502311150431115053111506311150731115083111510311151131115123111514311160131116013111602	[SPLIT]
3111603 3111604 3111605 3111606 3111607 3111608 3111609 3111609 3111610 3111610 3111612 3111612 3111613 3111612 3111613 3111614 3111615 3111615 3111615 3111704 3111801 3111805 3111808 3111809 3111810 3111811 3111812 3111813	[SPLIT]

RRC/5 32

3202006 3202007 3202501 3202502 3202503 3202504 3202505 3202506 3202507	(SPLIT)
3202508 3202509 3202510 3202511 3202513 3202514 3202601 3202602 3202603 3202604	(SPLIT)
3202605 3202606 3202607 3202609 3202610 3202610 3202612 3202612 3203102 3203102 3203201 3203202 3203203 3203204 3203205 3203206 3203207 3203208 3203209 3203210 3203211 320302 3203209 3203210 3203301 3203302 3203304 3203305 3203306 3203307 3203308 3203309	(SPLIT)

3203311

.

CHARTERS TOWERS

3012309 3012501 3012601 3030104 3030202 3030206 3030208	[SPLIT]			grc/s z	,2
3030209 3030704 3030705 3030706 3030707 3030708 3030709					
3030710 3030711 3030801 3030802 3030803 3030804 3030805 3030805 3030806					
3030807 3030808 3030809 3030810 3030901 3030902 3030903					
3030904 3030905 3030906 3030907 3030908 3030909 3031001 3031002					
3031003 3031004 3031005 3031006 3031007 3031007 3031101 3031102					
3031103 3031104 3031105 3031201 3031203 3031203 3031204 3031205 3031301					
3031302 3031303 3031303 3031304 3031305 3031306 3031307 3031308	(SPLIT)	,			
3031401 3031402 3031403 3031404 3031405 3031405 3031406 3031407					
3031408 3031409 3031410 3031411 ,3031411 ,3031412 3031413 3031414 3031501					
3031502 3031503					

Queensland Nationals

Redistribution Submission

1

÷

QRC/5 32

3031504
3031505
3031506
3031507
3031508
3031509
3031601
3031602
3031603
3031604
3031605
3031606
3031607
3031608
3031609
3031610
3031611
3031612
3040301
3040304
3040308
3040310
3040311
3040601
3050608
3050609

[SPLIT]

.

QRC/S 32

(SPLIT) [SPLIT] [SPLIT]

•

3190101 3190102 3190103 3190104 3190105 3190107 3190201 3220505 3220506 3220507	
3220508 3220509 3220510 3220511 3220605 3220606 3220607 3220608 3220609 3220702 3220901 3220902	
3220903 3220904 3220905 3220906 3220907 3220908 3220909 3220910 3220911 3221702 3221703 3221801	
3221802 3221803 3221803 3221804 3221805 3221806 3221807 3221808 3221809 3221810 3221811 3221812	
3221813 3221901 3221902 3221903 3221904 3221905 3221906 3221906 3221907 3221908 3222004 3222006	
3222007 3222008 3222009 3222010 3222104 3222105 3222106 3222107 3222108 3222109	
3222201 3222202 3222203 3222208 3222209 3222209 3222210	

QRC/S 32

3222308

RRC/	5	32
KRC/	5	32

3190106 3190109
3190110 3190202 3190203 3190203 3190204
3190205 3190206 3190207
3190208 3190209 3190210 3190301
3190302 3190303 3190304
3190305 3190306 3190307 3190308
3190309 3190310 3190311 3190312
3190401 3190402 3190403
3190404 3190405 3190406 3190407
3190501 3190502 3190503
3190504 3190701 3190702 3190703
3190704 3190705 3190706 3190707
3190708 3190709 3190710
3190801 3190802 3190803 3190804
3190805 3190806 3190807 3190808
3190809 3190810 3190811
3190903 3190904 3190905 3190906
3190907 3190908 3191002 3191003
3191004 3191005 3191006
3191007 3191008 3191201 3191202
3191203 3191204 3191205 3191205 3191206
3191207

Queensland Nationals

RRC/5 32

3191208
3191209
3191301
3191302
3191303
3191303
3191304
3191306
3191307
3191308
3191309
3191401
3191402
3191403
3191404
3191405
3191406
3191407
3191408
3191409
3191410
3191502
3191503
3191504
3191507
3222204
3222205
3222206
3222207
3222211

CLEVELAND

.

.

QRC/S 32

3202512	SPLIT]
---------	--------

.

.

3010104 3010105	
3010106	
3010107 3010108	
3010109	
3010110 3010111	
3010201	
3010202 3010203	
3010204	
3010205 3010206	
3010207 3010208	
3010208	
3010210 3010211	
3010301	
3010302 3010303	
3010401	
3010402 3010403	
3010404	
3010501 3010502	
3010601	
3010602 3010603	
3010604	
3010605 3010606	
3010607	
3010701 3010702	
3010703 3010704	
3010705	
3010706 3010707	
3010708	
3010709 3010710	
3010801	
3010802 3010803	
3010804	
3010805 3010806	
3010807 3010808	
3010809	
3010810 3010901	
3010902	
3010903 3010904	
3010905	
3010906 3010907	
3010908	
3010909 3010910	
3010911 3010912	
3010913	
3010914 3011601	
0011001	

Rhc/S 32

.

RRC/5 32

-

С	O	O	ł	U	М	
S	\sim	\sim	-	c	141	

GRC/S 32

3110401 3110401 3110402 3110402 3110404	(SPLIT) (SPLIT)
3110405 3110405 3110407 3110407 3110407 3110407 3110409 3110409 3110410 3110411 3110501 3110504 3110505 3110506 3110507 3110508 3110507 3110508 3110512 3110512 3110701 3110709 3110701 3110709 3110701 3110801 3110805 3110805 3110806 3110807 3110808 3110808 3110809 3110810 3110810	(SPLIT) (SPLIT)
3110812 3110813 3111901 3111902	(SPLIT)
3111903 3111907	[SPLIT]
3111908 3111910 3111911 3112401 3112404	[SPLIT]
3112407 3112408 3112409 3112409 3112409 3112409 3112410 3112503 3112505 3112505 3112507	(SPLIT) (SPLIT) (SPLIT) (SPLIT) (SPLIT)
3112511 3120201 3120202 3120203 3120204 3120205 3120206 3120208 3120208 3120209 3120210	

3120211

.

QRC/S 32

GRC/S 32

.

.

QRC/S 32

3081802 3081803 3081804 3081805 3081806 3081807 3081808 3081809 3081809 3081810 3081811 3081901 3081901 3081903 3081904 3081905 3081905 3081905 3081905 3081905 3140701 3140701 3140713 3140715 3140801	
3140801 3140802 3140806 3140807 3140808 3140812 3140904 3140913 3141701 3141703 3141704 3141705 3141706 3141706 3141707 3141708 3141706 3141707 3141708 3141707 3141708 3141707 3141708 3141707 3141708 3141707 3141708 3141703 3141801 3141805 3141805 3141807 3141907 314190	
3150107 3150108 3150109 3150110 3150201 3150202 3150203 3150204 3150205	

(SPLIT) (SPLIT)

CUNNINGHAM

•

•

.

QRC/5 32

CURRUMBIN

3160107 3160107 3160108 3170202	(SPLIT) (SPLIT)		
3170204 3170205 3170208 3170209 3171201 3171202 3171203 3171205 3171205 3171206 3171207 3171208 3171208 3171209 3171210 3171211 3171211 3171212	[SPLIT]		
3171214 3171401 3171402 3171403 3171404 3171404 3171405 3171406 3171407 3171408			
3171408 3171409 3171410 3171411 3171412 3171413 3171413 3171415 3171601			
3171602 3171603 3171604 3171605 3171606 3171606 3171607 3171608 3171609			
3171610 3171611 3171612 3171701 3171702 3171703 3171703 3171704 3171705			
3171706 3171707 3171708 3171708 3171709 3171710 3171711 3171712 3171713			
3171801 3171802 3171803 3171804 3171805 3171805 3171806 3171807 3171808 3171809	(SPLIT)		
3171810 3171811			

RKC/5 32

D'AGUILAR

.

.

•

•

GRC/S 32

3120703	
3120704 3120705 3120705 3120705 3120706	[SPLIT]
3120708 3120707 3120708 3120709	
3120710 3120710 3120710 3120710	(SPLIT) (SPLIT) (SPLIT)
3120801 3120812 3121801	[2: 2:]
3121802 3121803 3121804	
3121805 3121805 3121806	
3121807 3121808 3121809	
3121810 3121811 3121901	
3121902 3121903 3121911	
3121913 3122001 3122001 3122003	[SPLIT]
3122005 3122005 3122006 3122006	(SPLIT) (SPLIT)
3122006 3122007 3122007	(SPLIT) (SPLIT) (SPLIT)
3122009 3122101 3122102	[2, _,]
3122103 3122104 3122105	
3122106 3122107 3122108	
3122109 3122110 3122111	
3122112 3122113 3122114	
3122115 3122203 3122204 3122205	
3122205 3122206 3122207 3122208	
3122210	

EVERTON

.

.

-

.

QRC/S 32

3180901 3180902 3180903 3180904 3180905 3180906 3180907 3180908 3180909 3180910 3180910 3180912 3180913 3180914 3181209 3181209 3181209 3181209 3181210 3181210 3181212 3181208 3220701 3220704	
3220704 3220705 3220706 3220801 3220802 3220803	
3220810 3220811 3220812 3220813 3220814 3220815 3220816 3230302 3230303 3230401 3230402 3230403 3230404 3230405	
3230406 3230501 3230502 3230505	

.

.

.

QRC/5 32

3180106	
3180107 3180201	
3180202 3180203	
3180204 3180205	
3180206 3180207	
3180208 3180209	
3180210 3180304	
3180611 3181001	
3181002 3181003	
3181004 3181005 3181005	
3181008 3181007 3181008	
3181009 3181010	
3181011 3181012	
3181013 3181014	
3181015 3181016	
3181201 3181202	
3181203 3181204	
3181205 3181207	
3181210 3230202	
3230203 3230204	
3230205 3230206	
3230207 3230208	
3230301 3230304	
3230305 3230306 3230307	
3230307 3230308 3230311	
3230407 3230408	
3230410 3230411	
3230509 3230510	

.

RKC/S 32

3052105 3052108 3052302 3052303 3052304 3052305 3052306 3052306 3052306 3052306 3052300 3052300 3052310 3052310 3052310 3052310 3052310 3052310 3052300 3060900 3060900 3060900 3060900 3061201 3061205 3061205 3061400 3061400 3061400 3061400 3061400 3061502 3061500 3061505 3061506 3061507 3061506	[SPLIT] [SPLIT]
30613601 3061602 3061603 3061605 3061605 3061606 3061607 3061608 3061609 3080103 3080105 3080105 3080401 3080402 3080403 3080404 3080405 3080405 3080408 3080409 3080410	(SPLIT) (SPLIT)

3052105

.

FITZROY

QRC/5 32

.

.

.

.

Redistribution Submission

3070101 3070102 3070103 3070104 3070105 3070106 3070107	
3070108 3070109 3070110 3070111 3070112 3070113 3070201 3070202 3070203	
3070204 3070205 3070206 3070207 3070208 3070209 3070209 3070210 3070211 3070212	
3070213 3070214 3070301 3070302 3070303 3070304 3070305 3070306 3070307	
3070308 3070309 3070310 3070311 3070401 3070402 3070403 3070404	
3070405 3070406 3070407 3070408 3070409 3070410 3070411 3070412 3070501	
3070502 3070503 3070504 3070505 3070506 3070507 3070508 3070508 3070509	
3070510 3070511 3070512 3070513 3070514 3070601 3070602 3070603 3070603 3070604	
3070605 3070606 3070607 3070608 3070609 3070619 3070611 3070612	

QRC/S 32

.

GLADSTONE

.

QRC/S 32

•

.

3070613 3070614

*

•

3210902			
3210903	[SPLIT]		
3210904			
3210905			
3210906	[SPLIT]		
3210908			r
3210909			Orala 7-
			QRC/S 32
3210910			
3210911			. /
3210912			
3210913			
3210914			
3210915			
3211001			
3211002			
3211003			
3211004			
3211005			
3211005			
3211007			
3211008			
3211009			
3211010			
3211011			
3211012			
3211013			
3211014			
3211101			
3211102			
3211103			
3211104			
3211105	[SPLIT]		
3211106	[or un]		
3211107			
3211108			
3211109			
3211201			
3211202			
3211207	[SPLIT]		
3211208		·	
3211310			
3240505			
3240601			
3240602			
3240603			
3240604			
3240605			
3240606			
3240608			
3240608	(SPLIT)		
3240701			
3240702			
3240703			
3240704			
3240705			
3240706			
3240707			
3240708			
3240709			
3240710			
3240711			
3240712			
3240713			
3241301			
3241302			
3241303			
3241304			
3241305			
3241306			
3241310			
3241403			
3241404			
3241409			
3241410			
3241411			
3241505			
3211300			

Queensland Nationals

.

.

QRC / S 32

.

3241506 3241507 3241508

igRc/S 32

3021401	
3021402	
3021403	
3021404	
3021405	
3021406	
3021407	
3021408	
3021409	
3021501	
3021502	
3021503	
3021503	
3021505	
3021506	
3021507	
3021508	
3021509	
3021510	
3021601	
3021602	
3021603	
3021701	
3021702	
3021703	
3021704	
3021801	
3021802	
3021803	
3021804	
3021805	
3021806	
3021807	
3021808	
3021809	
3021901	
3021902	
3021903	
3031701	
3031702	
3031703	
3031704	
3031705	
3031706	
3031801	
3031802	
3031803	
3031804	
3031805	
3031806	
3080101	
3080102	
3080103	(SPLIT)
3080104	
3080201	
3080202	
3080203	
3080204	
3080205	
3080206	
3080207	
3080208	
3080209	
3080210	
3080211	
3080212	
3080213	
3080214	
3080301	
3080302	
3080303	
3080304	
3080305	
3080306	
3080307	

3021401

3080307 3080308

GREGORY

.

QRC/5 32

3080309 3080310 3080601 3080601 3080601 3080601 3080602 3080603 3080603 3080604	(SPLIT) (SPLIT) (SPLIT) (SPLIT)
3080605	
3080606 3080606	(SPLIT)
3080607	្រាបារ
3080608	
3080609	[SPLIT]
3080609	[SPLIT]
3090101	
3090102	
3090103	
3090104	
3090201	
3090202	
3090203	
3090204	
3090205	
3090501 3090502	
3090502	
3030503 3090601	
3090602	

3100901 3100902 3100903	
3100904 3100905 3100905 3100906	
3100907 3100908 3100909	
3100910 3101001 3101002 3101003	
3101004 3101005 3101006	
3101007 3101008 3101009 3101010	
3101011 3101101 3101101 3101102	
3101103 3101104 3101105 3101106	
3101107 3101108 3101109	
3101110 3101111 3101112 3101113	
3101114 3101201 3101202	
3101203 3101204 3101205 3101205 3101206	
3101207 3101208 3101209	
3101210 3101211 3101212 3101212 3101213	
3101214 3101301 3101302	
3101303 3101304 3101305 3101305	
3101307 3101308 3101309	
3101310 3101311 3101312 3101313	
3101402 3101403 3101404	
3101405 3101406 3101407 3101408	
3110102 3110106 3110107	
3110108 3110110 3110111 3110111	

QRC/5 32

•

(SPLIT) (SPLIT) (SPLIT)

RRC. /S 32

3110502	
3110503	[SPLIT]
3110503	[SPLIT]
3110503	(SPLIT)
3112201	
3112202	[SPLIT]
3112207	
3112208	
3112209	
3112211	

.

.

.

GYMPIE

.

.

QRC. /S 32

3100107 3100108
3100109 3100111
3100113 3100201 3100202
3100203 3100204
3100205 3100206 3100207
3100208 3100209 3100210
3100210 3100211 3100212
3100213 3100214
3100301 3100302 3100303
3100304 3100305
3100306 3100307 3100308
3100309 3100310
3100311 3100312 3100410
3102001 3102002
3102003 3102004 3102005
3102006 3102007
3102008 3102009 3102010
3102011 3102012 3102013
3102014 3102015
3102101 3102102 3102103
3102104 3102105
3102106 3102107 3102108
3102109 3102110
3102111 3102112 3102113

.

.

•

QRC/S	32
) /	

(SPLIT) (SPLIT)

.

.

QRC/5 32

QRC/S 32

3131002 3131003 3131004 3131005 3131005 3131006 3131007 326000 326200 3262000 32620	(SPLIT) [SPLIT]
3262304 3262501 3262502 3262503 3262506	
3262509	רדו וסצו

3131001

3262509 [SPLIT]

&kc/s	32
ancips	1L

3231601 3231603 3231604
3231606 3231607 3231608 3231609
3231610 3231611 3231612 3231613
3231701 3231702 3231703 3231703 3231704
3231705 3231706 3231707 3231708
3231709 3231710 3231801 3231802
3231803 3231804 3231805 3231805 3231806
3231807 3231808 3231809 3231901
3231902 3231903 3231904 3231905
3231906 3231907 3231908 3232001
3232002 3232003 3232004 3232005 3232005
3232007 3232008 3232101
3232102 3232103 3232104 3232306 3232307
3261301 3261302 3261303 3261303
3261 401 3261 402 3261 403 3261 403 3261 404
3261405 3261406 3261407 3261501
3261502 3261503 3261504 3261505
3261506

.

.

IPSWICH

3130702		
3130704		<u>^</u>
3130706	(SPLIT)	011
3130707		&Rc/5 32
		$(X \cap U) \to U$
3130708		~) /
3130709		, ,
3130712		
3131506		
3131507		
3131508		
3131509		
3131510		
3131511		
3131512	1	
3131513		
3131601		
3131602		
3131603		
3131604		
3131605		
3131606		
3131607		
3131608		
3131609		
3131610		
3131611		
3131701		
3131702		
3131703		
3131704		
3131705		
3131706		
3131707		
3131708		
3131709		
3131710		
3131711		
3131712		
3131801		
3131802		
3131803		
3131804		
3131805		
3131806		
3131807		
3131808		
3131809		
3131810		
3131811		
3131812		
3131813		
3131814		
3131901		
3131902		
3131903		
3131904		
3131905		
3131906		
3131907		
3131908		
3131909		
3132001		
3132002		
3132003		
3132004		
3132007		
3132008		

.

.

.

t

3130301 3130302 3130303 3130304 3130305 3130305 3130307 3130307 3130307 3130307 3130307 3130307 3130307 3130303 3130307 3130312 3130501 3130501 3130502 3130505 3130505 3130505 3130505 3130505 3130505 3130505 3130505 3130507 3130505 3132100 3132100 3132100 3132100 3132100 3132107 3132105 3132105 3132205	[SPLIT] [SPLIT] [SPLIT]
3132305	

3130301

QRC/S 32

.

,

ς.

&RC/S 32

3120901
3120902
3120903
3120904 3120906
3120908
3120909
3120910 3120912
3120912
3121908
3121909
3121910 3121912
3122201
3122202
3122209
3122211 3122212
3122213
3122214
3180104 3180401
3180402
3180403
3180406
3180409 3180410
3180411
3180412
3180501
3180502 3180503
3180504
3180505
3180506 3180507
3180508
3180509
3180510
3180511 3180512
3180513
3180514
3180515 3181105
2101102

.

.

KEPPEL

.

.

.

QRC/S 32

•

3060102 3060103 3060105 3060201 3060202 3060203 3060204 3060205 3060206 3060207 3060208 3060210 3060211 3060301 3060301 3060305 3060305 3060306 3060307 3060308 3060309 3060310	(SPLIT) (SPLIT)
3060312 3060313 3060314 3060315 3060401 3060402 3060414 3060415 3060416 3060501 3060502 3060503 3060503 3060503 3060510 3060512 3060610 3060711 3060711 3060711 3060715 3060715 3060806 3060813 3060814 3062005 3062004 3062005 3062005 3062006 3062007 3062008 3062009	(SPLIT)

.

QRC/S 32

•

3180301 3180302	
3180303 3180305	
3180306 3180307 3180308	
3180309 3180310 3180311	
3180601 3180602	
3180603 3180604 3180605	
3180605 3180606	
3180607 3180608 3180609	
3180610 3180611	
3180701 3180702 3180703	
3180704 3180705	
3180706 3180707 3180708	
3180709 3180710	
3180711 3180712 3180713	
3180801 3180802 3180803	
3180804 3180805	
3180806 3180807 3180808	
3180809 3180810	
3180811 3180812 3180813	
3180814 3180815 3181101	
3181102 3181103	
3181104 3181105 3181106	
3181107 3181108	
3181109 3181110 3181111	

.

.

.

QKC/S 32

3151401 3151402 3151403 3151404 3151405 3151406 3151406 3151406 3151407 3151409 3151409 3151410 3151411 3151412 3151501 3151502 3151503 3151504 3151505 3151505	(SPUT) [SPUT]
3151513 3160102 3160104	[SPLIT]
3160109 3160110 3160401 3160402 3160403 3160403 3160404 3160405 3160406 3160407	[SPLIT]
3160408 3160409 3160409 3160409 3160410 3160411 3160412 3160502 3160506 3160500 3160601 3160603 3160605 3160605 3160805	[SPLIT] [SPLIT] [SPLIT]

3130401 3130402 3130403 3130407 3130408 3130408 3130409 3130410 3130411		RRC/5 32
3130412 3130705 3130706 3140101 3140102 3140103 3140104 3140105 3140106	[SPLIT] [SPLIT]	
31 40107 31 40108 31 40109 31 40110 31 40201 31 40202 31 40203 31 40204 31 40205		
31 40206 31 40207 31 40208 31 40209 31 40210 31 40210 31 40301 31 40302 31 40303	· · · ·	
31 40304 31 40305 31 40306 31 40307 31 40308 31 40309 31 40310 31 40310 31 40311 31 42301	[SPLIT]	
31 42302 31 42303 31 42304 31 42305 31 42306 31 42306 31 42307 31 42308 31 42309 31 42310		
3142311 3142401 3142402 3142403 3142404 3142404 3142405 3142406 3142407 3142408		
3142409 3142410 3151303 3151304 3151309 3151310 3151310 3151312 3250501 3250503		
3250504 3250507		

3130401

RRC/5 32

3151702 3151706 3151708 3151710 3151711 3151712 3151715 3250502 3250505	(SPLIT) [SPLIT]
3250506 3250508 3251001 3251002 3251003 3251004 3251005 3251006 3251006 3251007 3251008 3251009 3251009	(SPLIT)

LYTTON

.

GRC/S 32

3200201
3200301
3200302 3200303
3200304
3200305
3200306 3200307
3200308
3200309 3200310
3200311
3200312 3200401
3200401
3200403
3200404 3200405
3200406
3200407 3200408
3200409
3200410
3200501 3200502
3200503
3200504 3200505
3200506
3200507 3200508
3200509
3200510
3200511 3200512
3200601
3200801 3200802
3200803
3200804 3200805
3200805
3200807
3200808
3200810
3200811 3200812
3200813
3200814 3200901
3200902
3200903 3200904
3200905
3200906
3201001 3201002
3201003
3201004

[SPLIT]

3201004 3201005

.

QRC/S	32
1	

3051301 3051302 3051303
3051303 3051304 3051305 3051306 3051307
3051308 3051309 3051310
3051311 3051312 3051313 3051401
3051402 3051403 3051404
3051405 3051406 3051407 3051408
3051410 3051411 3051601 3051602
3051603 3051604 3051605 3051605 3051606
3051607 3051608 3051609
3051610 3051611 3051612 3051613
3051701 3051702 3051703 3051703
3051705 3051706 3051707 3051708
3051709 3051710 3051711
3051712 3051713 3051801 3051802
3051803 3051804 3051805 3051805 3051806
3051807 3051808 3051809 3051810
3051811 3051812 3051813 3051814
3051815 3052401 3052402
3052404 3052405 3052407 3052409
3052410

MANSFIELD

.

•

QKC/S 32

•

3242005 3242006 3242007 3242010 3242011 3242012 3242106 3242107 3260401 3260402 3260403 3260404 3260408 3260408 3260409 3260410 3260411	3242006 3242007 3242010 3242011 3242012 3242106 3242107 3260401 3260402 3260403 3260403 3260404 3260408 3260409
	3260412 3250201 3250202 3250206 3250207 3250208 3250209 3250209 3250213 3250401 3250402 3250403 3250403 3250406 3250407 3250408

[SPLIT]

3110601 3110602 3110603 3110605 3110607 3110608 3110609 3110610 3110611	(SPLIT) [SPLIT]	QRC/5 32
3110613 3110614 3110615	[SPLIT]	
3110616 3110617 3110708 3110907 3111001 3111002 3111003 3111004 3111005 3111005 3111006 3111007 3111008 3111009 3111009 3111101 3111101	(SPLIT] [SPLIT] [SPLIT]	
3111108 3111110 3111111 3111111 3111203	[SPLIT]	
3111209 3111902 3111903 3111904 3111905 3111905 3111906	[SPLIT] [SPLIT]	
3111909 3111910 3111912 3112001 3112002 3112003 3112004 3112005 3112006 3112006 3112007 3112008 3112009 3112010 3112011 3112012	[SPLIT]	
3112402 3112409 3112601 3112602 3112603 3112604 3112605 3112605 3112606 3112607 3112608 3112609 3112610 3112611 3112613 3112614 3112615	[SPLIT] [SPLIT]	

·

GRC/S 32

MERRIMAC

3170401	[SPLIT]		
3170402			
3170404	(SPLIT)		
3170405 3170406			
3170407			
3170409			- (
3170413	(SPLIT)		QKC/S 32
3170501			Khups IC
3170502			1 1
3170503 3170504			
3170505			
3170506			
3170507			
3170508			
3170509			
3170510 3170511			
3170512			
3170513			
3170613			
3170616			
3170705			
3170706 3170707			
3170708			
3170709			
3170710			
3170711			
3170712 3170713			
3170713			
3170716			
3170801			
3170802			
3170803			
3170804 3170805			
3170806			
3170807		•	
3170808			
3170809			
3170810			
3170811 3170812			
3170813			
3170902			
3170903			
3170909			
3170914 3171301			
3171302			
3171303			
3171304			
3171305 3171306			
3171306			
3171308			
3171309			
3171310			
3171311			
3171312 3171313			
3171313			
3171501			
3171502		•	
3171503			
3171504			
3171505 3171508	(SPLIT)		
3171507			
3171508			
3171509			
3171510			
3171511			

Queensland Nationals

1

MERRIMAC

QRC/S 32

.

١

3050901 3050902 3050903 3050904 3050905 3050906 3050907 3050908 3050909	[SPUT]			
3050910 3050911 3050912 3051102 3051106 3051107				
3051108 3051109 3051110 3051111 3051111 3051112 3051409			·	
3051412 3051501 3051502 3051503 3051504 3051505				
3051506 3051507 3051508 3051509 3051510 3051511 3051512				
3051513 3051514 3051901 3051902 3051903 3051904				
3051905 3051906 3051907 3051908 3051909 3051909 3051910		·		
3051911 3052001 3052002 3052003 3052004 3052005 3052006	I			
3052101 3052102 3052103 3052104 3052106 3052107				
3052403 3052406 3052408 3052501 3052502 3052502 3052503				
3052504 3052505 3052506 3052507 3052508 3052508 3052509 3052510				
3060101 3060102 3060105 3060106	(SPLIT) [SPLIT]			

RKC/5 32

RRC/S 32

MOGGILL

.

.

.

RKC/S 32

3130504 3130508 3130509 3130510
3130602 3130606 3130607 3130610 3130611 3230101
3230102 3230103 3230104 3230105 3230106 3231101
3231102 3231103 3231201 3231202 3231202 3231203
3231204 3232201 3232202 3232203 3232203 3232204
3232205 3232206 3232207 3232208 3232209 3232209 3232210
3232211 3232212 3232213 3232214 3232301
3232302 3232303 3232304 3232305 3232308 2232308
3232309 3232310 3232311 3232312 3232313 3232313 3232314
3232315 3232401 3232402 3232501 3232502

QRC/S 32

3110617 3110901	(SPLIT)
3110902 3110903 3110904 3110905 3110906 3110907 3110908 3110909 3110910 3110911 3110912	[SPLIT]
3110913 3110914 3111102 3111103 3111104 3111105 3111107 3111107 3111109 3111110 3111110 31111201 3111201 3111204 3111205 3111206 3111207 3111208 3111211	(SPLIT)
3111212 3111302 3111401	[SPLIT]
3111410 3111411 3111701 3111702	(SPLIT)
3111703 3111705 3111705 3111706 3111707 3111708 3111709 3111709 3111710 3111711 3111712 3111713 3111714 3111714 3112701 3112702 3112703 3112704 3112705 3112706 3112708 3112710 3112711 3112712 3112712	(SPUT)

.

.

3190601
3190602
3190603
3190604
3190605
3190606
3190607
3190608
3190610
3191101
3191102
3191103
3191104
3191105
3191106
3191107
3191108
3191109
3191110
3131110
3191111
3191601
3191602
3191603
3191604
3191605
3191606
3191607
3191608
3191609
3192001
3192002
3192005
3192006
3192007
3192008
3192009
3192012
3192013
3230701
3230702
3230703
3230704
3230707
3230710
3230711
3230712
3230712
3230713
3230714
3230801
3230802
3230803
3230804
3230805 3230806
3230807
3230808
3230809
3230810
3230811
3230812
3230813
3230814
3231204 3231301
3231301
3231302
3231303
3231304
3231305
3231306
3231307
3231308
3231309
3231401
3231402
3231402
3231402

QRC/5 32

QRC/S 32

.

.

.

.

Redistribution Submission

QRC/S 32

3212010 3212013 3240801 3240802 3240803 3240805 3240806 3240807 3240909 3240901 3240902 3240903 3240904 3240905 3240906 3240907 3240908 3240907 3240908 3240909 3241101 3241102 3241103 3241104 3241105 3241105 3241106 3241107 3241108 3241107 3241108 3241109 3241100 3241107 3241108 3241109 3241100 3241107 3241108 3241201 3241201 3241201 3241201 3241203 3241204 3241205 3241205 3241206 3241207 3241308 3241204 3241205 3241206 3241207 3241308 3241204 3241205 3241206 3241207 3241308 3242004 3242008 3242004 3242009 3260405 3260405 3260405 3260405 3260407 3260405 3260405 3260407 3260405 3260405 3260407 3260405 32605 32605 32605 326209 326209 326209	[SPLIT]
3262602 3262605 3262609	[SPLIT]

,

.

RC. 5 32

RRC / 5 32

.

QRC/5 32

.

.

.

QRC/S 32

3012001 3012002 3012005 3012101 3012102 3012103 3012104 3012106 3012107	
3012108 3012109 3012110 3012111 3012112 3012113 3012114 3012115 3012201 3012202	
3012203 3012204 3012205 3012206 3012207 3012207 3012208 3012209 3012210 3012211	
3012212 3012213 3012214 3012215 3012216 3012302 3012303 3012710 3030309	
3030501 3030502 3030503 3030504 3030505 3030505 3030506 3030507 3030508 3030601 3030602	
3030603 3030604 3030605 3030606 3030607 3030608 3030609 3030609 3030610 3030611	
3030612 3030613 3030701 3030702 3030703 3030713 3030713	

· .

QRC/S 32

3040902 3040903 3040904
3040905 3040909 3040910
3040912 3040913 3042101 3042108
3042201 3042202 3042203
3042204 3042205 3042206 3042207
3042208 3042209 3042210
3042305 3042306 3042308 3042309
3042505 3042602 3042603
3042605 3042701 3042702 3042703
3042704 3042705 3042706 3042707
3042708 3042709 3042801
3042802 3042803 3042804 3042805
3042806 3042807 3042808 3042809
3042810 3042811 3042901
3042902 3042903 3042904 3042905
3042906 3042907 3042908
3042909 3043001 3043002 3043003 3043003
3043004 3043005 3043006 3043007
3043008 3043009 3043301 3043302
3043302 3043303 3043304

.

QRC/S 32

3120905 3120907	
3120911 3121001	
3121002 3121003	
3121004 3121005	
3121006 3121007 3121008	
3121009 3121010	
3121011 3121012	
3121101 3121102	
3121103 3121106 3121112	
3121501 3121502	
3121511 3121601	
3121602 3121603 3121604	
3121605 3121607	
3121608 3121609	
3121610 3121611 3121612	
3121904 3121905	
3121906 3121907	
3122301 3122302 3122303	
3122304 3122305 3122306	
3122306 3122307 3122308	
3122308 3122309 3122310	
3122311 3180405	

NERANG

QRC/S 32

NICKLIN

[SPLIT]

[SPLIT]

3110601 3110602

3110604

.

3110604 3110605	[SPLIT]			
3110606 3110612				
3110614 3110702	(SPLIT)			
3110703 3110704				
3110705 3110706				
3110707				
3110708 3110711	(SPLIT)			
3110712 3110713				
3110714 3110715				
3111302	(SPLIT)			
3111302 3111315	(SPLIT) (SPLIT)			
3111315 3112501	(SPLIT)			
3112502 3112504				
3112506				
3112508 3112509				
3112510 3112510	(SPLIT) (SPLIT)			
3112512 3120207				
3120301 3120301	(SPLIT) (SPLIT)			
3120302				
3120303 3120303	(SPLIT) (SPLIT)			
3120304 3120305				
3120306 3120307	(SPLIT)			
3120307 3120308	[SPLIT]			
3120309				
3120310 3120310	(SPLIT) (SPLIT)			
3120311 3120312				
3120313 3120313	(SPLIT) (SPLIT)			
3120314 3120314	[SPLIT] [SPLIT]			
3120701				
3120702 3121805	[SPLIT]			
3121806 3121807	(SPLIT)			
3121807 3121808	[SPLIT]			
3121810 3122001	(SPLIT)			
3122002				
3122003 3122003	(SPLIT) [SPLIT]			
3122004 3122008				
3122009 3122010				
3122011	[SPLIT]			

QRC/S 32

			•		
3110101 3110103 3110104 3110105 3110109 3110110 3110112 3110201 3110202 3110203 3110204 3110205 3110206 3110207 3110208 3110207 3110208 3110209 3110210 3110211 3110212 3110213 3110214 3110215 3110301 3110302 3110303 3110304 3110305 3110305 3110306 3110307 3110308 3110307 3110308 3110309 3110310 3110310 3110311 3110312 3110313 3112101 3112105 3112105 3112107 3112108 3112109 3112110 3112111 3112112	(SPLIT) (SPLIT) (SPLIT)			QKC/S 32	
3112116 3112117 3112202 3112203 3112204 3112204 3112205	(SPLIT)				
3112206 3112210 3112212 3112213 3112301 3112302 3112303 3112304 3112305 3112306 3112306 3112307 3112308 3112309 3112310 3112311 3112403 3112405			·		

NOOSA

3112405 3112406

Redistribution Submission

to be

QKC/S 32

QRC/S 32

.

3182001 3182101
3182102 3182103 3182104
3182105 3182106
3182107 3182108 3182109
3182110 3182111 3182201
3182202 3182203
3182301 3182302 3220301
3220302 3220303 3220304
3220305 3220306
3220307 3220308 3220309
3220314 3220315 3220401
3220402 3220403 3220404
3220405 3220406
3220407 3220408 3221501
3221502 3221503 3222101
3222102 3222103 3222301
3222302 3222303
3222304 3222305 3222306
3222307 3222401 3222402
3222403 3222404 3222405
3222406 3222407 3222408
3222409 3222410
3222411

RRC/S 32

3121104 3121105 3121107 3121108
3121109 3121110 3121111 3121113 3121201
3121202 3121203 3121204 3121205 3121205 3121206 3121207
3121208 3121209 3121210 3121211 3121211 3121212
3121213 3121214 3121214 3121215 3121301
3121302 3121303 3121304 3121305 3121306 3121306 3121307
3121307 3121308 3121309 3121310 3121311 3121311
3121401 3121402 3121403 3121404 3121405 3121405 3121406
3121407 3121408 3121409 3121410 3121410 3121411
3121412 3121413 3121414 3121415 3121503 2121504
3121504 3121505 3121506 3121507 3121508 3121509
3121510 3121512 3121513 3121514 3121605
3121606 3121612 3121613 3121701 3121702 3121703
3121704 3121705 3121706 3121707 3121707 3121708
3121709 3121710

-

.

QKC 5 32

.

1

.

.

.

QRC/S 32

3202701 3202702 3202704 3202705 3202706 3202707 3202708 3202709 3202709 3202709 3202709 3202801 3202801 3202802 3202804 3202805 3202804 3202809 3202809 3203001 3203002 3203003 3203004 3203005 3203004 3203005 3203006 3203007 3203008 3203007 3203008 3203001 3203010 3203010 3203101 3203102 3203104 3203105 3203104 3203105 3203106 3203107 3203108 3203107 3203108 3203107 3203108 3203401 3203402 3203403 3203404 3203405 3203406 3203407 3203408	[SPLIT]	
3203408 3203409 3203410 3203411 3250604 3250801 3250802	(SPLIT)	
3250803	-	

3060403 3060404 3060405 3060407 3060408 3060409 3060409 3060401 3060411 3060412 3060413 3060504 3060505 3060506 3060507 3060508 3060507 3060603 3060604 3060605 3060605 3060606 3060607 3060608 3060609 3060701 3060703 3060704 3060703 3060704 3060705 3060706 3060703 3060704 3060703 3060704 3060703 3060704 3060705 3060704 3060703 3060704 3060703 3060704 3060703 3060704 3060703 3060704 3060703 3060704 3060703 3060704 3060703 3060704 3060703 3060704 3060703 3060704 3060703 3060704 3060705 3060706 3060703 3060704 3060703 3060704 3060705 3060706 3060703 3060704 3060703 3060703 3060704 3060703 3060703 3060704 3060703 3060703 3060704 3060703 3060707 3060703 3060707 3060703 3060707 3060703 3060707 306070	(SPLIT)
3061103 3061110 3061111 3061112 3061202 3061202 3061202	(SPLIT) (SPLIT) (SPLIT)

QRC/S 32

-

.

QRC/S 32

,

3061202 3061203	[SPLIT]
3061203	
3061207	
3061210	(SPLIT)
3061210	(SPLIT)
	[SPLIT]
3062001	
3062002	

SANDGATE

.

QRC/5 32

.

3180404 3180407 3180408 3181406 3181508
3181509 3181510 3181511 3181512 3181513 3181601 3181602
3181603 3181604 3181605 3181606 3181607 3181608 3181701 3181702
3181702 3181703 3181704 3181705 3181705 3181706 3181707 3181708 3181801
3181802 3181803 3181803 3181804 3181805 3181805 3181806 3181807 3181808
3181809 3181810 3181811 3181811 3181812 3181813 3181901
3181902 3181903 3181904 3181905 3181906 3181907 3181908
3181909 3181910 3181911 3181912 3181913 3182002 3182003 3182004
3182005

.

QRC/S 32

3210101
3210103
3210103
3210105
3210106
3210107
3210108
3210109
3210110
3210201
3210202
3210203
3210204
3210205
3210206
3210207
3210208
3210301
3210302
3210303
3210304
3210304 3210305
3210306
3210307
3210308
3210309
3210401
3210402
3210403
3210404
3210405
3210406
3210407
3210408
3210409
3210403
3210411
3210411
3210412
3210501
3210502
3210502
3210503
3210504
3210505 3210506
3210601
3210602
3210603
3210604
3210605
3210606
3210607
3210608
3210609 3210610
3210611
3210612
3210701
3210702
3210703
3210704
3210705
3210706
3210707
3210708
3210709
3210710
3210711
3210712
3210801
3210802
3210803
3210804
3210805 3210806
171100116

3210101

.

QRC/5 32

3210807 3210808 3210809 3210810 3210811 3210911 3210901 3210903 3210906 3210907 3211203 3211301 3211302 3211304 3211304 3211305 3211304 3211305 3211307 3211308 3211309 3211311 3211312 3240402 3240403 3240404 3240405 3240407 3240501 3240502 3240503 3240504	(SPUT) [SPUT]
3240503	
3240504 3240506	
3240508	
3240508	
3240608	[SPLIT]
3240609	

QRC/S 32

3160701	
3160702 3160703	
3160704 3160705	
3160706 3160707	
3160708 3160709	
3160710 3160711	
3160712 3160713	
3161601 3161609	
3161610 3161611	
3161613 3161702 3161703	
3161703 3161704 3161705	
3161706 3161707	
3161708 3161801	
3161802 3161803	
3161804 3161805	
3161806 3161807	
3161808 3161809	
3161810 3161811	
3161812 3161813	
3161814 3161901	
3161902 3161903 3161904	
3161904 3161905 3161906	
3161907 3161908	
3161909 3161910	
3161911 3161912	
3162001 3162002	
3162003 3162004	
3152006 3162007	
3162008 3162009 3162010	
3162010 3162011 3162103	
3162103 3162201	
3162202 3162203	
3162204 3162205	
3162206 3162207	
3162213	

Queensland Nationals

[SPLIT]

-

•

ī

Redistribution Submission

QRC/S 32

3250701 3250702 3250703
3250704 3250705 3250706 3250707
3250708 3250709 3250710
3250711 3250712 3250713 3250714
3250901 3250908 3250203 3250204
3250205 3250210 3250211
3250212 3250301 3250302 3250303
3250304 3250305 3250306 3250307
3250308 3250309 3250404
3250405 3250409 3250601 3250602
3250603 3250605 3250606 3250607
3251201 3251202 3251203 3251203 3251204
3251205 3251206 3251208
3251210 3251401 3251402 3251403
3251405 3251406 3251407 3251408

Redistribution Submission

•

.

.

QRC/S 32

٠

3262912 3262911 3262910 3262810 3262809 3262808 3262808 3262807	(SPLIT)
3262806 3262805 3262804 3262803 3262802 3262801 3262710 3262709 3262708 3262708 3262706 3262705 3262705 3262703 3262613 3262611 3262611 3262610 3262608 3262607 3262606	[SPUT]
3262604 3262603 3261701 3261005 3261004 3261003 3261002 3261002 3261001	
3260809 3260806 3260805 3260804 3260803 3260803 3260802	(SPLIT)
3260801 3251601 3242207 3242206 3242205 3242204 3242203 3242203 3242202 3242201 3242108 3242105 3242104 3242103	(SPLIT)

•

3161001 3161002 3161003 3161004 3161005 3161006 3161007 3161000 3161010 3161010 3161011 3161012 3161013 3161201 3161203 3161204 3161205 3161206 3161207 3161210 3161211 3161212 3161213 3161211 3161215 3162005 3162101 3162101 3162102 3162101 3162102 3162104 3162105 3162106 3162107 3162108 3162107 3162108 3162101 3162102 3162103 3162104 3162105 3162104 3162105 3162106 3162107 3162108 3162108 3162107 3162108 3162111 3162112 3162311 3162311 3162411 3162411 3162411 3162411 3162411 3162411 3162411 3162411 316	[SPLIT]
--	---------

QRC/5 32

.

3162416 Queensland Nationals

3162415

.

Redistribution Submission

.

QRC/S 32

3162417
3162501 3162502
3162503 3162504
3162505
3162506 3162507
3162508 3162509
3162510 3162511
3162512
3162513 3162514
3162601 3162602
3162603 3162604
3162605 3162606
3162607
3162608 3162609
3162610 3162611
3162612 3162613
3162614
3162615 3170601
3170602 3170603
3170604 3170605
3170606 3170607
3170608
3170609 3170610
3170611 3170612
3170614 3170615
3170701
3170702 3170703
3170704

,

THURINGOWA

.

.

QRC S 32

,

3031305 3040601 3040602 3040603 3040604 3040605 3040605 3040606 3040607 3040608	[SPLIT] [SPLIT]
3040608 3040609 3040609 3040610 3040611 3040702 3040704 3040801 3040802 3040803 3040805 3040806 3040805 3040806 3040807 3040808 3040811 3040813 3040906 3040911 3041001 3041002 3041005 3041005 3041005 3041005 3041005 3041005 3041007 3041008	(SPLIT) [SPLIT] [SPLIT]
3041014 3041101 3041102 3041103 3041103 3041104 3041105 3041105 3041107 3041108	
3041109 3041110 3041111 3041112	

QRC/S 32

31 40304 31 40810 31 40811 31 40901 31 40902 31 40903 31 40905 31 40906 31 40907 31 40908 31 40908 31 40910	(SPLIT)
	[SPLIT]
3141514 3141515 3141601 3141602	

æ

3141515 3141601 3141602 3141603

,

.

QRC S 32

•

÷

•

.

.

QRC/S 32

31 40 40 1 31 40 40 8	
3140501 3140502 3140503	
3140504 3140505 3140506	
31 40507 31 40508	
3140509 3140510 3140511	
3140512 3140513 3140514	
3140515 3140516 3140517	
31 40601 31 40602	
31 40603 31 40604 31 40605	
31 40606 31 40607 31 40608	
31 40609 31 40610	
3140611 3140612 3140702	
3140703 3140705 3140706	
3140707 3140708 3140710	
3140711 3140712	
3140714 3140803 3140804	
3140805 3140809 3141105	
3141107 3141108 3141110	
3141111 3141203	
3141204 3141207 3141208	
3141209 3141210 3141211	
31 41 301 31 41 302 31 41 303	
3141304 3141309	
31 41 31 1 31 41 702 31 41 709	

3141709 3141712 [SPLIT]

QKC/S 32

3040804 3040809
3040810 3040812 3040901
3040907 3040908 3041013
3041201 3041202 3041203
3041204 3041205 3041206
3041301 3041302 3041303
3041304 3041305 3041306 2041401
3041401 3041402 3041403 3041403
3041405 3041405 3041406 3041407
3041408 3041409 3041410
3041411 3041501 3041502
3041601 3041602 3041603
3041604 3041605 3041701
3041702 3041703 3041704
3041705 3041706 3041707 3041801
3041802 3041803 3041804
3041805 3041806 3041807
3041808 3041809 3041901
3041902 3041903 3041904
3041905 3041906 3041907
3041908 3041909 3042001
3042002 3042003 3042004 2042005
3042005 3042006 3042102 3042103
3042103 3042104 3042105 3042106
3042108 3042107 3042301

3042301

.

QRC/S 32

QRC/5 32

.

.

QRC/S 32

3090905
3091001
3091002
3091003
3091004
3091005
3091006
3091007
3091101
3091102
3091103
3091104
3091105
3091106
3091107
3091108
3091109
3091110
3091111
3091201
3091202
3091203
3091204
3091301
3091302
3091303
3091304
3091305
3091306
3091401
3091402
3091402
3091403
3091404
JU31403

.

QRC/S 32

.....

3140402 3140403 3140405 3140405 3140406 3140407 3150301 3150302 3150303 3150304 3150305 3150306 3150307 3150403 3150403 3150404 3150405 3150406 3150406 3150501 3150503 3150506 3150506 3150507 3150508 3150507 3150508 3150507 3150508 3150507 3150508 3150507 3150508 3150507 3150508 3150507 3150606 3150607 3150607 3150608 3150607 3150608 3150607 3150608 3150601 3150701
3150506 3150507 3150508 3150509 3150510 3150601 3150602 3150603 3150604 3150605 3150606 3150607 3150608 3150609 3150610 3150611

.

QRC. /S 32

.

. September 4.

QRC/S 32

.

.

.

3050402 3050403 3050404	
3050405 3050406 3050407 3050409	
3050501 3050502 3050503 3050504 3050505	
3050506 3050507 3050508 3050509	
3050510 3050511 3050601 3050602	
3050603 3050604 3050605 3050606 3050606	
3050701 3050702 3050703 3050703 3050704	
3050705 3050706 3050707 3050708	
3050709 3050710 3050801 3050802 3050803	
3050803 3050804 3050805 3050806 3050807	
3050808 3050809 3050810 3050811	
3050812 3050813 3050901 3051001 3051002	
3051003 3051004 3051005 3051006	
3051007 3051008 3051009 3051010 3051011	
3051101 3051103 3051103 3051104 3051105	
3051201 3051202 3051203 3051204	
3051205 3051206 3051207 3051208 3051208 3051209	
3051203 3051210 3051211	

[SPLIT]

.

The party of

[SPLIT]

WOODRIDGE

.

.

QRC/S 32

3251301 3251302 3251303 3251304 3251305 3251306 3251307 3251308 3251404 3251404 3251409 3251410 3251411 3251501 3251502 3251503 3251504 3251505 3251506	(SPUT) (SPUT)
3251507 3251508 3251509 3251510 3251511 3251512 3251513 3251514 3251601 3251602 3251603 3251604 3251605 3251606 3251607 3251608 3251609 3251610 3251611 3251701 3251702 3251703 3251704 3251705	(SPLIT) (SPLIT)
3251706 3251707 3251707 3251709 3251709 3251710 3251711 3251712 3251801 3251802 3251803 3251804 3251805 3251805 3251806 3251807 3251809 3251809 3251809 3251809 3251800 3251901 3251901 3251902 3251904 3251905 3251906 3251907 3251908	
3251908 3251909 3251910 3251911 3251912 3251913 3250806	ISPI ITT

3260806

[SPLIT]

•

•

.

.

.

QRC/S 32

3240101	
3240101	
3240102	
3240103	
3240104	
3240105	
3240106	
3240107	
3240108	
3240109	
3240110	
3240111	
3240112	
3240113	
3240201	
3240202	
3240203	
3240204	
3240205	
3240301	
3240302	
3240303	
3240304	
3240305	
3240306	
3240307	
3240308	
3240309	
3240401	
3240406	
3240408	
3240409	
3241207	
3241208	
3241209	
3241401	
3241402	
3241405	
3241406	
3241407	
3241408	
3241501	
3241502	
3241503	
3241509	
3241510	
3241601	
3241602	
3241603	
3241604	
3241605	
2041201	
1/41/01	
3241701	
3241701	
3241702	
3241702 3241703	
3241702 3241703 3241704	
3241702 3241703 3241704	
3241702 3241703 3241704 3241705	
3241702 3241703 3241704 3241705 3241705 3241706	
3241702 3241703 3241704 3241705 3241705 3241706	
3241702 3241703 3241704 3241705 3241705 3241706 3241707	
3241702 3241703 3241704 3241705 3241706 3241706 3241707 3241708	
3241702 3241703 3241704 3241705 3241705 3241706 3241707	
3241702 3241703 3241704 3241705 3241706 3241706 3241707 3241708 3241801	
3241702 3241703 3241704 3241705 3241706 3241707 3241708 3241708 3241801 3241802	
3241702 3241703 3241704 3241705 3241706 3241707 3241708 3241801 3241802 3241803	
3241702 3241703 3241704 3241705 3241706 3241707 3241708 3241801 3241802 3241803	
3241702 3241703 3241704 3241705 3241706 3241707 3241708 3241801 3241802 3241803 3241803 3241804	
3241702 3241703 3241704 3241705 3241706 3241707 3241708 3241801 3241802 3241803	
3241702 3241703 3241704 3241705 3241706 3241707 3241708 3241801 3241802 3241803 3241803 3241804	
3241702 3241703 3241704 3241705 3241706 3241707 3241708 3241801 3241802 3241803 3241803 3241804 3241805 3241806	
3241702 3241703 3241704 3241705 3241706 3241707 3241708 3241801 3241802 3241803 3241803 3241804 3241805 3241806 3241807	
3241702 3241703 3241704 3241705 3241706 3241707 3241708 3241801 3241802 3241803 3241803 3241804 3241805 3241806	
3241702 3241703 3241704 3241705 3241706 3241707 3241708 3241801 3241802 3241803 3241804 3241805 3241806 3241806 3241807 3241808	
3241702 3241703 3241704 3241705 3241706 3241707 3241708 3241801 3241802 3241803 3241804 3241805 3241806 3241806 3241808 3241808 3241809	
3241702 3241703 3241704 3241705 3241706 3241707 3241708 3241801 3241802 3241803 3241804 3241805 3241806 3241806 3241807 3241808	
3241702 3241703 3241704 3241705 3241706 3241707 3241708 3241801 3241802 3241803 3241804 3241805 3241806 3241806 3241808 3241808 3241809 3241810	
3241702 3241703 3241705 3241705 3241706 3241707 3241708 3241801 3241802 3241803 3241804 3241805 3241805 3241806 3241807 3241808 3241809 3241810 3241811	
3241702 3241703 3241705 3241706 3241707 3241708 3241707 3241708 3241801 3241802 3241803 3241804 3241805 3241805 3241806 3241807 3241808 3241809 3241810 3241811 3241901	
3241702 3241703 3241705 3241705 3241706 3241707 3241708 3241801 3241802 3241803 3241804 3241805 3241805 3241806 3241807 3241808 3241809 3241810 3241811	
3241702 3241703 3241705 3241705 3241706 3241707 3241708 3241801 3241802 3241803 3241804 3241805 3241805 3241806 3241807 3241808 3241809 3241810 3241811 3241901 3241902	
3241702 3241703 3241705 3241706 3241707 3241708 3241801 3241802 3241803 3241803 3241804 3241805 3241806 3241807 3241808 3241809 3241810 3241810 3241811 3241901 3241902 3241902	
3241702 3241703 3241705 3241705 3241706 3241707 3241708 3241801 3241802 3241803 3241804 3241805 3241805 3241806 3241807 3241808 3241809 3241810 3241811 3241901 3241902	
3241702 3241703 3241705 3241706 3241707 3241708 3241801 3241802 3241803 3241803 3241804 3241805 3241806 3241807 3241808 3241809 3241810 3241810 3241811 3241901 3241902 3241902	

3241905

(SPLIT) (SPLIT)

YERONGA

QRC/S 32

•

PO Box 600 Nambout 4560

17th November 1998

3.3

QRC/S



Electoral Review Commissioners Electoral Commission Queensland GPO Box 1393 Brisbane 4001

Fax 3229 7391

Re Electoral Re-distribution Concerning the District of Nicklin

Dear Electoral Review Commissioners

I submit that the re-distribution about to be undertaken in respect of Queensland electoral Districts and in particular the District of Nicklin and Districts adjacent to Nicklin should take account of the strong community of interest for constituents in the area around Nambour.

I submit that the District of Nicklin should be centred around the townships of Woombye, Pairwoods, Mapleton, Nambour, Yandina and Eumundi.

Constituents in the above towns have very little in common with residents in the Glasshouse area, let alone residents in the Caboolture Shire as is the case now in the District of Nicklin.

That the District of Nicklin should be wholly contained within that part of the Shine of Maroochy west of the Bruce Highway.

Gregory J Pitman Constituent of Nicklin

FILE No.	EX/79/2
ACTION OFFICER	DEC
REG. No. Q	20/533
DOCUMENTED	YES/MGD
SCANNED	YES/200
ATTACHED	YES/109
REPLY BY	~
REPLY SENT	
ECQ. RECORDS	AAS
17	<u>I</u> u

r.9



The Liberal Party of Australia

QUEENSLAND DIVISION

17 November 1998

QRC/534

The Secretary Queensland Redistribution Commission Floor 6 Forestry House 160 Mary Street Brisbane 4000

Dear Mrs Aurisch,

Please find enclosed a submission on behalf of the Liberal Party of Australia (Queensland Division) for the proposed redistribution of Queensland electorate boundaries.

The submission is accompanied by maps of the 81 electoral districts for which the Liberal Party is recommending changes.

Should you require any further information please don't hesitate to contact me.

Yours sincerely,

heler reø

State Director

009	2033
FILE No.	EX/79/0
ACTION OFFICER	DEC
REG. No. Q	ec/s 34
DOCUMENTED	YES/ICO
SCANNED	YES/RO
ATTACHED	YES/KCS
REPLY BY	\sim
REPLY SENT	
ECO. RECORDS	

LRC/5 34

Liberal Party of Australia (Qld Division)

Submission

to

Queensland Redistribution Commission

17 November 1998

Introduction

RRC/S 34

This submission has been prepared in accordance with the provisions of the *Electoral* Act 1992 (The Act).

It provides for 89 seats, five of which have an area of 100,000 sq km or more and are created in accordance with section 45(1)(b) of the Act.

It is proposed that two seats be abolished - Chermside and Greenslopes - and two new seats be created - Glasshouse and Mudgeeraba. A number of name changes are proposed :

- Archerfield to Calamvale
- Kedron to Stafford
- Merrimac to Robina
- Mooloolah to Mooloolaba
- Mount Gravatt to Holland Park
- Nicklin to Yandina

The Liberal Party has relied upon the enrolment projections provided by the Electoral Commission Queensland. While the accuracy of some of these are open to debate, they represent a generally fair estimate across the board of population movements.

In preparing its submission the Liberal Party has suggested boundaries which take into account those factors outlined in section 46 of the Act. Where possible no changes have been made to the boundaries of those electorates which do not require modification to meet the demands of the current quota of 24 559.

No changes have been suggested in the following electorates :

- Beaudesert
- Crows Nest
- Gregory
- Hinchinbrook
- Mackay
- Warwick
- Western Downs
- Whitsunday

Suggested changes have been kept to a minimum. In some instances these are limited to those which are required to bring seats within quota. In other cases some suggested changes are the consequence of more significant changes in neighbouring electorates.

QRC/S 34

However, extensive changes have been suggested in the area from Noosa in the north, west to Ipswich and south to the border. Even within this area suggested changes have been minimised where there is no requirement for a substantial redrawing of boundaries. The Liberal Party regards the element of continuity within electorates as important.

Efforts have been made not to divide communities. However, in areas of significant population or rapid growth this has been difficult. Major urban centres entitled to more than one electorate must be treated differently from smaller communities where the aim has been to retain those communities within the one electorate.

Location of New Electorates

As it is now over 7½ years since the last redistribution was undertaken it is clear that enrolment changes and differing rates of growth will require the movement of a number of seats from areas of limited growth to areas of more rapid population expansion. The key to a successful redistribution is to make the necessary changes in the most appropriate places to ensure the maximum longevity of the boundaries.

RRC/5 34

In its 1991 Report, Proposed Queensland Electoral Districts - Reasons, Description and Maps, the Electoral and Administrative Review Commission (pp. 7 -27) divided the State into a number of regions for the purpose of describing the changes it proposed. The Liberal Party has adopted these regional groupings in assessing the location of new seats. Obviously, these regions have no legislative force but are simply a tool to assist in comparisons over time.

It is important to realise that the boundaries arising from this redistribution can be expected to be current for up to $7\frac{1}{2}$ years or for three elections. Consequently, it is important to consider population changes over this period to ensure the boundaries remain current.

The following table summarises the seat entitlements by region, comparing the existing position (which has been in force for the 1992, 1995 and 1998 elections) with the situation at 12 October 1998 and at 1 January 2000.

Region	Number of Seats	Entitlement at 12.10.98	Entitlement at 1.1.00
Gold Coast	8	8.82	9.24
Brisbane - Gold Coast	7	7.19	7.66
South Brisbane	13	13.06	12.49
North Brisbane	13	12.71	11.70
Ipswich	3	2.92	2.95
Southern Queensland	7	6.89	6.53
Brisbane - Sunshine Coast	5	5.56	5.99
Sunshine Coast	5	5.84	6.70
Wide Bay - Burnett	6	6.12	6.21
Central Queensland	5	4.68	4.52
North Queensland -			
Cairns	5	4.78	4.27
Townsville	4	4.07	3.44
Mackay	3	3.03	2.62
	12	11.88	10.33
Seats < 100,000 sq km	5	4.46	4.02
	89	89	89

Table 1Entitlement to Seats by Region

The areas of most rapid growth from 1991 to 1998 are quite clear - the Gold Coast and Sunshine Coast - and there is compelling evidence that a new seat is warranted in both regions. When the 2000 entitlement is also considered it is clear that this growth is expected to continue, reinforcing the argument that new seats are justified in these areas.

Over time it is clear that rapid growth is continuing in the Brisbane to Gold Coast corridor and the Brisbane to Sunshine Coast corridor. In the short term this will augment the claims of both the Gold Coast and Sunshine Coast for additional seats while providing sufficient enrolments to justify extra seats in these corridors in the longer term.

Consideration must be given to the abolition of two seats and the regions from which they will be taken.

Current entitlements indicate that a seat could be taken from amongst the five currently greater than 100,000 sq km in area. While this could be justified on the basis of current enrolments, there are a number of consequences which must be considered. The abolition of one of these seats would add significantly to the area of adjacent seats as well as imposing significant burdens upon electors in these parts of the State. Drawing on the opportunities provided by section 45(1) (b) of the Act it is possible to construct five electorates which meet numerical requirements as well as having regard to those elements of section 46 required to be considered by the Commission.

Looking ahead to 2000 the comparative decline in enrolments in Brisbane provides a key to the area from which the two seats to be abolished should be taken. 13 seats are presently located to both the north and south of the Brisbane River (treating Indooroopilly as a northside seat).

QRC S 34

Projections to 2000 suggest an over-representation of 1.30 seats on Brisbane's northside and an over-representation of 0.51 seats on Brisbane's southside. There is compelling evidence that the two seats to be abolished should be taken from the State's capital rather than from other areas.

It has been suggested that Woodridge, in the Brisbane - Gold Coast corridor, be abolished to accommodate new seats. With an enrolment of 18 133 (26.2 percent below quota) this would appear superficially attractive. However, when it is noted that Woodridge is in the centre of the fastest growing regions and in close proximity to a number of the State's largest electorates (eg. Logan - 17.5 percent above quota ; Sunnybank - 24.8 percent above quota) its abolition would be shortsighted and would pay little heed to the requirements of this rapidly expanding area.

The simple solution to Woodridge's declining enrolment is to add additional electors from the neighbouring electorates of Sunnybank, Logan and Waterford. This solution has been put forward by the Liberal Party in the expectation that growth will continue in this area and will require sufficient seats to accommodate it.

Consideration could be given to abolishing a seat in rural Queensland. This issue has been addressed in relation of seats with an area of greater than 100,000 sq kms. In relation to other rural seats similar arguments apply.

The elements of section 46(1) of the Act, while still being considered, would be of limited value if a decision was taken to abolish a rural seat.

Those of particular importance which would have to be overlooked include :

- (a) the extent to which there is a community of economic, social, regional or other interests within each proposed electoral district;
- (b) the ways of communication and travel within each proposed electoral district; and
- (c) the physical features of each proposed electoral district.

REC S 34

Such an alternative should only be considered if no other option exists. In this case this is not so as the abolition of two seats in Brisbane provides a satisfactory solution which better meets the requirements of all electors.

Proposed Electoral Districts

For comparative purposes it is proposed to discuss suggested changes according to groups of electorates as outlined by the Electoral and Administrative Review Commission in its 1991 Report. A summary of proposed electoral districts is contained in Appendix 1. Detailed mathematical descriptions of the proposed changes follow at the end of the submission in Appendix 2.

A. Gold Coast

There are currently 8 seats in this region and it is proposed that a new seat -Mudgeeraba - be located here.

Four of the seats - Broadwater, Burleigh, Surfers Paradise and Merrimac - are expected to grow at below the State-wide average. Accordingly, it is proposed to limit the changes in these seats while endeavouring to enhance their present character and, where appropriate, make the necessary corrections to ensure adequate numbers of electors are available for the new electorates.

Growth in Currumbin is expected to be above average while that in Southport will be close to the State-wide average. It is proposed to draw excess electors from the Palm Beach area from Currumbin to Burleigh to place the latter electorate above the quota.

RRC S 34

Nerang and Albert are expected to grow at rates well in excess of the average. This will assist in creating a new electorate - Mudgeeraba - which meets the objectives outlined in the Electoral and Administrative Review Commission Report (1991) at page 9 :

"..... it is believed that community of interest and other qualitative criteria are better recognised by the proposed electoral districts which combine similar closely built up and tourism influenced neighbourhoods generally to the east of the Pacific Highway in the coastal electoral districts and distinguished them form the more scattered communities to the west that extend up to the foothills of the mountains."

The proposed Mudgeeraba fulfils the role that EARC foresaw for Nerang in 1991 and, in fact, draws 20413 electors - or nearly 90 percent of its enrolment - from the existing Nerang. With the exclusion of the town of Nerang from the electorate the name Mudgeeraba - an alternative considered in 1991 - is more appropriate.

It is proposed to change the name of Merrimac to Robina to reflect more accurately changes to the electorate's boundaries. While it is acknowledged that the bulk of electors in the suburb of Robina will be included in the new seat of Robina, the inclusion of the area west of Robina Parkway and south of Mudgeeraba Creek would reinforce the community of interest within the area. This area includes the Robina Town Centre, railway station, hospital and high school. However, with the proposed seat of Mudgeeraba at the lower end of the permissible range this is not possible.

Rapid and continuing population growth permits Nerang to include the town of Nerang, the western parts of Broadwater and Southport and a significant part of the southern section of Albert (including Coomera). It is acknowledged that both Nerang and Albert will continue to exhibit rapid growth. However, alternatives are limited considering the rapid expansion occurring in the corridor from Beenleigh through the former Albert Shire.

It is proposed Albert will lose nearly 8000 electors to Nerang as well as nearly 2500 from the Beenleigh area to Waterford. $QRC \beta 3\psi$

B. Brisbane to Gold Coast

There are seven seats in this area. They fall into two specific groups - those substantially west of the Pacific Highway (Beaudesert, Logan, Waterford and Woodridge) and those east of the Highway (Cleveland, Redlands and Springwood).

There are varying rates of growth across the seven seats. However, two in particular -Springwood and Woodridge - are growing at extremely low rates. Fortunately, these problems can be overcome by transferring electors from their more rapidly growing neighbours ensuring the area maintains its level of parliamentary representation.

To increase enrolments in Woodridge, it is proposed to transfer the Underwood area from Sunnybank, areas generally north of the Logan Motorway from Waterford and parts of Marsden from Logan.

A simple transfer of the bulk of Shailer Park from Redlands to Springwood will resolve the enrolment discrepancies in these two seats. This change would ensure that the bulk of Shailer Park is located in a seat based on Logan City (Springwood) rather than Redland Shire (Redlands).

The inclusion of parts of Beenleigh in Waterford rather than Albert will enhance the character of both seats. Although the town of Beenleigh is located within the boundaries of the City of Gold Coast it remains a distinct entity which warrants its own electorate rather than being attached to the northern extremity of Albert.

To bring Cleveland enrolments below quota it is proposed to excise 3654 electors to the neighbouring seat of Capalaba. These electors will be drawn from the Thorneside and Birkdale areas to ensure that Cleveland retains its essential bayside character.

QRC | S 34

9

C. Southern Brisbane

This area comprises 13 electorates (as well as a portion of Indooroopilly). As has been indicated low growth rates warrant the abolition of one seat. It is proposed that Greenslopes be divided between South Brisbane, Bulimba and Chatsworth in the north with approximately 11,000 (or 50 percent) of its electors being transferred to Mount Gravatt in the south. For reasons outlined below it is proposed the name Mount Gravatt be changed to Holland Park.

These seats closer to the centre of the city are expected to experience limited growth and, even with these changes, it is expected both South Brisbane and Holland Park will fall below the 10 percent margin in the longer term. Changes to Lytton, another low growth seat, are designed to bring it further within this margin.

The seat of Mansfield is well over quota and would remain there without the loss of some electors. Accordingly, it is proposed to include electors from the Mount Gravatt West area in the seat of Holland Park. This would bring Mansfield within quota with an expectation it would maintain an average rate of growth.

The present seat of Sunnybank is significantly over quota and is expected to continue growing at a faster than average rate. Accordingly it is proposed to include the northern parts of this seat (Sunnybank and Eight Mile Plains) with the southern parts of the former Mount Gravatt (Macgregor and Robertson). Transfers of electors would also occur between Sunnybank and the current Archerfield. The new Sunnybank would be well within the permitted margin and, despite its low rate of growth, would be expected to remain there for some time.

Significant changes are proposed to the seat of Archerfield, including the addition of 9577 electors from the southern and western sections of Sunnybank, the loss of Archerfield and Salisbury areas to Yeronga and the loss of electors from the southern section of the electorate to Inala. Minor additions are proposed from Sunnybank and Inala.

QRC/S 34

As has been indicated these changes would require a change in name and Calamvale (an area presently on the Sunnybank - Archerfield boundary) is proposed. This seat is expected to continue to grow at a rapid rate.

Changes are proposed to Mount Ommaney through the transfer of 2410 electors from the Oxley area to Inala. This would enhance the character of both seats. At the same time it would allow electors to be transferred from the western side of Inala to boost enrolments in Bundamba, with a consequent flow-on to Ipswich.

D. Northern Brisbane

There are 13 seats in this area. The reasons for abolishing one of these are even more compelling than those which apply to seats south of the Brisbane River. Aspley and Moggill are the only two seats growing at any significant rate above the average.

The seats of Chermside and Kedron, located in the centre of this area, are both expected to lose electors in the short term. The fact that they are contiguous magnifies the problems that this will create. At the same time electorates to the immediate south and east are experiencing similar low or negative rates of growth.

As has been indicated the Liberal Party proposes the abolition of Chermside and the transfer of electors to neighbouring electorates to bring them within quota. This will result in a number of significant changes to other electorates but ones which will help create greater communities of interest.

A significant change is proposed between the electorates of Ashgrove, Brisbane Central and Mount Coot-tha. It is proposed to enhance the nature of Mount Coot-tha as a seat centred in the western suburbs and extending from Mount Coot-tha, the outstanding topographical feature of the area.

QRC S 34

Ashgrove is presently below quota and is expected to grow at a rate well below average. To increase its enrolments by simply moving its boundary towards the east is shortsighted and would result in an electorate with little focus. With proposed changes to Kedron and the abolition of Chermside this becomes an even more untenable proposition.

It is proposed to remove the entire suburb of The Gap from Ashgrove and add it to the western parts of Mount Coot-tha, including Toowong, Bardon, Mount Coot-tha and parts of Auchenflower. Route 5 from the Toowong Cemetry to Waterworks Road with an additional link along Coopers Camp Road is an established transport corridor within the proposed electorate.

While it is acknowledged that there are associations between The Gap and Ashgrove, it is submitted that keeping both suburbs in the one electorate would result in a ribbon-like electorate extending well beyond any accepted community of interest. The proposed Mount Coot-tha electorate will become one exclusively centred on the western suburbs.

Brisbane Central is in a similar position to that of Ashgrove. It is below quota and is expected to decline in population. Without a major revision of boundaries the only alternative would be to move its northern boundary far into Kedron destroying its character as a central city seat. At the same time, Ashgrove's boundaries would have to be moved eastwards into Brisbane Central, forcing the latter seat to extend even further into Kedron.

By extending Brisbane Central into the eastern section of Mount Coot-tha (Red Hill, Paddington, Rosalie, Milton and part of Auchenflower) the character of Brisbane Central would be enhanced. The proposed electorate would be more compact and have a greater community of interest.

It is proposed to divide the existing electorate of Chermside between Stafford (formally Kedron) (9647), Aspley (4050), Nudgee (3603) and Clayfield (3372).

QRC 5 34

To boost Clayfield's enrolment it is proposed to include Wavell Heights from Chermside and a small section of Nundah from Nudgee. There are clear links between these suburbs, with Sandgate Road being the principal means of transport between the existing electorate and the parts proposed to be added.

The proposed electorate of Stafford would include Stafford Heights, parts of Chermside and Wavell Heights from the existing Chermside and parts of the existing Kedron. These areas have obvious connections with the northern parts of the existing Kedron.

With the abolition of a seat in Brisbane's northern suburbs it is possible to create an electorate of Aspley based exclusively within the boundaries of the city of Brisbane. By excluding parts of the current electorate now in Pine Rivers Shire, Aspley will become an electorate with a more defined character rather than being divided into two unrelated parts as it is now. To bolster Aspley's enrolment it is proposed to include Chermside West from the existing Chermside. To ensure enrolments remain within quota it is proposed to transfer some 1,300 electors from Griffin and Murrumba Downs in Aspley to Murrumba and some 1700 electors to Sandgate.

The changes outlined above in relation to Mount Coot-tha will result in a redrawn Ashgrove based on well-developed suburbs of limited growth. While losing electors from The Gap to Mount Coot-tha, Ashgrove will gain 7862 electors from Brisbane Central (north of Enoggera Creek, including Newmarket, Windsor and The Grange), 3283 electors from Kedron (The Grange and Alderley), 2743 electors from Ferny Grove (Mitchelton) and 2273 electors from Everton (Enoggera).

This will enhance Ashgrove's character as well as eliminate a number of imprecise boundaries.

As a result of these changes some additional alterations are suggested to Everton and Ferny Grove. The principal addition to Everton is the inclusion of 3,869 electors from the Cashmere - Eatons Hill area of Kurwongbah. These areas are linked to Albany

RRC/5 34

Creek in the north of Everton by Eatons Crossing Road and South Pine Road and are a natural extension of Everton's northern boundary.

It is proposed that Ferny Grove takes 1,978 electors from Everton in the Grovely-Oxford Park area.

E. Brisbane to Sunshine Coast

This area has five electorates at present though on current enrolments it is entitled to 5.56 seats. It is proposed to use this surplus to boost numbers on the Sunshine Coast to allow for the creation of an additional seat in that area.

One of these seats - Redcliffe - is expected to have extremely limited growth. To bolster enrolments it is proposed to draw nearly 5000 electors from those parts of Murrumba located within the City of Redcliffe.

Murrumba's enrolments will be augmented by the inclusion of electors from Pine Rivers Shire presently included in Kallangur and Aspley. Electors from the localities of Murrumba Downs and Kallangur south of Narangba Road and Anzac Avenue will be transferred to Murrumba.

It is proposed to transfer additional electors in the north of Kallangur and Murrumba to Caboolture.

Minimal changes are proposed to Kurwongah with the addition of the Strathpine area from Aspley and the loss of the Eatons Hill - Cashmere area to Everton.

Caboolture is one of the fastest growing electorates in the State. As a result of this, and of the growth occurring to the south in Kallangur, it is no longer possible to retain the town of Caboolture entirely within the one electorate. Electors from the north of both Murrumba and Kallangur are proposed to be added to 19,640 electors living in the east of the existing electorate of Caboolture.

RRC S 34

The division of the town of Caboolture is in recognition of the fact that expanding enrolments and the expected rate of growth mean the area should be treated more as an urban community rather than as a rural - based seat. Just as it is no longer possible to retain all of Pine Rivers Shire in the one electorate so is it with Caboolture Shire.

F. Sunshine Coast

There are presently five electorates in the Sunshine Coast area, the fastest growing in the State. All are well above quota and are expected to continue growing at a rapid rate.

It is proposed to create a new seat - Glasshouse - extending from the western sections of Caboolture, including the southern section of the existing Nicklin (to the Caloundra - Maroochy Shire border) and parts of Caloundra and Mooloolah west of the Bruce Highway. This seat will fulfil the role played by the original Glasshouse after 1986 and Nicklin after 1992 in absorbing the hinterland to allow for the creation of a number of coastal-based seats.

These changes will enhance the character of both Caloundra and Mooloolah (to be renamed Mooloolaba) making them geographically oriented towards the coast and more reliant on the tourist industry than at present. This mirrors changes in the past 25 years on the Gold Coast and is a logical progression.

It is proposed the revised seat of Nicklin (to be renamed Yandina) will undergo significant changes. As a result of losing nearly 12,000 electors to the new seat of Glasshouse it will need to boost its enrolments from existing seats in the region. Some 4,200 electors are drawn from Mooloolah and Maroochydore which also assists in bringing both those seats within quota.

QRC/S 34

It is proposed to include 5914 electors from Noosa in the renamed Yandina electorate. The seat would extend from Coolum on the coast, through Yandina and include Nambour. It has similar characteristics to the existing Maroochydore in that it is neither strictly a coastal nor a hinterland seat. The Sunshine Coast region has had a number of seats of this type though, as development continues, they are expected to decrease.

Noosa loses electors to both Yandina and Gympie. In the latter case they are 1361 electors from areas along the Bruce Highway and will result in the enhancement of the character of both Noosa and Gympie.

G. Ipswich

The Ipswich area contains three seats and generally is an area of limited growth. Bundamba is the only seat exhibiting significant growth.

As indicated above it is proposed to include 4874 electors from the west of Inala in Bundamba. This will permit the transfer of 2183 electors from the Blackstone and Bundamba areas to Ipswich.

It is proposed to bring Ipswich West further within quota by adding 1049 electors from the Ipswich City portion of Lockyer. These electors are presently located south of the Bremer River and the main line west of Ipswich.

QKC/S 34

H. Southern Queensland

Minimal changes are proposed for this region which has seven electorates.

The proposed changes centre on the three Toowoomba-based seats of Toowoomba North, Toowoomba South and Cunningham. By boosting enrolments in Toowoomba North by drawing electors from Toowoomba South and replacing them with electors from Toowoomba City presently located in Cunningham the character of all three electorates will be enhanced.

It is also proposed to transfer 724 from the Cecil Plains area in Cunningham to Warrego. This ensures that Warrego is brought within quota with a minimal increase in its area.

I. Wide Bay - Burnett

There are six seats in this region and it is proposed to maintain this number. Only two seats are exhibiting significant growth - Burnett and Hervey Bay - while four are expected to grow at well below the State-wide average.

Rapid and continuing growth in Hervey Bay is expected to place this electorate well above the quota. As the 1991 redistribution removed significant rural areas to the neighbouring seat of Burnett there are few options available to resolve the present difficulties. Like so many communities Hervey Bay is becoming too large to be contained within the one electorate and there is a need to divide the local authority between two electorates.

However, to retain the coastal character of the seat around Hervey Bay itself it is proposed to transfer 2462 electors from the Howad and Torbanlea areas to Maryborough. An additional 983 electors from Isis Shire in the north of the electorate would also be transferred to Maryborough. Hervey Bay will remain an area of rapid growth but these changes will assist in bringing and retaining Maryborough within quota.

RRC S 34

A similar situation exists between Burnett and Bundaberrg. To boost Bundaberg's enrolment 3,861 electors from the Avoca area are proposed to be transferred to Bundaberg. This area is in the city of Bundaberg and this change will mean that the electorate of Bundaberg is composed solely of electors from that city.

To bolster enrolments in Callide it is proposed to transfer Perry Shire and the western and northern part of Kolan Shire to Callide. This will further reduce Burnett's enrolment.

To minimise the changes required to the electorate of Callide it is proposed to transfer 1649 electors from Wondai Shire in the existing Barambah to this seat.

Transfers between Gympie and Noosa have already been discussed.

J. Central Queensland

This area contains five existing electorates, only two of which - Keppel and Gladstone - are above quota.

The former seat is adjacent to Rockhampton which is 14.8 percent below quota. To bring both seats within quota and to provide for future population changes it is proposed to transfer 5,753 electors from Keppel to Rockhampton. All these electors reside within the City of Rockhampton and these changes would enhance the character of both seats - Rockhampton having its focus on the City of the same name and Keppel being centered on the coastal communities.

Fitzroy is below quota. To increase enrolments it is proposed to add 1,280 electors from Mirani (parts of Livingstone and Broadsound Shires) in the north.

QRCS 34

Callide is well below quota. It is the Liberal Party's intention that it be brought within quota with a minimum increase in area, particularly without resorting to the provisions of section 45(1)(b) of the Act relating to large electorates. Consequently, it is proposed to draw additional electors from the neighbouring seats of Barambah, Burnett, Gladstone and Fitzroy. These changes will ensure the electorate retains its character as an inland rural seat based on a number of smaller communities.

K. North Queensland

There are twelve seats located in this region centred on the major cities of Cairns, Townsville and Mackay.

It is proposed to alter the boundaries in four of the five seats around Cairns. It is suggested that 2,198 electors from the Kuranda area be transferred from Barron River to Tablelands. This would ensure that the bulk of the Mareeba Shire (of which Kuranda is a part) would be located in the electorate of Tablelands. At the same time it should be noted that Kuranda, which is a separate community from Cairns and the northern beach localities, was added to Barron River in 1991.

To compensate for this loss it is proposed to transfer from Cairns 1,995 electors located in the Redlynch area. This area is presently located in the north-west of Cairns and separate from the bulk of the seat. Its inclusion in Barron River would be a natural change.

To increase enrolments in Cairns and to reduce enrolments in the more rapidly developing Mulgrave it is proposed to transfer 3,440 electors along the Bruce Highway from Mulgrave to Cairns.

QRC/S 34.

There are four seats located in the Townsville region with only one of these -Thuringowa - expecting to undergo significant growth. Consequently, it is proposed to divide the area around Kirwan between Townsville (3380 electors and Mundingurra (1686 electors), reducing Thuringowa enrolments below quota. It is proposed to bolster Mundingurra's enrolments further by including those parts of Burdekin south of Ross River (3,242 electors). This is the Anandale area. It is totally urban in character and is part of the city of Townsville. It is more appropriate that this area be included in an urban area rather than a rural seat based on Home Hill and Ayr.

No changes are proposed to Mackay or Whitsunday and only minor changes to Mirani as discussed above.

L. Seats Above 100,000 sq.km

All five seats are below quota. It is submitted that any changes to bring these seats up to quota should involve a minimum increase in area. Consequently, no change is proposed for Gregory and only a minor change to Warrego.

To overcome the decline in enrolments in Mount Isa it is proposed to add 2,198 electors from the Carpentaria Shire presently located in Cook. This will result in a reduction in Cook's area as well as having no adverse impact on enrolments in Charters Towers, the only other source from which electors could be added to Mount Isa.

The fact that Charters Towers has lost no electors means that its enrolment can be increased by the addition of 1,021 electors from the Nebo Shire in Mirani. The increase in area is kept to a minimum.

It is proposed Cook makes up enrolments from parts of Tablelands. Although Cook will remain at the lower end of the permissible quota, any further increases would impinge on surrounding electorates forcing them out of quota.

QRC/S 34

NAMING OF SEATS

(a) New Seats

It is proposed that two new seats be created in the rapidly growing areas of the Gold Coast and the Sunshine Coast.

With the town of Nerang to be included in a seat drawn from the existing seats of Albert, Nerang, Southport and Broadwater, it is appropriate that the seat retain the name Nerang. It should also be noted that the largest number of electors in the proposed seat - 10704 or 48 percent of the total - come from the existing Nerang.

It is suggested that the new seat extending southwards from Nerang be named • Mudgeeraba. This locality is the principal urban area within the proposed seat and is a widely recognised part of the Gold Coast hinterland.

The proposed new seat in the Sunshine Coast region is drawn from four existing seats - Nicklin (44.6 percent of proposed enrolments), Caboolture (33.9 percent) Mooloolah (8.9 percent) and Caloundra (7.7 percent). With the existing Nicklin being divided between a number of proposed seats it would be inappropriate to apply that name to this seat. It is proposed to name the seat **Glasshouse**. The Glasshouse Mountains are contained within the proposed boundaries.

A seat bearing the same name and covering much of the same area existed between 1986 and 1992 when it was abolished and subsumed in Nicklin, Caboolture and Caloundra.

This is an acknowledged geographic name closely associated with the area concerned.

QRC/S 34

B. Proposed Name Changes

Proposed boundary changes require a number of name changes to reflect more accurately the composition of revised seats. Where appropriate an effort has been made to revive historical names that disappeared in previous redistributions. The following changes are suggested.

(i) Archerfield to Calamvale

The removal of much of the existing Archerfield to Inala, Sunnybank and Yeronga and the inclusion of the suburb of Archerfield in the revised seat of Yeronga necessitates a change of name. Calamvale is located in the centre of the proposed seat.

(ii) Kedron to Stafford

With the inclusion of nearly 10,000 electors from the abolished Chermside (just under 50 percent of Chermside's enrolment) in this seat and the loss of approximately 3,000 electors to Ashgrove, the name Kedron is less relevant. It is proposed to revive the name Stafford, an electorate which existed between 1972 and 1992 and covered much of the same area. Upon its abolition in 1992 the then Stafford was absorbed mainly by Chermside and Kedron.

(iii) Merrimac to Robina

The inclusion of the western portions of the existing Merrimac in the proposed Mudgeeraba makes the retention of this name inappropriate. Robina more accurately reflects the changing nature of the electorate and is the centre of the growth occurring in this part of the Gold Coast.

RRC/S 34

(iv) Mooloolah to Mooloolaba

It is proposed to remove from Mooloolah that part of the electorate to the west of the Bruce Highway. This would entail the removal of the town of Mooloolah itself. While it is acknowledged that the name of this seat owes as much to the Mooloolah River, the fact that this river traverses a number of seats makes its use as a means of electoral identification less than adequate. It should be noted that the name Mooloolaba more accurately reflects the coastal nature of the proposed seat.

(v) Mount Gravatt to Holland Park

This proposed seat is composed of electors from three existing seats - Mount Gravatt (50.2 percent), Greenslopes (41.9 percent) and Mansfield (7.9 percent). With the abolition of Greenslopes and the removal of 7,853 of Mount Gravatt's existing 20,968 electors to Sunnybank the name Mount Gravatt is less relevant. It is proposed to name the seat Holland Park, a suburb located at the geographic heart of the new seat.

It is acknowledged that a Brisbane City Council ward bears this name at present. Any change of name resulting from the redistribution of ward boundaries presently being undertaken would make Holland Park appropriate for the State seat covering this area. No such change would exclude Holland Park as an alternative. In these circumstances Mount Gravatt would remain the most appropriate name.

(vi) Nicklin to Yandina

The existing seat of Nicklin has undergone extensive change. Principally, it has been divided between Glasshouse and this seat. Without any geographic connection to any particular part of the seat it is unclear whether the name should be applied to the northern or southern seat.

The Electoral and Administrative Review Commission discussed the issue of the name of seats in its 1991 Report.

QRC/S 34

It stated :

"The Commission had regard to what appeared to have been past practice in the State, which was to use geographical or place names, and noted that this had been departed from only once, and that quite recently when a new electoral district was named after a recent Premier of the State, the late Sir Francis Nicklin

"The Commission was unable to detect any substantial demand for a change of policy in Queensland, and subject to objections, considers that continuation of the policy of using place names would assist recognition for a substantially altered electoral map."

It is submitted that the radical change to Nicklin's boundaries warrants a change of name. The proposed electorate is drawn from the existing electorates of Nicklin (62 percent), Noosa (22.3 percent), Maroochydore (10.2 percent) and Mooloolah (5.6 percent) making the retention of the name Nicklin less appropriate.

This redistribution provides an opportunity to reaffirm the longstanding policy on the naming of electorates as well as providing a greater degree of geographic certainty.

It is acknowledged that Nambour is the single largest centre within the proposed electorate and that, under other circumstances, would warrant being taken as the electorate's name. However, the nature of the seat, the fact that it extends from the coast well into the hinterland and the fact that Nambour is located at its southern extremity makes an alternative name more appropriate.

Yandina is located at the centre of the proposed electorate. It constitutes a link between Nambour and the coastal centre of Coolum and reflects the positioning of the seat within the Sunshine Coast.

QRC/S 34

RRC S 34

•

APPENDIX 1

Proposed Electoral Districts, Enrolments and Enrolment Predictions

QLD ELECTORAL REDISTRIBUTION

libs1	Current ((12/10/98)	Predicted	(01/01/00)
1. Albert	23438 -1121	-4.6%	35670 +7286	+25.7%*
3. Ashgrove	26545 +1986	+8.1%	26114 -2270	-8.0%
4. Aspley	25360 +801	+3.3%	.29034 +650	+2.3%
5. Barambah	22157 -2402	-9.8%	23537 -4847	-17.1%*
6. Barron River	23297 -1262	-5.1%	28610 +226	+0.8%
7. Beaudesert	26316 +1757	+7.2%	33863 +5479	+19.3%*
8. Brisbane Central	26688 +2129	+8.7%	24445 -3939	-13.9%*
9. Broadwater	24763 +204	+0.8%	26523 -1861	-6.6%
10. Bulimba	26827 +2268	+9.2%	27114 -1270	-4.5%
11. Bundaberg	25510 +951	+3.9%	27713 -671	-2.4%
12. Bundamba 🕅	26172 +1613	+6.6%	33294 +4910	+17.3%*
13. Burdekin	22475 -2084	-8.5%	24133 -4251	-15.0%*
14. Burleigh	25758 +1199	+4.9%	28607 +223	+0.8%
<u>15. Burnett</u>	25528 +969	+3.9%	33013 +4629	+16.3%*
16. Caboolture	23687 -872	-3.6%	32887 +4503	+15.9%*
17. Cairns	23555 -1004	-4.1%	26897 -1487	-5.2%
2. Calamvale	25906 +1347	+5.5%	41836 +13452	+47.4%*
18. Callide	22142 -2417	-9.8%	23324 -5060	-17.8%*
19. Caloundra	24922 +363	+1.5%	32877 +4493	+15.8%*
20. Capalaba	26993 +2434	+9.9%	32654 +4270	+15.0%*
21. Charters Towers [+4462]	17985 -2112	-8.6%	17671 -6251	-22.0%*
22. Chatsworth	26733 +2174	+8.9%	28630 +246	+0.9%
24. Clayfield	26106 +1547	+6.3%	25298 -3086	-10.9%*
25. Cleveland	23235 -1324	-5.4%	30543 +2159	+7.6%
26. Cook [+5028]	17218 -2313	-9.4%	20664 -2692	-9.5%
27. Crows Nest	25915 +1356	+5.5%	30208 +1824	+6.4%
28. Cunningham	23963 -596	-2.4%	26786 -1598	-5.6%
29. Currumbin	23310 -1249	-5.1%	27488 -896	-3.2%
30. Everton	24980 +421	+1.7%	31207 +2823	+9.9%
31. Ferny Grove	25904 +1345	+5.5%	29835 +1451	+5.1%
32. Fitzroy	22422 -2137	-8.7%	23739 -4645	
33. Gladstone	24924 +365	+1.5%	29886 +1502	+5.3%
23. Glasshouse	26634 +2075	+8.4%	34567 +6183	+21.8%*
35. Gregory [+6838]	16059 -1662	-6.8%	16792 -4754	-16.7%*
36. Gympie	26579 +2020	+8.2%	30975 +2591	+9.1%
37. Hervey Bay	24574 +15	+0.1%	32835 +4451	+15.7%*
38. Hinchinbrook	23419 -1140	-4.6%	25535 -2849	-10.0%*
59. Holland Park	26117 +1558	+6.3%	25461 -2923	-10.3%*
39. Inala	26535 +1976	+8.0%	28335 -49	-0.2%
40. Indooroopilly	25186 +627	+2.6%	25817 -2567	-9.0%
41. Ipswich	25122 +563	+2.3%	27344 -1040	-3.7%
42. Ipswich West	26236 +1677	+6.8%	30642 +2258	+8.0%
43. Kallangur	25137 +578	+2.4%	34311 +5927	+20.9%*
45. Keppel	22751 -1808	-7.4%	28962 +578	+2.0%
46. Kurwongbah	25685 +1126	+4.6%	27129 -1255	-4.4%
17. Lockyer	26908 +2349	+9.6%	32197 +3813	+13.4%*
48. Logan	26642 +2083	+8.5%	34145 +5761	+13.4%
19. Lytton	26489 +1930	+7.9%	27923 -461	
50. Mackay	22199 -2360	-9.6%	23046 -5338	-1.6%
51. Mansfield	26521 +1962	+8.0%	•	-18.8%*
52. Maroochydore	23348 -1211	in the second second second second second second second second second second second second second second second	· · · · · · · · · · · · · · · · · · ·	+8.1%
53. Maryborough	25135 +576	-4.9%	30133 +1749	+6.2%
DAMS: libs1	Thu Nov 12 16:02:12 100	+2.3%	27869 -515	-1.8%

QLD ELECTORAL REDISTRIBUTION

libs1	(Current ((12/10/98)	Pi	redicted	(01/01/00)
55. Mirani	25036	+477	+1.9%		+1951	+6.9%
56. Moggill	25015	+456	+1.9%		+2771	+9.8%
57. Mooloolaba	25744	+1185	+4.8%	a second se	+4432	+15.6%*
58. Mount Coot-tha	26060	+1501	+6.1%	27518	-866	-3.1%
60. Mount Isa [+5221]	17488	-1850	-7.5%	17885	-5278	-18.6%*
61. Mount Ommaney	23488	-1071	-4.4%	26291		-7.4%
65. Mudgeeraba	22925	-1634	-6.7%	30799	+2415	+8.5%
62. Mulgrave	22462	-2097	-8.5%	29154	+770	+2.7%
63. Mundingburra	26977	+2418	+9.8%	28602	+218	+0.8%
64. Murrumba	25725	+1166	+4.7%	34951		+23.1%*
34. Nerang	22251	-2308	-9.4%		+4312	+15.2%*
67. Noosa	24752	+193	+0.8%	32595	+4211	+14.8%*
68. Nudgee	26611	+2052	+8.4%	26982	-1402	-4.9%
69. Redcliffe	26386	+1827	+7.4%	26778	-1606	-5.7%
70. Redlands	23762	-797	-3.2%	32637		
54. Robina	22805	-1754	-7.1%	24704		-13.0%*
71. Rockhampton	26674	+2115	+8.6%	27139	-1245	-4.4%
72. Sandgate	26437	+1878	+7.6%	29774		+4.9%
73. South Brisbane	26733	+2174	+8.9%	24863	-3521	-12.4%*
74. Southport	25616	+1057	+4.3%	27785		-2.1%
75. Springwood	26341	+1782	+7.3%	28817	+433	+1.5%
44. Stafford	26893	+2334	+9.5%	25714	-2670	-9.4%
76. Sunnybank	26544	+1985	+8.1%	28474	+90	+0.3%
77. Surfers Paradise	23242	-1317	-5.4%	25143	-3241	-11.4%*
78. Tablelands	24096	-463	-1.9%	26742	-1642	-5.8%
79. Thuringowa	23693	-866	-3.5%	33379	+4995	+17.6%*
80. Toowoomba North	22815	-1744	-7.1%	23666	-4718	-16.6%*
81. Toowoomba South	23079	-1480	-6.0%	23864	-4520	-15.9%*
82. Townsville	26785	+2226	+9.1%	29594	+1210	+4.3%
83. Warrego [+6814]	15426	-2319	-9.4%	15691	-5879	-20.7%*
84. Warwick		-2099	-8.5%			
85. Waterford	o (0 m o	+2313				+10.6%*
86. Western Downs	22364	-2195	-8.9%	22806	-5578	-19.7%*
87. Whitsunday	24868	+309		30421		
88. Woodridge	26184	+1625	+6.6%	29398	+1014	+3.6%
66. Yandina	26561	+2002	+8.2%	37446	+9062	+31.9%*
89. Yeronga	26573	+2014	+8.2%		-2584	-9.1%
Total	2185753	(89.0) Quotas)	2526217	(89.	0 Quotas)
Lower Limit	22103	-2456	-10.0%	25546	-2838	-10.0%
Quota	A (FFA		, 2010/0	28384		10.070
Upper Limit	and the second second second second second second second second second second second second second second second	+2456	+10.0%		+2838	+10.0%

RKC/S 34

RKC/S 34

APPENDIX 2

Detailed Summary of Proposed Electoral Districts

How Constituted	Number of Electors 12/10/98	Predicted Number of Electors 01/01/00
	•	
From the existing District of Albert:		
Part City of Gold Coast	22466	34257
Part Beaudesert	972	1413
(T - (-)		
Total	23438	35670
NOTE: Parts of the existing District of Alber	······································	
	······································	
NOTE: Parts of the existing District of Alber	······································	7S:
NOTE: Parts of the existing District of Alber To the proposed District of Nerang:	rt are transferred as follow	
NOTE: Parts of the existing District of Alber To the proposed District of Nerang: Part City of Gold Coast	rt are transferred as follow 7801	7s: 13370

RRC/S 34

PROPOSED DISTRICT 3 - ASHGROVE

How Constituted	Number of Electors 12/10/98	Predicted Number of Electors 01/01/00
From the existing District of Ashgrove: Part City of Brisbane	• 10384	10353
From the existing District of Brisbane Central: Part City of Brisbane	7862	7447
From the existing District of Kedron: Part City of Brisbane	3283	3212
From the existing District of Ferny Grove: Part City of Brisbane	2743	2814
From the existing District of Everton: Part City of Brisbane	2273	2288
Total	26545	26114

NOTE: Parts of the existing District of Ashgrove are transferred as follows:

To the proposed District of Mount Coot-tha:		
Part City of Brisbane	12056	13819

QRC/S 34

How Constituted	Number of Electors 12/10/98	Predicted Number of Electors 01/01/00
From the existing District of Aspley: Part City of Brisbane	, 21310	25010
From the existing District of Chermside: Part City of Brisbane	4050	4024
Total	25360	29034
NOTE: Parts of the existing District of Aspley are To the proposed District of Kurwongbah: Part Pine Rivers	transferred as follow 2954	ws: 2810
To the proposed District of Murrumba: Part Pine Rivers	. 1374	2285
To the proposed District of Sandgate: Part City of Brisbane	1753	1807

PROPOSED DISTRICT 4 - ASPLEY

&RC/S 34

ţ

How Constituted	Number of Electors 12/10/98	Predicted Number of Electors 01/01/00
Even the evictive District of D	(
From the existing District of Barambah:		
Kingaroy	7567	7975
Nanango	5217	5657
Murgon	2780	2794
Kilkivan	2166	2350
Kilcoy	2081	2289
Part Wondai	1118	1149
Rosalie	851	950
Esk	377	373
Total	22157	23537

PROPOSED DISTRICT 5 - BARAMBAH

The following Local Government Areas are wholly contained within the proposed District of Barambah:

Kilcoy Kilkivan Kingaroy Murgon	2081 2166 7567 2780	2289 2350 7975 2794
0	2780	2794
Nanango	5217	5657

NOTE: Parts of the existing District of Barambah are transferred as follows:

To the proposed District of Callide: Part Wondai

QRC/S 34

1741

1649

How Constituted	Number of Electors 12/10/98	Predicted Number of Electors 01/01/00
From the existing District of Barron River: City of Cairns	. 21302	25596
From the existing District of Cairns: Part City of Cairns	1995	3014
Total	23297	28610

PROPOSED DISTRICT 6 - BARRON RIVER

NOTE: Parts of the existing District of Barron River are transferred as follows:

To the proposed District of Tablelands:		
Mareeba	2198	2470

.

' &Rc/s 34

PROPOSED DISTRICT 7 - BEAUDESERT		
How Constituted	Number of Electors 12/10/98	Predicted Number of Electors 01/01/00
All of the existing District of Beaudesert	26316	33863
Total	26316	33863

QRC/S 34

Thu Nov 12 15:53:17 1998

1 of 1

* * *

How Constituted	Number of Electors 12/10/98	Predicted Numbe of Electors 01/01/00
From the existing District of Brisbane Central: Part City of Brisbane	16119	14370
From the existing District of Mount Coot-tha: Part City of Brisbane	10569	10075
Total	26688	24445

PROPOSED DISTRICT 8 - BRISBANE CENTRAL

NOTE: Parts of the existing District of Brisbane Central are transferred as follows:

To the proposed District of Ashgrove:		
Part City of Brisbane	7862	7447

BRC/S 34

PROPOSED DISTRICT 9 - BROADWATER

How Constituted	Number of Electors 12/10/98	Predicted Number of Electors 01/01/00
From the existing District of Broadwater: Part City of Gold Coast	24763	26523
Total	24763	26523

To the proposed District of Nerang:		
Part City of Gold Coast	1191	1676

• •

.

, GRC/S 34

.

How Constituted	Number of Electors 12/10/98	Predicted Number of Electors 01/01/00
All of the existing District of Bulimba	23691	24045
From the existing District of Chatsworth: Part City of Brisbane	1582	1554
From the existing District of Greenslopes: Part City of Brisbane	1554	1515
Total	26827	27114

.

PROPOSED DISTRICT 10 - BULIMBA

QRC/5 34

1

How Constituted	Number of Electors 12/10/98	Predicted Number of Electors 01/01/00
All of the existing District of Bundaberg	21649	23027
From the existing District of Burnett: Part City of Bundaberg	3861	4686
Total	25510	27713

PROPOSED DISTRICT 11 - BUNDABERG

RRC/S 34

How Constituted	Number of Electors 12/10/98	Predicted Number of Electors 01/01/00
From the existing District of Bundamba: Part City of Ipswich	، 21298	27246
From the existing District of Inala:		
Part City of Ipswich City of Logan	4874 0	6048 0
Total	26172	33294

PROPOSED DISTRICT 12 - BUNDAMBA

NOTE: Parts of the existing District of Bundamba are transferred as follows:

To the proposed District of Ipswich:		
Part City of Ipswich	2183	2604

RRC/S 34

PROPOSED DISTRICT 13 - BURDEKIN

How Constituted	Number of Electors 12/10/98	Predicted Number of Electors 01/01/00
From the existing District of Boundality	4	· · · · · · · · · · · · · · · · · · ·
From the existing District of Burdekin: Burdekin	1000	10000
	12787	13023
Part City of Townsville	9245	10649
Dalrymple	254	270
Bowen	189	191
City of Thuringowa	0	0
Total	22475	24133
The following Local Government Areas are wholly within the proposed District of Burdekin:	contained	
Burdekin	12787	13023
NOTE: Parts of the existing District of Burdekin are	e transferred as foll	lows:
To the proposed District of Mundingburra: Part City of Townsville	3242	4135

QRC/S 34

How Constituted	Number of Electors 12/10/98	Predicted Number of Electors 01/01/00
All of the existing District of Burleigh	23568	26218
From the existing District of Currumbin: Part City of Gold Coast	2190	2389
Total	25758	28607

PROPOSED DISTRICT 14 BIRIFICH

RRC/S 34

EDAMS: libs1

How Constituted	Number of Electors 12/10/98	Predicted Numbe of Electors 01/01/00
From the existing District of Burnett:	•	
Burnett	14453	19148
Part City of Bundaberg	3749	4605
Miriam Vale	2614	3506
Isis	2907	3468
Part Kolan	1805	2286
Calliope	0	0
	25528	33013
The following Local Government Areas are who		33013 19148 3506
	lly contained 14453 . 2614	19148 3506
The following Local Government Areas are who within the proposed District of Burnett: Burnett Miriam Vale	lly contained 14453 . 2614	19148 3506
The following Local Government Areas are who within the proposed District of Burnett: Burnett Miriam Vale NOTE: Parts of the existing District of Burnett ar To the proposed District of Bundaberg: Part City of Bundaberg	lly contained 14453 2614 e transferred as follow	19148 3506 ws:
The following Local Government Areas are who within the proposed District of Burnett: Burnett Miriam Vale NOTE: Parts of the existing District of Burnett ar To the proposed District of Bundaberg:	lly contained 14453 2614 e transferred as follow	19148 3506 ws:

DIDNETT

. RRC/S 34

How Constituted	Number of Electors 12/10/98	Predicted Number of Electors 01/01/00
	4	
From the existing District of Caboolture:		
Part Caboolture	19623	27202
Part City of Caloundra	17	17
From the existing District of Kallangur:		
Part Caboolture	2768	3521
From the existing District of Murrumba:		
Part Caboolture	1279	2147 `
Total	23687	32887

PROPOSED DISTRICT 16 - CABOOLTURE

NOTE: Parts of the existing District of Caboolture are transferred as follows:

To the proposed District of Glasshouse:	,	
Part Caboolture	9997	12709
Part City of Caloundra	353	485

RRC/S 34

PROPOSED DISTRICT 17 - CAIRNS

How Constituted	Number of Electors 12/10/98	Predicted Number of Electors 01/01/00
From the existing District of Cairns: Part City of Cairns	20115	23261
From the existing District of Mulgrave: Part City of Cairns	3440	3636
Total	23555	26897

NOTE: Parts of the existing District of Cairns are transferred as follows:

To the proposed District of Barron River:		
Part City of Cairns	1995	3014

RRc/5 34

÷.

How Constituted	Number of Electors 12/10/98	Predicted Number of Electors 01/01/00
	· · ·	
From the existing District of Archerfield:		
Part City of Brisbane	14616	26974
City of Logan	1430	1755
From the existing District of Sunnybank:		
Part City of Brisbane	9456	12029
Part City of Logan	121	122
From the existing District of Inala:		
Part City of Brisbane	283	956
Total	25906	41836

.

PROPOSED DISTRICT 2 - CALAMVALE

QRC/S 34

PROPOSED DISTRICT 18 - CALLIDE

How Constituted	Number of Electors 12/10/98	Predicted Number of Electors 01/01/00
		01/01/00
All of the existing District of Callide	18733	19261
From the existing District of Barambah:		
Part Wondai	1649	1741
From the existing District of Burnett:		
Part Kolan	818	1328
Perry	261	265
From the existing District of Gladstone:		
Part Calliope	594	636
From the existing District of Fitzroy:		
Part Duaringa	87	93
Total	22142	23324
The following Local Government Areas are who within the proposed District of Callide:	lly contained	•
Banana	8859	8984
Biggenden	1133	1177
Eidsvold	654	599
Gayndah	1917	1957
Monto	1986	1910
Mundubbera	1525	1655
Perry	261	265
Taroam	1010	04.40

RRC/5 34

1949

2140

Taroom

How Constituted	Number of Electors 12/10/98	Predicted Number of Electors 01/01/00
From the existing District of Caloundra: Part City of Caloundra	24922	32877
Total	24922	32877
NOTE: Parts of the existing District of Caloundr	a are transferred as fo	ollows:
To the proposed District of Glasshouse: Part City of Caloundra	2039	2795

. Rc/s 34

.

1 of 1

PROPOSED DISTRICT 20 - CAPALABA

How Constituted	Number of Electors 12/10/98	Predicted Number of Electors 01/01/00
All of the existing District of Capalaba	23339	27274
From the existing District of Cleveland: Part Redland	3654	5380
Total	26993	32654

GRC./5 34.

How Constituted	Number of Electors 12/10/98	Predicted Number of Electors 01/01/00
All of the existing District of Charters Towers	16964	16673
From the existing District of Mirani: Part Nebo	1021	998
Additional Large District Number	4462	4462
Total	22447	22133

PROPOSED DISTRICT 21 - CHARTERS TOWERS

The following Local Government Areas are wholly contained within the proposed District of Charters Towers:

Belyando	6397	6521
City of Charters Towers	5038	4842
Flinders	1420	1277
McKinlay	633	557
Richmond	662	655

QRC/S 34

How Constituted	Number of Electors 12/10/98	Predicted Number of Electors 01/01/00
From the existing District of Chatsworth: Part City of Brisbane	22060	24129
From the existing District of Greenslopes: Part City of Brisbane	4673	4501
Total	26733	28630
NOTE: Parts of the existing District of Chatsworth	n are transferred as f	ollows:
To the proposed District of Lytton: Part City of Brisbane	2934	3741

PROPOSED DISTRICT 22 - CHATSWORTH

QRC/S 34

How Constituted	Number of Electors 12/10/98	Predicted Number of Electors 01/01/00
All of the existing District of Clayfield	21929	21353
From the existing District of Chermside: Part City of Brisbane	3372	3197
From the existing District of Nudgee: Part City of Brisbane	805	748
Total	26106	25298

PROPOSED DISTRICT 24 - CLAYFIELD

QRC/S 34

.

How Constituted	Number of Electors 12/10/98	Predicted Number of Electors 01/01/00
From the existing District of Cook:		
Douglas	5681	7448
Torres	5048	5821
Cook	4344	5100
Aurukun	653	723
Etheridge	576	528
Croydon	176	199
City of Cairns	42	74
Mareeba	49	58
From the existing District of Tablelands:		
Part Mareeba	596	659
Part Herberton	53	54
Additional Large District Number	. 5028	5028
Total	22246	25692
The following Local Government Areas are who within the proposed District of Cook:	lly contained	
Aurukun	653	723
Cook	4344	5100
Croydon	176	199
Douglas	5681	7448
Etheridge	576	528
Torres	5048	5821
NOTE: Parts of the existing District of Cook are	transferred as follow	s:
To the proposed District of Mount Isa:	۲	
Carpentaria	2198	2314

PROPOSED DISTRICT 26 - COOK

GRC/S 34

PROPOSED DISTRICT 27 - CROWS NES	ST	
How Constituted	Number of Electors 12/10/98	Predicted Number of Electors 01/01/00
All of the existing District of Crows Nest	25915	30208
Total	25915	30208
The following Local Government Areas are wholly within the proposed District of Crows Nest: Crow's Nest	y contained 6159	7827

QRC-13 34

.

.

How Constituted	Number of Electors	Predicted Numbe of Electors
	12/10/98	01/01/00
From the existing District of Cunningham:	,	
Part City of Toowoomba	10887	12250
Cambooya	2847	3881
Goondiwindi	3035	3135
Part Pittsworth	2762	2919
Clifton	1690	1741
Part Millmerran	1433	1741 1487
Waggamba	880	912
Jondaryan	429	461
	427	401
	23963	26786
Total The following Local Government Areas are wholl within the proposed District of Cunningham:		26786
The following Local Government Areas are wholl within the proposed District of Cunningham: Cambooya		<u>26786</u> 3881
The following Local Government Areas are wholl within the proposed District of Cunningham: Cambooya Clifton	y contained	
The following Local Government Areas are wholl within the proposed District of Cunningham: Cambooya	y contained 2847	3881
The following Local Government Areas are wholl within the proposed District of Cunningham: Cambooya Clifton	y contained 2847 1690 3035	3881 1741 3135
The following Local Government Areas are wholl within the proposed District of Cunningham: Cambooya Clifton Goondiwindi NOTE: Parts of the existing District of Cunningha To the proposed District of Toowoomba South:	y contained	3881 1741 3135 follows:
The following Local Government Areas are wholl within the proposed District of Cunningham: Cambooya Clifton Goondiwindi NOTE: Parts of the existing District of Cunningha	y contained 2847 1690 3035	3881 1741 3135
The following Local Government Areas are wholl within the proposed District of Cunningham: Cambooya Clifton Goondiwindi NOTE: Parts of the existing District of Cunningha To the proposed District of Toowoomba South: Part City of Toowoomba	y contained	3881 1741 3135 follows:
The following Local Government Areas are wholl within the proposed District of Cunningham: Cambooya Clifton Goondiwindi NOTE: Parts of the existing District of Cunningha To the proposed District of Toowoomba South:	y contained	3881 1741 3135 follows:

PROPOSED DISTRICT 28 - CUNNINGHAM

. QRC SY

How Constituted	Number of Electors 12/10/98	Predicted Number of Electors 01/01/00
From the existing District of Currumbin: Part City of Gold Coast	23310	27488
Total	23310	27488
NOTE: Parts of the existing District of Currumb	in are transferred as f	ollows:
To the proposed District of Burleigh: Part City of Gold Coast	2190	2389

,

٠

PROPOSED DISTRICT 29 - CURRUMBIN

, QRE/S 34

.

.

.

•

PROPOSED DISTRICT 30 - EVERTON	
--------------------------------	--

How Constituted	Number of Electors 12/10/98	Predicted Number of Electors 01/01/00
From the existing District of Everton:	ł	
Pine Rivers	12450	15259
Part City of Brisbane	8171	9575
From the existing District of Kurwongbah:		
Part Pine Rivers	3856	5795
From the existing District of Ferny Grove:		
Part Pine Rivers	503	578
Total	24980	31207
NOTE: Parts of the existing District of Everton are	e transferred as follo	ws:
To the proposed District of Ashgrove:		
Part City of Brisbane	2273	2288
To the proposed District of Ferny Grove:		
Part City of Brisbane	1978	1913

RC/S 34

How Constituted	Number of	Predicted Number
	Electors	of Electors
	12/10/98	01/01/00
From the existing District of Ferny Grove:	•	
Part Pine Rivers	15787	18159
Part City of Brisbane	8139	9763
From the existing District of Everton:		
Part City of Brisbane	1978	1913
Total	25904	29835
NOTE: Parts of the existing District of Ferny	trove are transferred as	follows
NOTE: Parts of the existing District of Ferny	Grove are transferred as	follows:
To the proposed District of Ashgrove:	Grove are transferred as	follows:
	Grove are transferred as 2743	follows: 2814

PROPOSED DISTRICT 31 - FERNY GROVE

RRC/S 34

.

How Constituted	Number of Electors 12/10/98	Predicted Number of Electors 01/01/00
From the existing District of Fitzroy:	•	
Fitzroy	6287	7543
Part Duaringa	4514	4544
City of Rockhampton	3705	3776
Broadsound	3515	3448
Mount Morgan	2111	1971
Peak Downs	1010	1068
Calliope	0	0
From the existing District of Mirani:		
Part Livingstone	600	703
Part Broadsound	680	686
Total	22422	23739
The following Local Government Areas are who within the proposed District of Fitzroy:	olly contained	
Mount Morgan	2111	1971
NOTE: Parts of the existing District of Fitzroy a	re transferred as follo	ws:
To the proposed District of Callide:		
Part Duaringa	87	93

PROPOSED DISTRICT 32 - FITZROY

RRC/S 34

EDAMS: libs1

How Constituted	Number of Electors 12/10/98	Predicted Numbe of Electors 01/01/00
From the existing District of Gladstone:	•	
City of Gladstone	16776	19334
Part Calliope	8148	10552
Total	24924	29886
Total The following Local Government Areas are who within the proposed District of Gladstone:		29886
The following Local Government Areas are who		29886 19334
The following Local Government Areas are who within the proposed District of Gladstone:	lly contained 16776	19334

PROPOSED DISTRICT 33 - GLADSTONE

QRC/S 34

How Constituted	Number of Electors 12/10/98	Predicted Number of Electors 01/01/00
		01/01/00
From the existing District of Nicklin:	4	
City of Caloundra	9134	12039
Caboolture	2735	3421
From the existing District of Caboolture:		
Part Caboolture	9997	12709
Part City of Caloundra	353	485
From the existing District of Mooloolah:		
Part City of Caloundra	2376	3118
From the existing District of Caloundra:		
Part City of Caloundra	2039	2795
Total	26634	34567

PROPOSED DISTRICT 23 - GLASSHOUSE

QRC/S 34

PROPOSED DISTRICT 35 - GREGORY

How Constituted	Number of Electors 12/10/98	Predicted Number of Electors 01/01/00
All of the existing District of Gregory	16059 '	16792
Additional Large District Number	6838	6838
Total	22897	23630

The following Local Government Areas are wholly contained within the proposed District of Gregory:

Aramac	566	534
Barcaldine	1131	1146
Barcoo	276	284
Blackall	1242	1138
Diamantina	173	191
Emerald	7195	8307
Ilfracombe	. 203	207
Isisford	200	189
Jericho	699	633
Longreach	2391	2429
Winton	1038	994

. RRC/S 34

How Constituted	Number of Electors 12/10/98	Predicted Number of Electors 01/01/00
All of the existing District of Gympie	24660 '	28085
From the existing District of Noosa:		
Part Noosa	382	913
Part Maroochy	414	645
From the existing District of Nicklin: Part Maroochy	558	717
From the existing District of Maroochydore: Part Maroochy	565	615
Total	26579	30975
The following Local Government Areas are wholly within the proposed District of Gympie:	contained	
Cooloola	21054	23609

PROPOSED DISTRICT 36 - GYMPIE

QRC. 15 34

How Constituted	Number of Electors 12/10/98	Predicted Number of Electors 01/01/00
All of the existing District of Hinchinbrook	23419	25535
Total	23419	25535
The following Local Government Areas are wholly within the proposed District of Hinchinbrook:	y contained	
Cardwell	5749	7076

.

•

PROPOSED DISTRICT 38 - HINCHINBROOK

QRC/S 34

.

How Constituted	Number of Electors 12/10/98	Predicted Number of Electors 01/01/00
From the existing District of Mount Gravatt: Part City of Brisbane	, 13114	12651
From the existing District of Greenslopes: Part City of Brisbane	10946	10758
From the existing District of Mansfield: Part City of Brisbane	2057	2052
Total	26117	25461

PROPOSED DISTRICT 59 - HOLLAND PARK

QRC/S 34

How Constituted	Number of Electors 12/10/98	Predicted Number of Electors 01/01/00
From the ovision of District of Inclas	•	
From the existing District of Inala: Part City of Brisbane	16702	18472
Part City of Ipswich	0	18472
From the existing District of Archerfield:		
Part City of Brisbane	7423	7352
From the existing District of Mount Ommaney:		
Part City of Brisbane	2410	2511
Total	26535	28335
NOTE: Parts of the existing District of Inala are trans	sferred as follows	:
To the proposed District of Bundamba:		
Part City of Ipswich	4874	6048
City of Logan	0	. 0
To the proposed District of Calamvale:		
Part City of Brisbane	283	956

PROPOSED DISTRICT 39 - INALA

QRC S 34

How Constituted	Number of Electors 12/10/98	Predicted Number of Electors 01/01/00
All of the existing District of Indooroopilly	24497	25165
From the existing District of Moggill: Part City of Brisbane	689	652
Total	25186	25817

PROPOSED DISTRICT 40 - INDOOROOPILLY

QRC/S34

* 6¥

How Constituted	Number of Electors 12/10/98	Predicted Number of Electors 01/01/00
All of the existing District of Ipswich	22939	24740
From the existing District of Bundamba: Part City of Ipswich	2183	2604
Total	25122	27344

PROPOSED DISTRICT 41 - IPSWICH

QRC/S 34.

.

. . .

How Constituted	Number of Electors 12/10/98	Predicted Number of Electors 01/01/00
All of the existing District of Ipswich West	25187	29274
From the existing District of Lockyer: Part City of Ipswich	1049	1368
Total	26236	30642

PROPOSED DISTRICT 42 - IPSWICH WEST

QKC/S 34

How Constituted	Number of Electors 12/10/98	Predicted Number of Electors 01/01/00
From the existing District of Kallangur: Part Caboolture	19568	20027
		28027
Part Pine Rivers	5569	6284
Total	25137	34311
NOTE: Parts of the existing District of Kallang	ur are transferred as fo	llows:
To the proposed District of Murrumba		
To the proposed District of Murrumba: Part Pine Rivers	5639	5818
A A	5639	5818

RRC/S 34

PROPOSED DISTRICT 45 - KEPPEL

How Constituted	Number of Electors 12/10/98	Predicted Number of Electors 01/01/00
From the existing District of Keppel:		
Livingstone	14762	20480
Part City of Rockhampton	7989	8482
Calliope	0	. 0
Fitzroy	0	0
Total	22751	28962

NOTE: Parts of the existing District of Keppel are transferred as follows:

To the proposed District of Rockhampton:		
Part City of Rockhampton	5753	5902

QRC/S 34

How Constituted	Numbér of Electors 12/10/98	Predicted Number of Electors 01/01/00
From the existing District of Kurwongbah: Part Pine Rivers	22731	24319
From the existing District of Aspley: Part Pine Rivers	2954	2810
Total	25685	27129

NOTE: Parts of the existing District of Kurwongbah are transferred as follows:

To the proposed District of Everton:		
Part Pine Rivers	3856	5795

QRC. S 34

PROPOSED DISTRICT 47 - LOCKYER

How Constituted	Number of Electors 12/10/98	Predicted Number of Electors 01/01/00
From the existing District of Lockyer:		
Gatton	9272	10085
Laidley	7717	10006
Boonah	4763	5318
. Beaudesert	2712	3961
Part City of Ipswich	2444	2827
Total	26908	32197
The following Local Government Areas are wholl within the proposed District of Lockyer:	y contained	
	y contained 4763	5318
within the proposed District of Lockyer:	,	
within the proposed District of Lockyer: Boonah	4763 7717	5318 10006
within the proposed District of Lockyer: Boonah Laidley	4763 7717	5318 10006

QRC/S. 34

How Constituted	Number of Electors 12/10/98	Predicted Number of Electors 01/01/00
From the existing District of Logan: Part City of Logan	26642	34145
Total	26642	34145
NOTE: Parts of the existing District of Logan are	e transferred as follow	7S:
To the proposed District of Woodridge: Part City of Logan	2224	2394

RC S 34

PROPOSED DISTRICT 49 - LYTTON

How Constituted	Number of Electors 12/10/98	Predicted Number of Electors 01/01/00
All of the existing District of Lytton	23555	24182
From the existing District of Chatsworth: Part City of Brisbane	2934	3741
Total	26489	27923

QRC/S 34

EDAMS: libs1

How Constituted	Number of Electors 12/10/98	Predicted Number of Electors 01/01/00
All of the existing District of Mackay	22199	23046
Total	22199	23046

PROPOSED DISTRICT 50 - MACKAY

QRC/S 34

PROPOSED DISTRICT 51 - MANSFIELI	D	-
How Constituted	Number of Electors 12/10/98	Predicted Number of Electors 01/01/00
From the existing District of Mansfield: Part City of Brisbane	26521	30687
Total .	26521	30687
NOTE: Parts of the existing District of Mansfield a To the proposed District of Holland Park: Part City of Brisbane	tre transferred as fol 2057	llows: 2052

QRC/S 34

PROPOSED DISTRICT 37 - HERVEY BAY			
How Constituted	Number of Electors	Predicted Number of Electors	
	12/10/98	01/01/00	
From the existing District of Hervey Bay:			
Part City of Hervey Bay	24514	32774	
City of Maryborough	60	61	
Total	24574	32835	
NOTE: Parts of the existing District of Hervey Bay To the proposed District of Maryborough:	are transferred as l	follows:	
Part City of Hervey Bay	2462	3042	
Isis	983	1302	

.

QRC/S 34

How Constituted	Number of Electors 12/10/98	Predicted Number of Electors 01/01/00
From the existing District of Maroochydore: Part Maroochy	23348	30133
Total	23348	30133
NOTE: Parts of the existing District of Maroochy	dore are transferred	as follows:
	dore are transferred	as follows:
To the proposed District of Yandina: Part Maroochy	dore are transferred a 2696	as follows: 4956
To the proposed District of Yandina:		

PROPOSED DISTRICT 52 - MAROOCHYDORE

GRC/5 34

How Constituted Number of Predicted Number of Electors Electors 12/10/98 01/01/00 All of the existing District of Maryborough 21690 23525 From the existing District of Hervey Bay: Part City of Hervey Bay 2462 3042 Isis 983 1302 Total 25135 27869

PROPOSED DISTRICT 53 - MARYBOROUGH

The following Local Government Areas are wholly contained within the proposed District of Maryborough:

Tiaro	2797	3580
Woocoo	2003	2464

QRC 5 34

PROPOSED DISTRICT 55 - MIRANI

How Constituted	Number of Electors 12/10/98	Predicted Number of Electors 01/01/00
		01/01/00
From the existing District of Mirani:		
City of Mackay	15396	19171
Sarina	6209	7472
Mirani	3279	3545
Part Nebo	152	147
Part Broadsound	0	0
Part Livingstone	0	Õ
Total The following Local Government Areas are w	25036	30335
The following Local Government Areas are w within the proposed District of Mirani: Sarina		<u>30335</u> 7472
The following Local Government Areas are w within the proposed District of Mirani:	holly contained 6209	7472
The following Local Government Areas are w within the proposed District of Mirani: Sarina NOTE: Parts of the existing District of Mirani	holly contained 6209	7472
The following Local Government Areas are w within the proposed District of Mirani: Sarina NOTE: Parts of the existing District of Mirani To the proposed District of Fitzroy:	holly contained 6209 are transferred as follow	7472 7s:
The following Local Government Areas are w within the proposed District of Mirani: Sarina NOTE: Parts of the existing District of Mirani To the proposed District of Fitzroy: Part Livingstone	holly contained 6209 are transferred as follow 600	7472 /s: 703
The following Local Government Areas are w within the proposed District of Mirani: Sarina NOTE: Parts of the existing District of Mirani To the proposed District of Fitzroy:	holly contained 6209 are transferred as follow	7472 /s:
The following Local Government Areas are w within the proposed District of Mirani: Sarina NOTE: Parts of the existing District of Mirani To the proposed District of Fitzroy: Part Livingstone	holly contained 6209 are transferred as follow 600	7472 /s: 703

QRC / S 34

PROPOSED DISTRICT 56 - MOGGILL

How Constituted	Number of Electors 12/10/98	Predicted Number of Electors 01/01/00
From the existing District of Moggill:		
Part City of Brisbane	21888	26583
City of Ipswich	3124	4568
Esk	3	4
Total	25015	31155

NOTE: Parts of the existing District of Moggill are transferred as follows:

.

To the proposed District of Indooroopilly:		
Part City of Brisbane	689	652

QRC/5 34

۲

How Constituted	Number of Electors 12/10/98	Predicted Number of Electors 01/01/00
From the existing District of Mooloolah:		
Part Maroochy	19015	24630
Part City of Caloundra	6729	8186
Total	25744	32816

PROPOSED DISTRICT 57 - MOOLOOLABA

RC/5 34

How Constituted	Number of Electors 12/10/98	Predicted Number of Electors 01/01/00
From the existing District of Ashgrove: Part City of Brisbane	12056	13819
From the existing District of Mount Coot-tha: Part City of Brisbane	14004	13699
Total	26060	27518

PROPOSED DISTRICT 58 - MOUNT COOT-THA

NOTE: Parts of the existing District of Mount Coot-tha are transferred as follows:

To the proposed District of Brisbane Central:		
Part City of Brisbane	10569	10075

QRC/S 34

PROPOSED DISTRICT 60 - MOUNT ISA

Boulia	305	200
Burke		320
	701	708
Carpentaria	2198	2314
Cloncurry	1765	1997
Mornington	613	700
City of Mount Isa	11903	11843
Unincorporated Qld	. 3	3

QRC/S 34

How Constituted	Number of Electors 12/10/98	Predicted Number of Electors 01/01/00
From the existing District of Mount Ommaney: Part City of Brisbane	23488	26291
Total	23488	26291

To the proposed District of Inala:		
Part City of Brisbane	2410	2511

QRC/5 34

t

PROPOSED DISTRICT 65 - MUDGEERABA

How Constituted	Number of Electors 12/10/98	Predicted Number of Electors 01/01/00
From the existing District of Nerang: Part City of Gold Coast	20413	26903
From the existing District of Merrimac: Part City of Gold Coast	2512	3896
Total	22925	30799

QRC/S 34

ŧ

PROPOSED DISTRICT 62 - MULGRAVE

How Constituted	Number of Electors 12/10/98	Predicted Number of Electors 01/01/00
From the existing District of Mulgrave:		
Part City of Cairns	19305	25622
Johnstone	3157	3532
Total	22462	29154

NOTE: Parts of the existing District of Mulgrave are transferred as follows:

To the proposed District of Cairns: Part City of Cairns

3440 3636

QRC 5 34

How Constituted	Number of Electors 12/10/98	Predicted Number of Electors 01/01/00
All of the existing District of Mundingburra	22049	22761
From the existing District of Burdekin: Part City of Townsville	3242	4135
From the existing District of Thuringowa: Part City of Thuringowa	1686	1706
Total	26977	28602

PROPOSED DISTRICT 63 - MUNDINGBURRA

QRC/S 34

How Constituted	Number of Electors 12/10/98	Predicted Number of Electors 01/01/00
From the existing District of Murrumba:		
Part Caboolture	10250	11799
Part City of Redcliffe	7526	8113
Pine Rivers	936	6936
From the existing District of Kallangur:		
Part Pine Rivers	5639	5818
From the existing District of Aspley:		
Part Pine Rivers	1374	2285
Total	25725	34951

To the proposed District of Redcliffe: Part City of Redcliffe	4916	5222
To the proposed District of Caboolture: Part Caboolture	1279	2147

QRC. 5 34

•

.

¢

PROPOSED DISTRICT 64 - MURRUMBA

-

.

PROPOSED DISTRICT 34 - NERANG

How Constituted	Number of . Electors 12/10/98	Predicted Number of Electors 01/01/00
From the existing District of Albert:		
Part City of Gold Coast Part Beaudesert	7801 39	13370 50
From the existing District of Nerang: Part City of Gold Coast	10704	12981
From the existing District of Southport: Part City of Gold Coast	2516	4619
From the existing District of Broadwater: Part City of Gold Coast	1191	1676
Total	22251	32696
NOTE: Parts of the existing District of Nerang are	e transferred as follow	ws:
To the proposed District of Mudgeeraba: Part City of Gold Coast	20413	26903

RRC/S 34

How Constituted	Number of Electors 12/10/98	Predicted Number of Electors 01/01/00
From the existing District of Noosa:		
Part Noosa	20840	26652
Part Maroochy	3333	5239
From the existing District of Maroochydore:		
Part Maroochy	579	704
Total	24752	32595
NOTE: Parts of the existing District of Noosa are t	ransferred as follov	vs:
To the proposed District of Yandina: Part Maroochy	5914	7670
		, 0, 0
To the proposed District of Gympie:	•	0.1.5
Part Noosa	382	913

PROPOSED DISTRICT 67 - NOOSA

QRC/S 34

.

414

٠

645

.

Part Maroochy

.

٠

PROPOSED DISTRICT 68 - NUDGEE

How Constituted	Number of Electors 12/10/98	Predicted Number of Electors 01/01/00
From the existing District of Nudgee: Part City of Brisbane	22338	22574
From the existing District of Chermside: Part City of Brisbane	3603	3495
From the existing District of Sandgate: Part City of Brisbane	670	913
Total	26611	26982

NOTE: Parts of the existing District of Nudgee are transferred as follows:

To the proposed District of Clayfield: Part City of Brisbane

QRC: 15 34

805

748

PROPOSED DISTRICT 69 - REDCLIFFE

How Constituted	Number of Electors 12/10/98	Predicted Number of Electors 01/01/00
All of the existing District of Redcliffe	21470	21556
From the existing District of Murrumba: Part City of Redcliffe	4916	5222
Total	26386	26778

QRC | S 34.

PROPOSED DISTRICT 70 - REDLANDS

How Constituted	Number of Electors 12/10/98	Predicted Number of Electors 01/01/00
From the existing District of Redlands:		
Redland	19695	27145
Part City of Logan	4067	5492
City of Gold Coast	0	. 0
Total	23762	32637

NOTE: Parts of the existing District of Redlands are transferred as follows:

To the proposed District of Springwood:		
Part City of Logan	5940	7005

QRC S 34

How Constituted	Number of Electors 12/10/98	Predicted Number of Electors 01/01/00
From the existing District of Merrimac: Part City of Gold Coast	22805	24704
Total	22805	24704

QRC S 34

How Constituted	Number of Electors 12/10/98	Predicted Number of Electors 01/01/00
All of the existing District of Rockhampton	20921	21237
From the existing District of Keppel: Part City of Rockhampton	5753	5902
Total	26674	27139

PROPOSED DISTRICT 71 - ROCKHAMPTON

QRC 5 34

PROPOSED DISTRICT 72 - SANDGATE

How Constituted	Number of Electors 12/10/98	Predicted Number of Electors 01/01/00
From the existing District of Sandgate: Part City of Brisbane City of Redcliffe	24684 0	27967 0
From the existing District of Aspley: Part City of Brisbane	1753	1807
Total	26437	29774

NOTE: Parts of the existing District of Sandgate are transferred as follows:

To the proposed District of Nudgee:		
Part City of Brisbane	670	913

QRC-15 34

How Constituted	Number of Electors 12/10/98	Predicted Number of Electors 01/01/00
From the existing District of South Brisbane: Part City of Brisbane	21823	20137
From the existing District of Greenslopes: Part City of Brisbane	4910	4726
Total	26733	24863

PROPOSED DISTRICT 73 - SOUTH BRISBANE

To the proposed District of Yeronga:		
Part City of Brisbane	1829	1736

QRC/S 34

How Constituted	Number of Electors 12/10/98	Predicted Number of Electors 01/01/00
From the existing District of Southport: Part City of Gold Coast	24222	26309
From the existing District of Surfers Paradise: Part City of Gold Coast	1394	1476
Total	25616	27785

PROPOSED DISTRICT 74 - SOUTHPORT

NOTE: Parts of the existing District of Southport are transferred as follows:

To the proposed District of Nerang:		
Part City of Gold Coast	2516	4619

QRC/5 34

PROPOSED DISTRICT 75 - SPRINGWOOD

How Constituted	Number of Electors 12/10/98	Predicted Number of Electors 01/01/00
All of the existing District of Springwood	20401	21812
From the existing District of Redlands: Part City of Logan	5940	7005
Total	26341	28817

QRC/S 34

PROPOSED DISTRICT 44 - STAFFORD

How Constituted	Number of Electors 12/10/98	Predicted Number of Electors 01/01/00
From the existing District of Kedron: Part City of Brisbane	17246	16353
From the existing District of Chermside: Part City of Brisbane	9647	9361
Total	26893	25714

QRC S 34

PROPOSED DISTRICT 76 - SUNNYBANK

How Constituted	Number of Electors 12/10/98	Predicted Number of Electors 01/01/00
From the existing District of Sunnybank: Part City of Brisbane	17055	18707
From the existing District of Mount Gravatt: • Part City of Brisbane	7853	8084
From the existing District of Archerfield: Part City of Brisbane	1636	1683
Total	26544	28474

NOTE: Parts of the existing District of Sunnybank are transferred as follows:

To the proposed District of Calamvale:		
Part City of Brisbane	. 9456	12029
Part City of Logan	121	122
To the proposed District of Woodridge:		
Part City of Brisbane	2228	3030
Part City of Logan	1778	2841

Res 34

How Constituted	Number of Electors 12/10/98	Predicted Number of Electors 01/01/00
From the existing District of Surfers Paradise: Part City of Gold Coast	21946	23815
From the existing District of Merrimac: Part City of Gold Coast	1296	1328
Total	23242	25143

PROPOSED DISTRICT 77 - SURFERS PARADISE

NOTE: Parts of the existing District of Surfers Paradise are transferred as follows:

To the proposed District of Southport:		
Part City of Gold Coast	1394	1476

QRC/S 34

How Constituted	Number of Electors	Predicted Number of Electors
	12/10/98	01/01/00
From the existing District of Tablelands:		
Part Mareeba	8033	8645
Atherton	6822	7750
Eacham	4059	4447
Part Herberton	2984	3430
From the existing District of Barron River:		
Mareeba	2198	2470
Total	24096	26742
The following Local Government Areas are wholl within the proposed District of Tablelands:	y contained	
	y contained 6822	7750
within the proposed District of Tablelands:		7750 4447
within the proposed District of Tablelands: Atherton Eacham	6822 4059	4447
within the proposed District of Tablelands: Atherton Eacham NOTE: Parts of the existing District of Tablelands	6822 4059	4447
within the proposed District of Tablelands: Atherton Eacham	6822 4059	4447

PROPOSED DISTRICT 78 - TABLELANDS

QRC /5 34

How Constituted	Number of Electors 12/10/98	Predicted Number of Electors 01/01/00
From the existing District of Thuringowa:		
Part City of Thuringowa	22965	32356
City of Townsville	725	1020
Dalrymple	3	3
Total	23693	33379
NOTE: Parts of the existing District of Thuringow	a are transferred as	follows:
To the proposed District of Townsville: Part City of Thuringowa	3380	5184
To the proposed District of Mundingburra:		1706

PROPOSED DISTRICT 79 - THURINGOWA

QRC/S 34

How Constituted	Number of Electors 12/10/98	Predicted Number of Electors 01/01/00
All of the existing District of Toowoomba North	21480	22311
From the existing District of Toowoomba South: Part City of Toowoomba	1335	1355
Total	22815	23666

PROPOSED DISTRICT 80 - TOOWOOMBA NORTH

QRC/S34

How Constituted	Number of Electors 12/10/98	Predicted Number of Electors 01/01/00
From the existing District of Toowoomba South:		
Part City of Toowoomba	20899	21634
From the existing District of Cunningham:		
Part City of Toowoomba	2180	2230
Total	23079	23864

PROPOSED DISTRICT 81 - TOOWOOMBA SOUTH

NOTE: Parts of the existing District of Toowoomba South are transferred as follows:

To the proposed District of Toowoomba North:		
Part City of Toowoomba	1335	1355

&RC/S 34

PROPOSED DISTRICT 82 - TOWNSVILLE

How Constituted	Number of Electors 12/10/98	Predicted Number of Electors 01/01/00
All of the existing District of Townsville	23405	24410
From the existing District of Thuringowa: Part City of Thuringowa	3380	5184
Total	26785	29594

QRC/S 34

PROPOSED DISTRICT 83 - WARREGO

How Constituted	Number of Electors 12/10/98	Predicted Number of Electors 01/01/00
All of the existing District of Warrego	14702	14920
From the existing District of Cunningham: Part Millmerran Part Pittsworth	550 174	592 179
Additional Large District Number Total	<u> </u>	<u> </u>

The following Local Government Areas are wholly contained within the proposed District of Warrego:

3149	3262
1282	1257
. 278	314
3250	3326
1442	1424
792	828
418	355
2339	2411
724	678
	1282 278 3250 1442 792 418 2339

. QRC/S 34

How Constituted	Number of Electors 12/10/98	Predicted Number of Electors 01/01/00
All of the existing District of Warwick	22460	23599
Total	22460	23599
The following Local Government Areas are who within the proposed District of Warwick:	olly contained	
	1916	1937

.

•

PROPOSED DISTRICT 84 - WARWICK

QRC | 5 34.

,

PROPOSED DISTRICT 85 - WATERFORD

How Constituted	Number of Electors 12/10/98	Predicted Number of Electors 01/01/00
From the existing District of Waterford:		
Part City of Logan	12202	14436
City of Gold Coast	12230	13996
From the existing District of Albert:		
Part City of Gold Coast	2440	2967
Total	26872	31399

NOTE: Parts of the existing District of Waterford are transferred as follows:

To the proposed District of Woodridge:		
Part City of Logan	1821	2032

QRC/S 34

How Constituted	Number of Electors 12/10/98	Predicted Numbe of Electors 01/01/00
All of the existing District of Western Downs	22364	22806
Total	22364	22806
	contained	
The following Local Government Areas are wholly within the proposed District of Western Downs: Bendemere	667	651
within the proposed District of Western Downs: Bendemere Bungil	667 1430	1438
within the proposed District of Western Downs: Bendemere Bungil Chinchilla	667 1430 3983	1438 4068
within the proposed District of Western Downs: Bendemere Bungil Chinchilla Dalby	667 1430 3983 6441	1438 4068 6517
within the proposed District of Western Downs: Bendemere Bungil Chinchilla	667 1430 3983	1438 4068
within the proposed District of Western Downs: Bendemere Bungil Chinchilla Dalby	667 1430 3983 6441	1438 4068 6517

PROPOSED DISTRICT 86 - WESTERN DOWNS

QRC | S 34

t

How Constituted	Number of Electors	Predicted Number of Electors
	12/10/98	01/01/00
All of the existing District of Whitsunday	24868	30421
Total	24868	30421
The following Local Government Areas are whol within the proposed District of Whitsunday:	ly contained	
	8277	10672

PROPOSED DISTRICT 87 - WHITSUNDAY

QRC/S 34

How Constituted	Number of Electors 12/10/98	Predicted Number of Electors 01/01/00
All of the existing District of Woodridge	18133	19101
From the existing District of Sunnybank: Part City of Brisbane Part City of Logan	2228 1778	3030 2841
From the existing District of Logan: Part City of Logan	2224	2394
From the existing District of Waterford: Part City of Logan	1821	2032
Total	26184	29398

PROPOSED DISTRICT 88 - WOODRIDGE

gikc/s 34

EDAMS: libs1

PROPOSED DISTRICT 66 - YANDINA

How Constituted	Number of Electors 12/10/98	Predicted Number of Electors 01/01/00
From the existing District of Nicklin: Part Maroochy	16476	23169
From the existing District of Noosa: Part Maroochy	5914	7670
From the existing District of Maroochydore: Part Maroochy	2696	. 4956
From the existing District of Mooloolah: Part Maroochy	1475	1651
Total .	26561	37446

QRC/S 34

٢

EDAMS: libs1

Thu Nov 12 16:00:55 1998

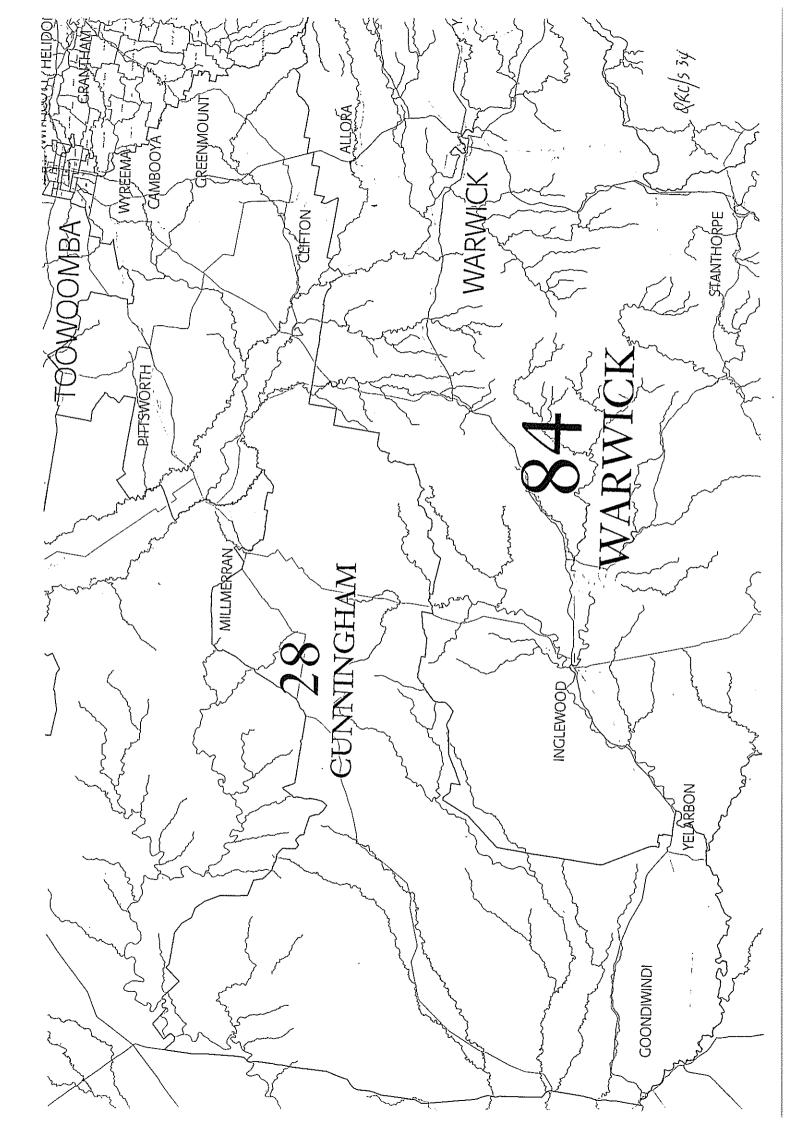
1 of 1

PROPOSED DISTRICT 89 - YERONGA

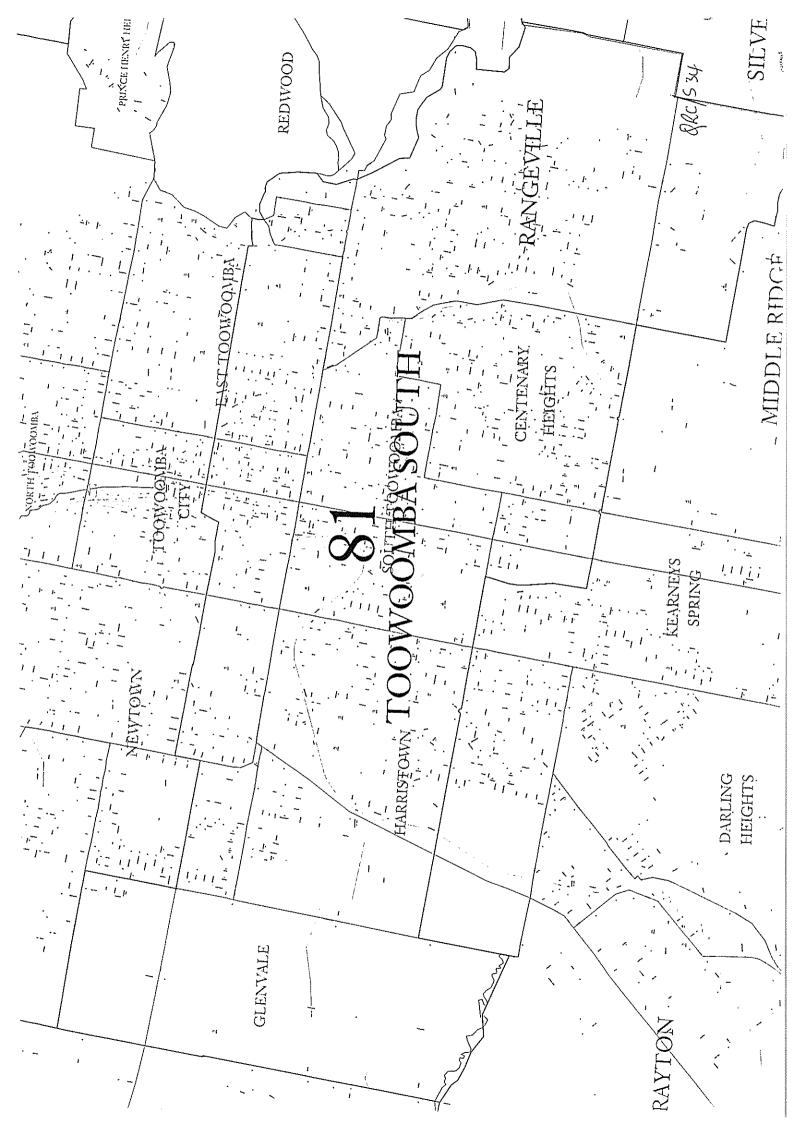
How Constituted	Number of Electors 12/10/98	Predicted Number of Electors 01/01/00
All of the existing District of Yeronga	21342	20803
From the existing District of Archerfield: Part City of Brisbane	3402	3261
From the existing District of South Brisbane: Part City of Brisbane	1829	1736
Total	26573	25800

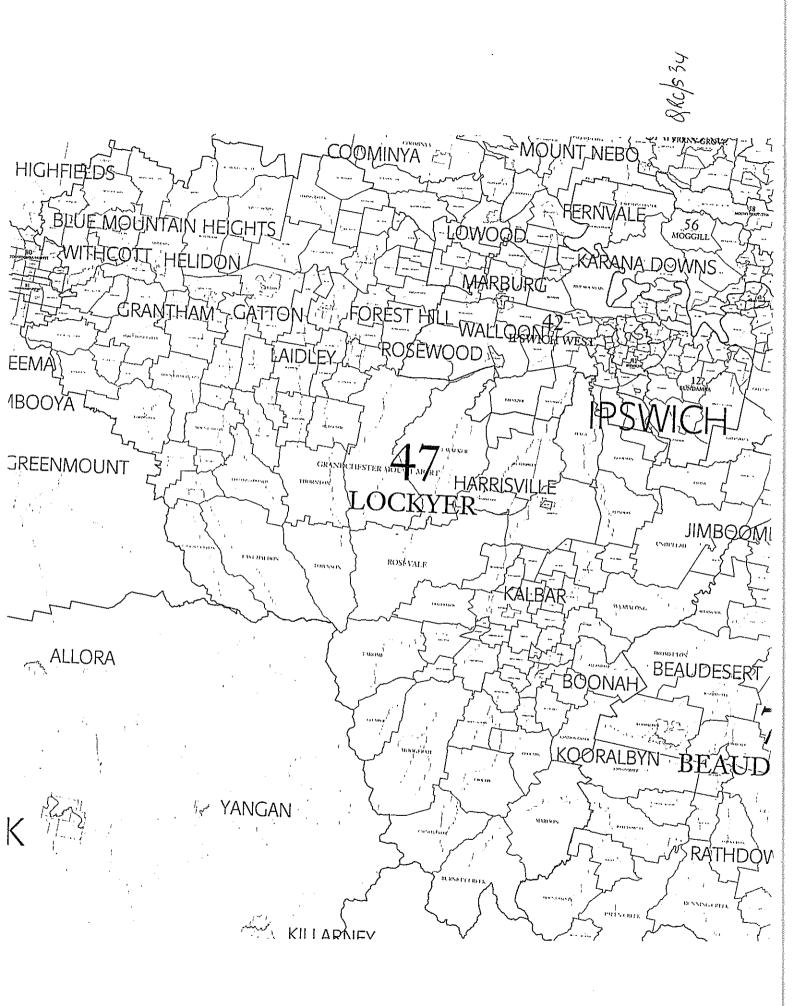
RRC/S 34

t



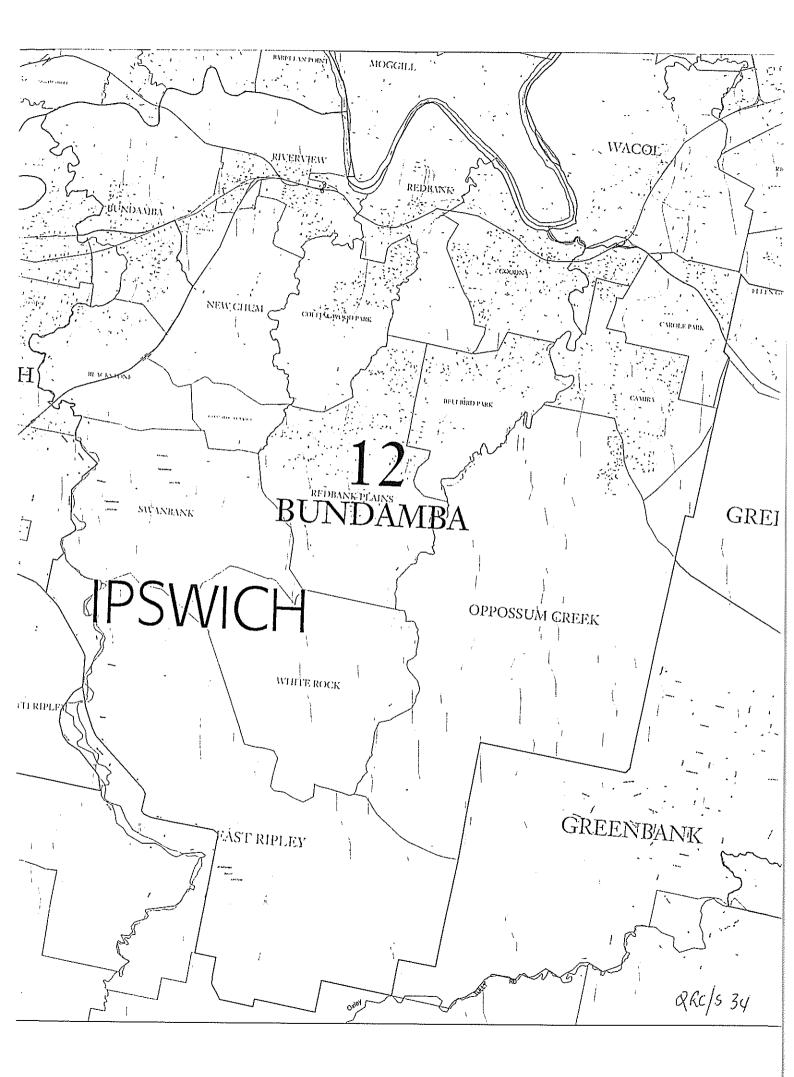


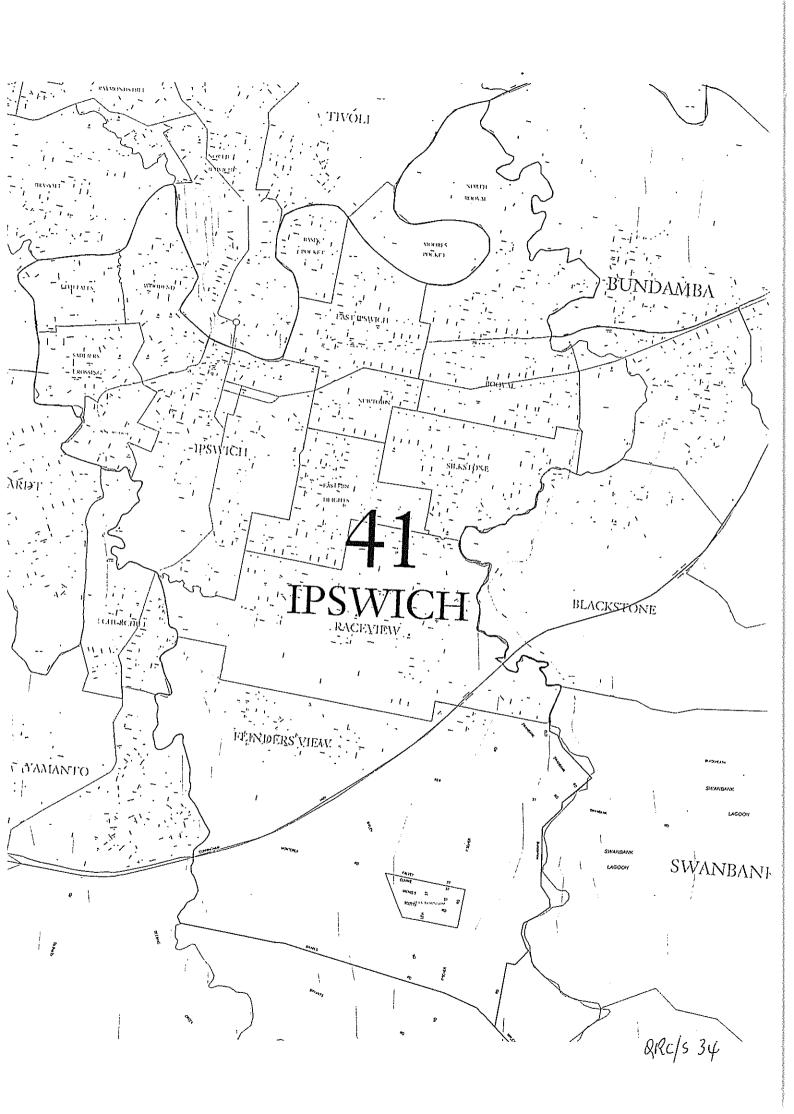




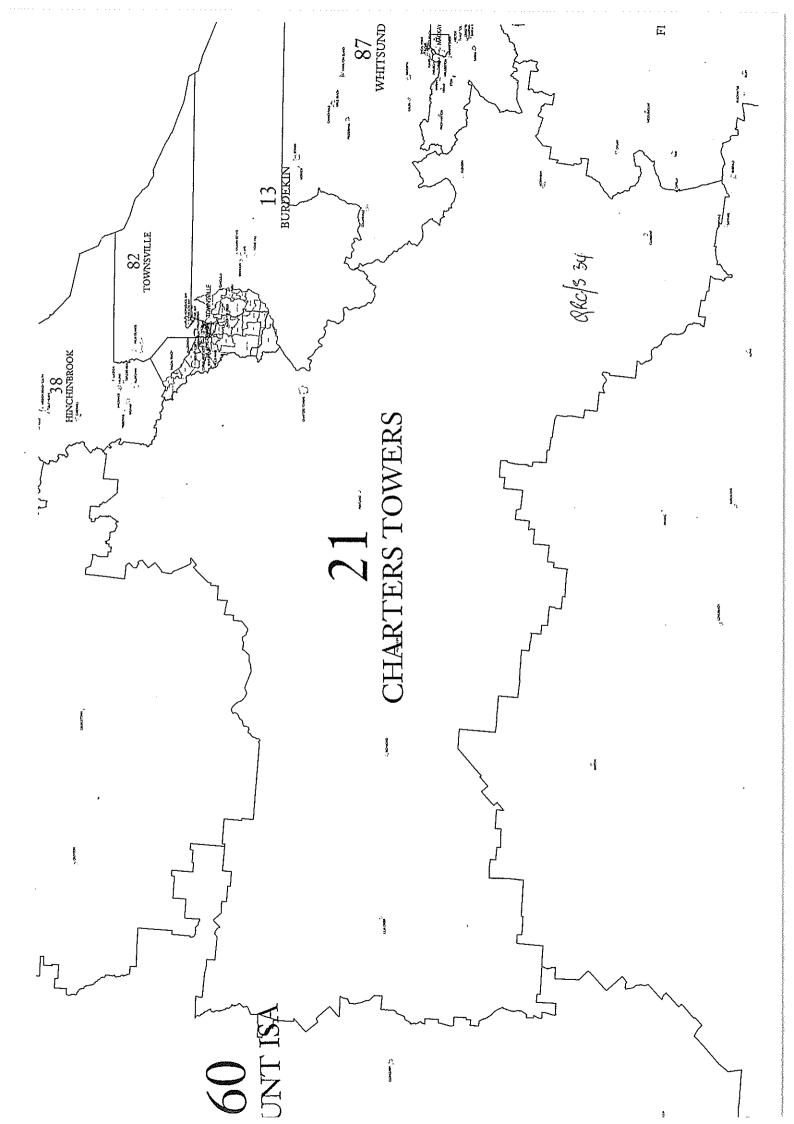
.

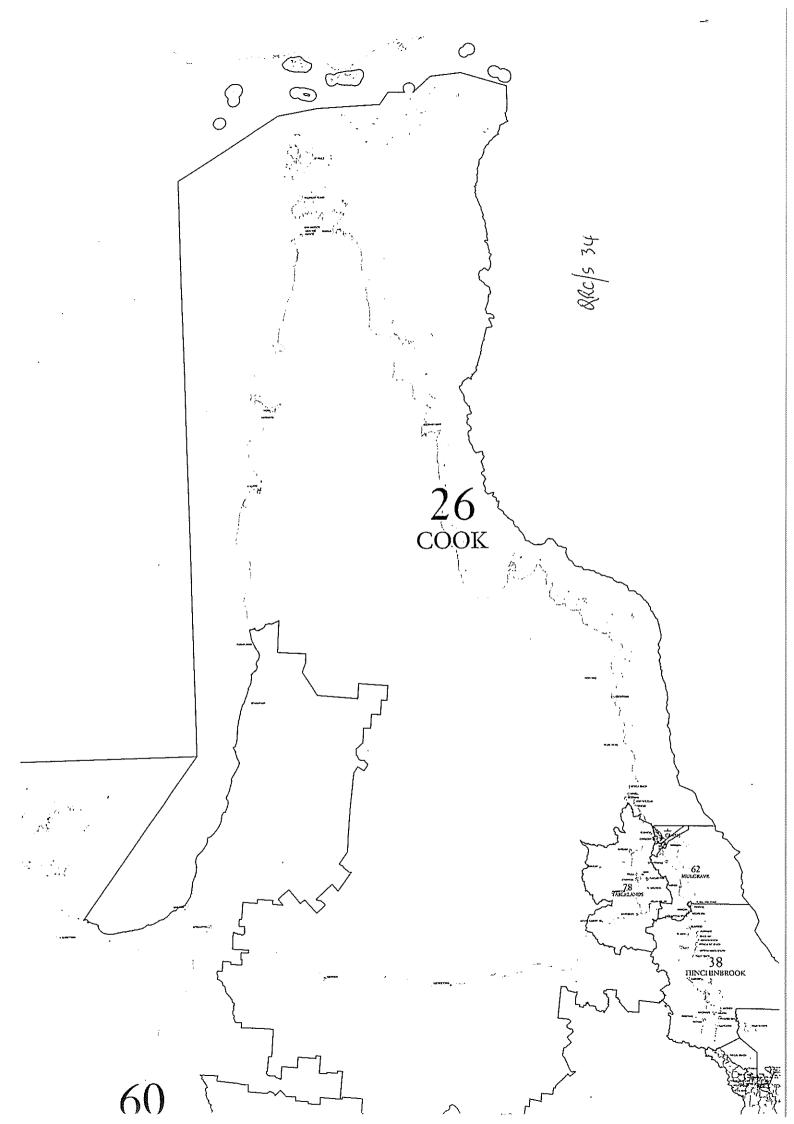
.

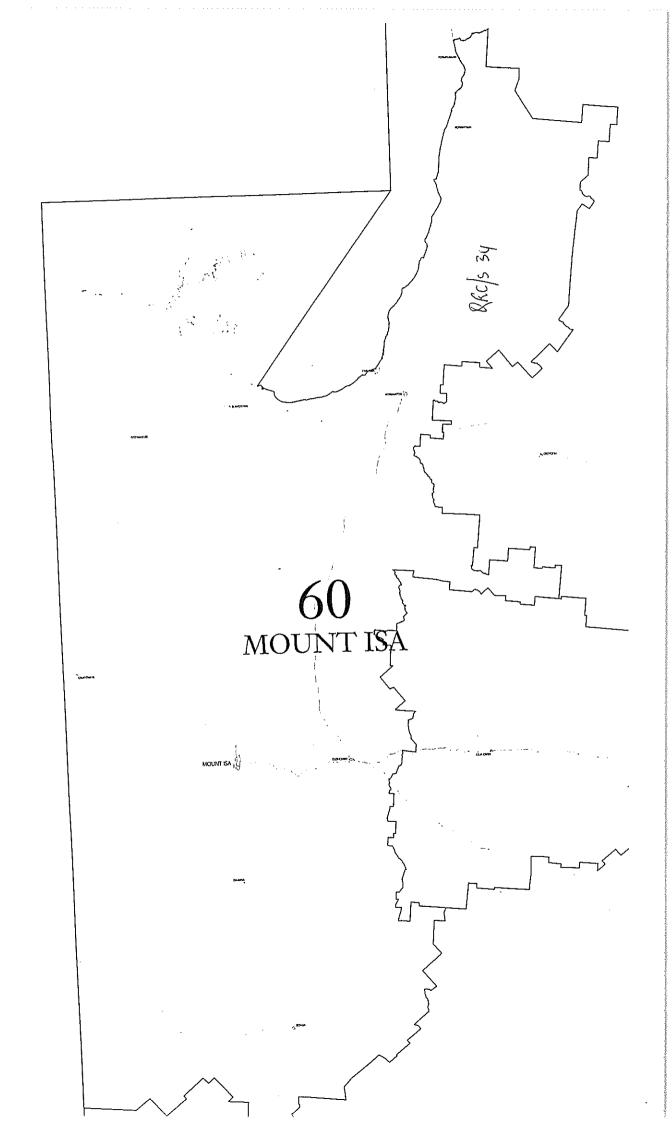


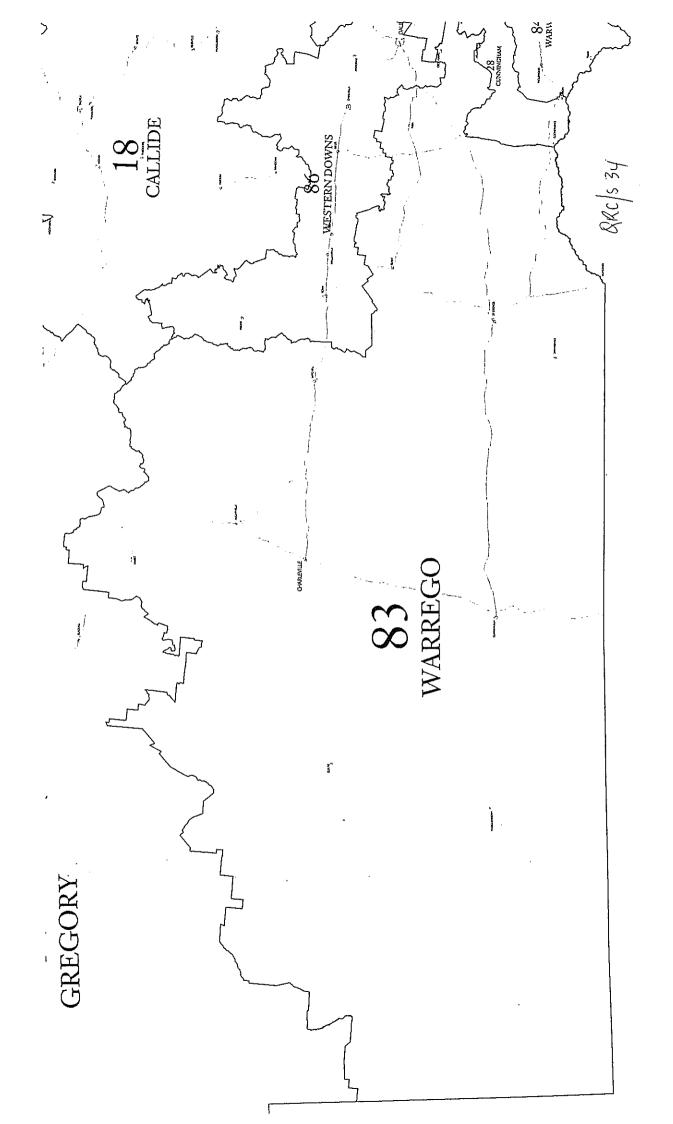


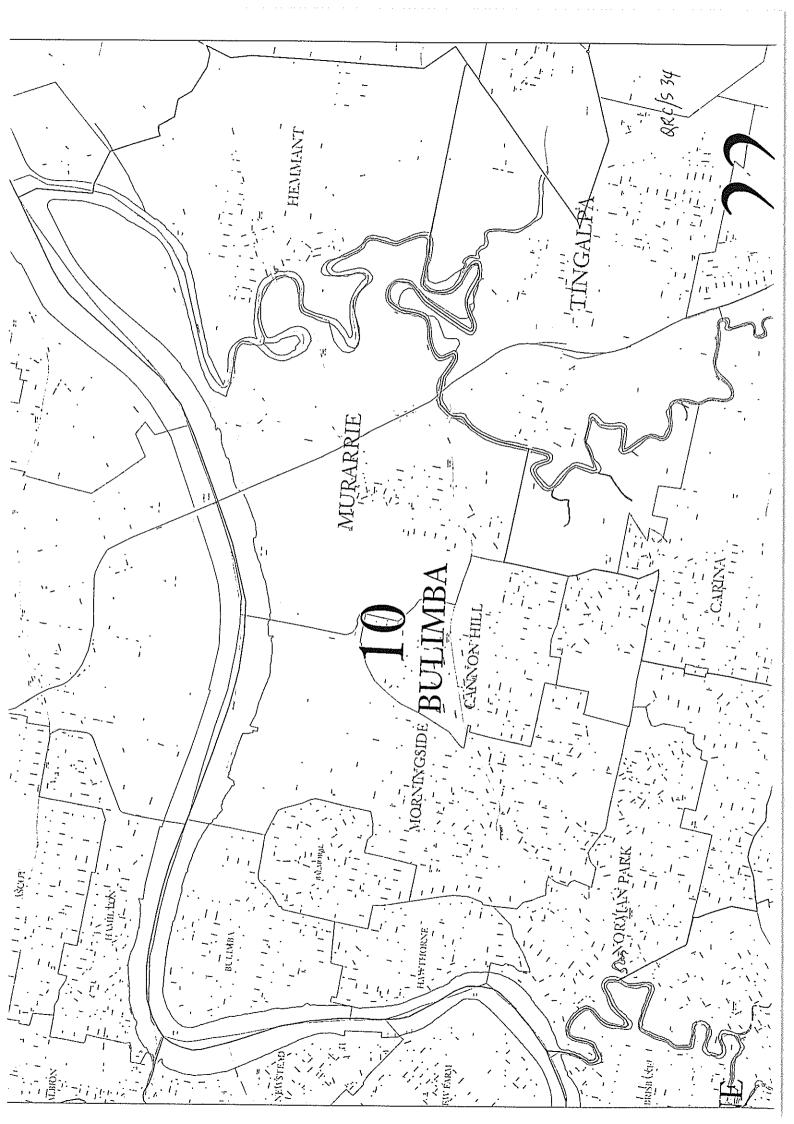


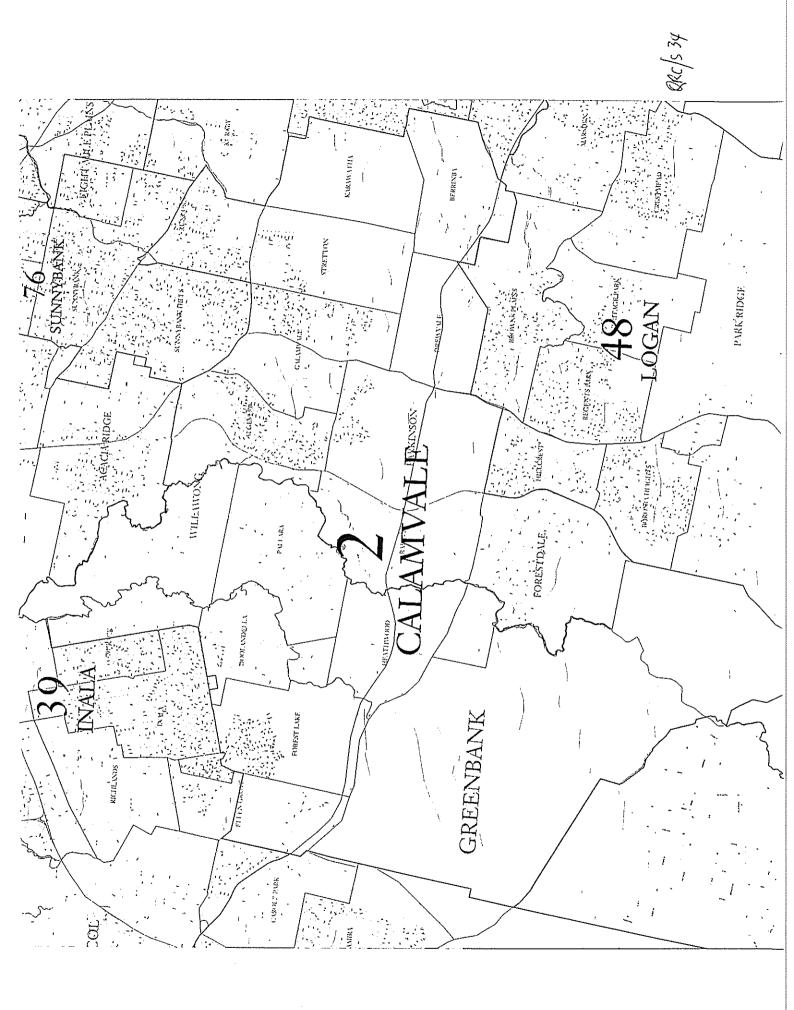


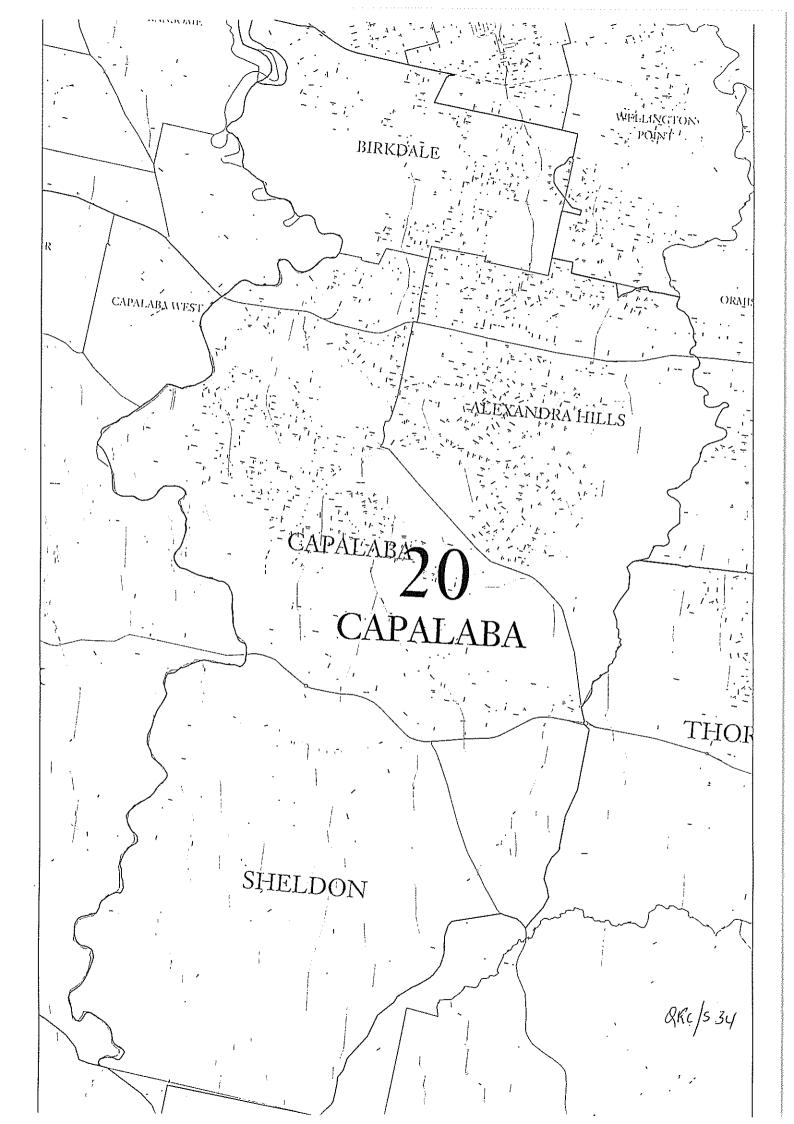


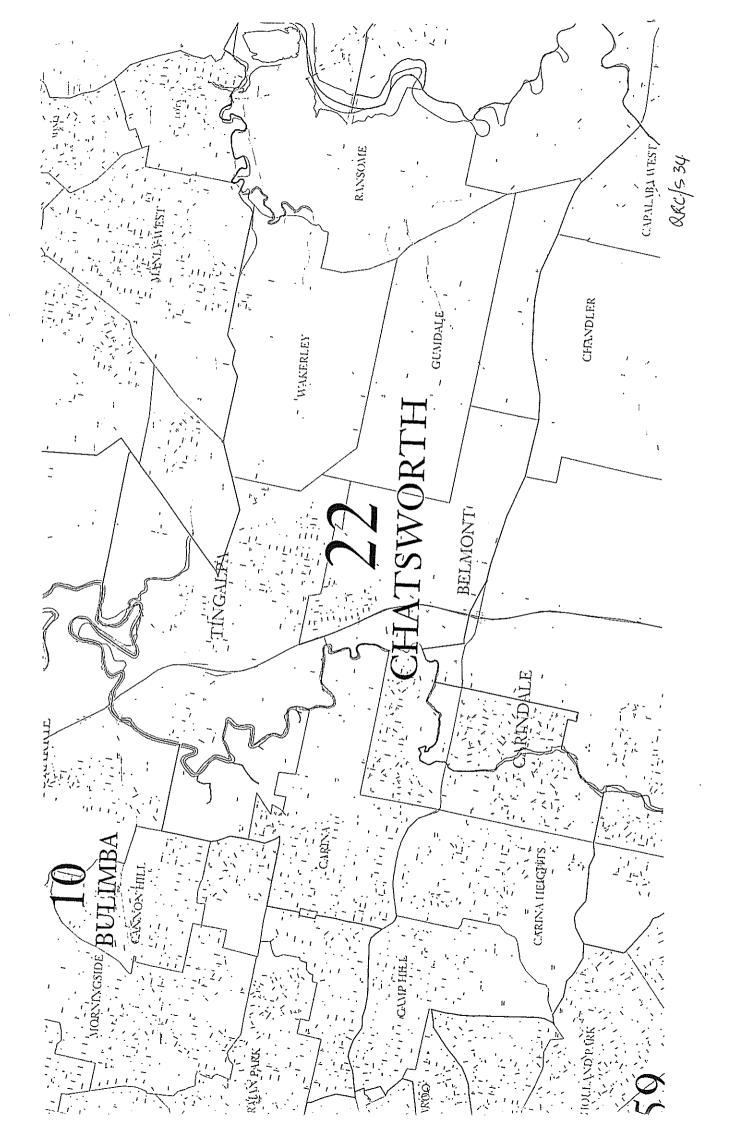




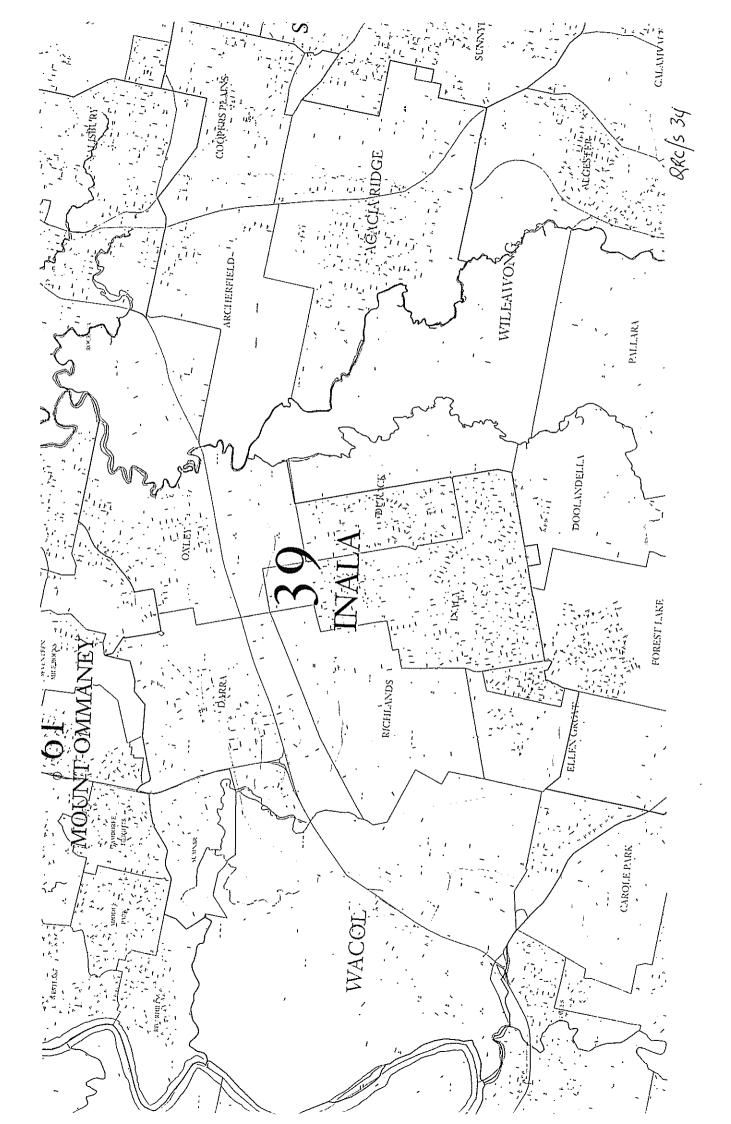


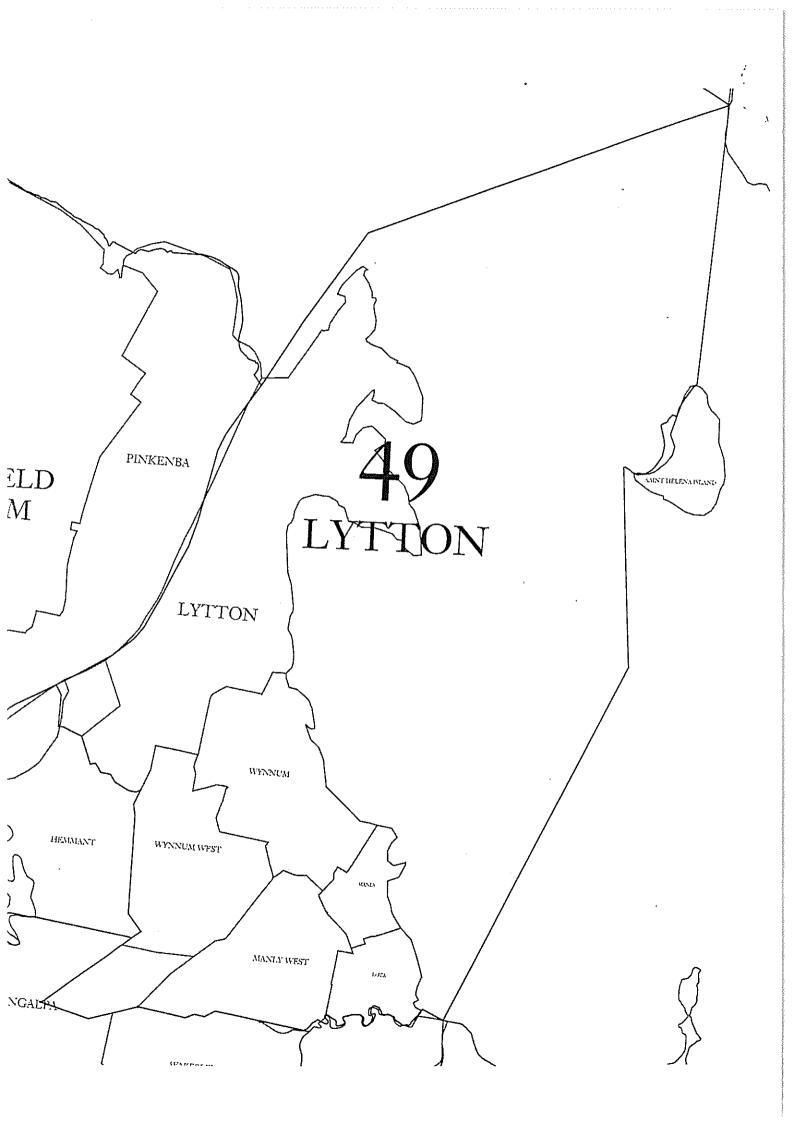


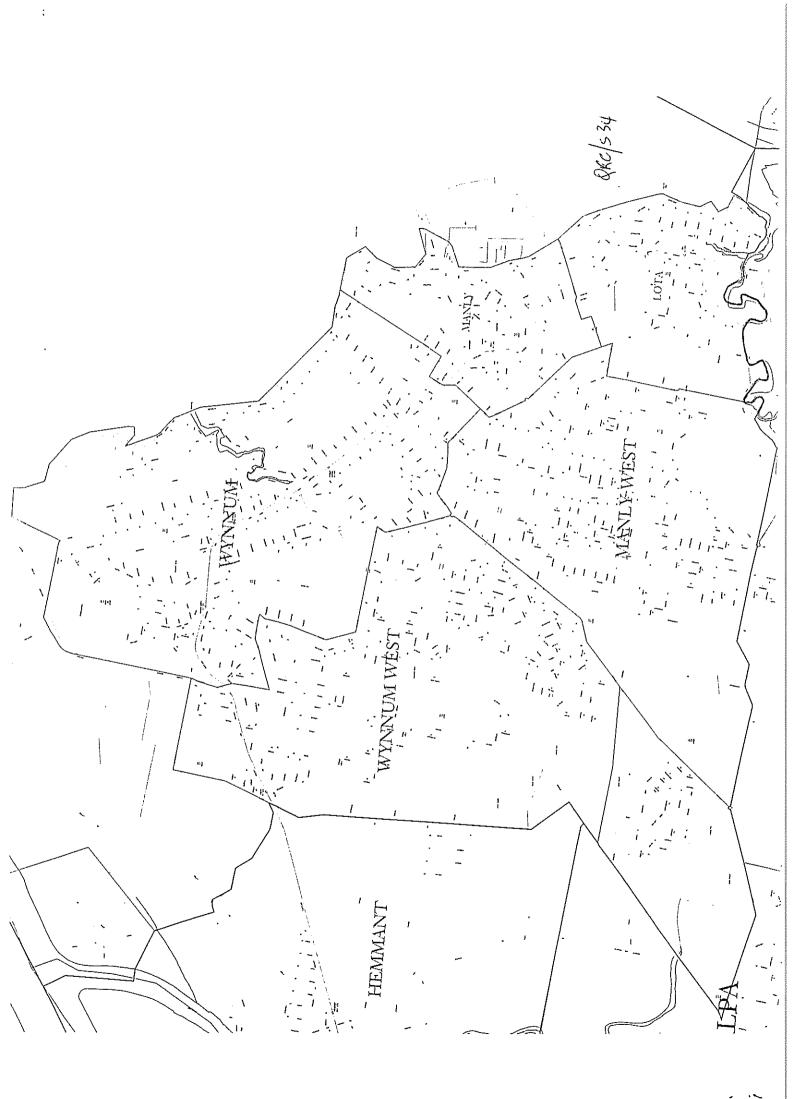


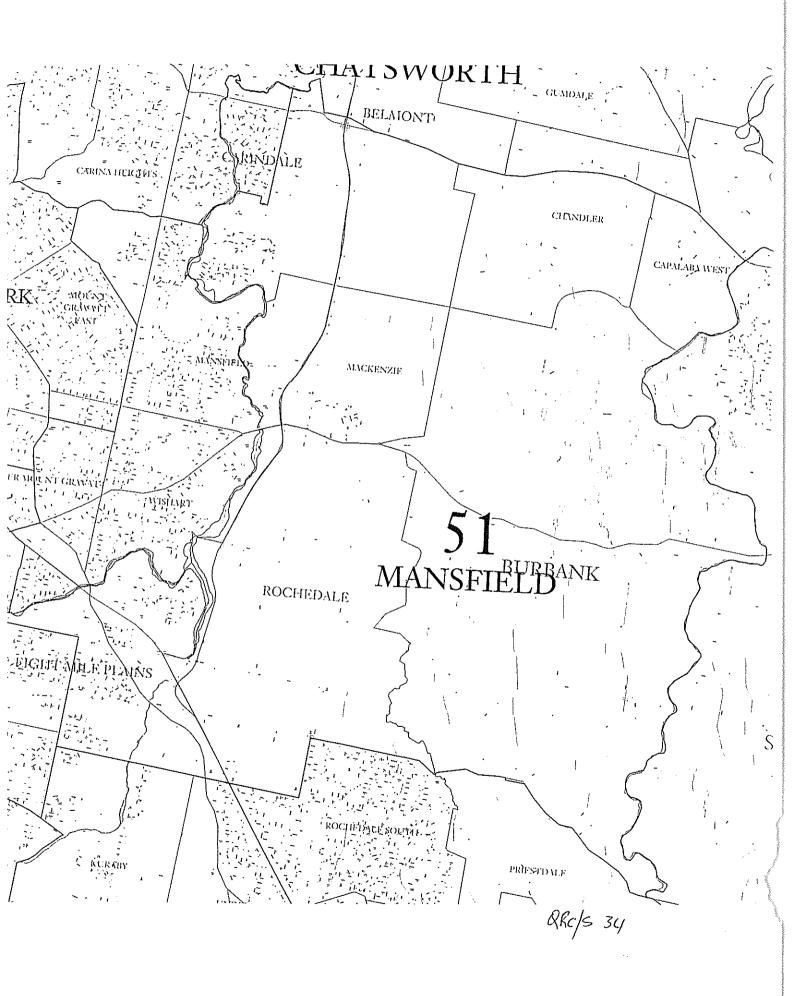


GREENSLOPES Ξ ŧ CARINA HEIG -HOLLAND PARRAGINDT Τ. MQÚNT GRÁVATŤ EAST MOUNT GRAVATE 3-1. NATHAN يد ر ا Ļ QKC: IIDDED 34



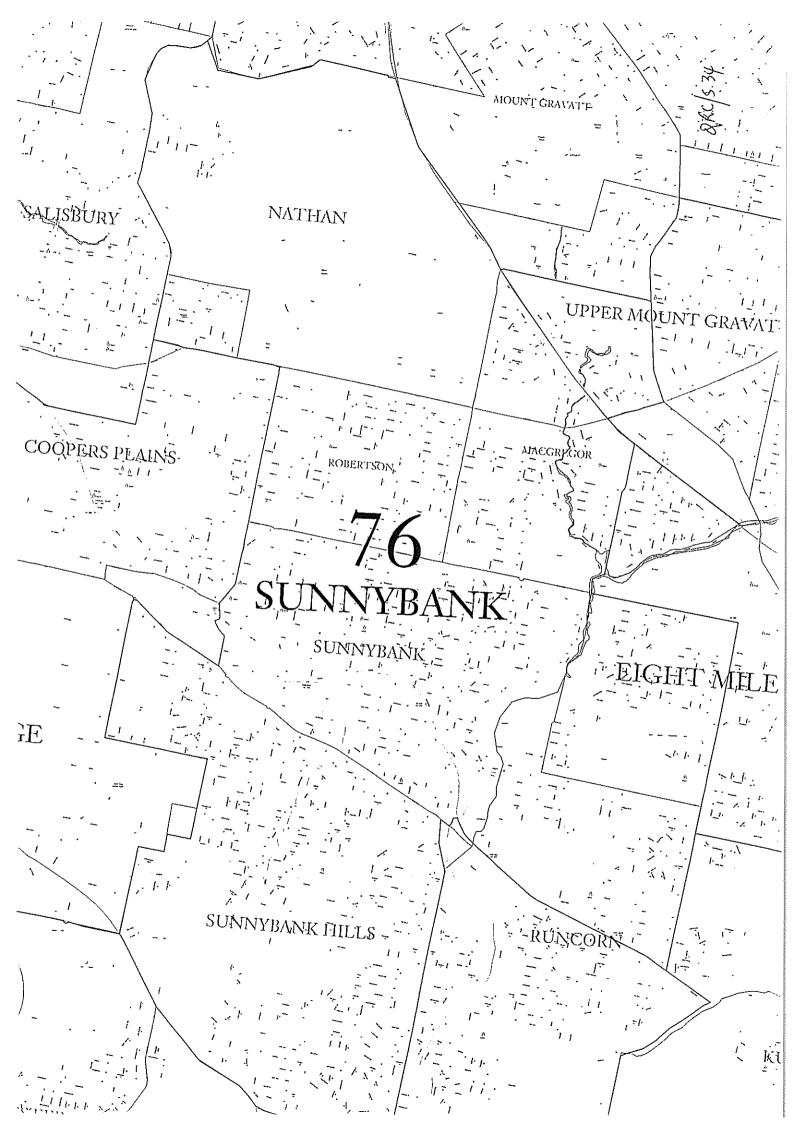




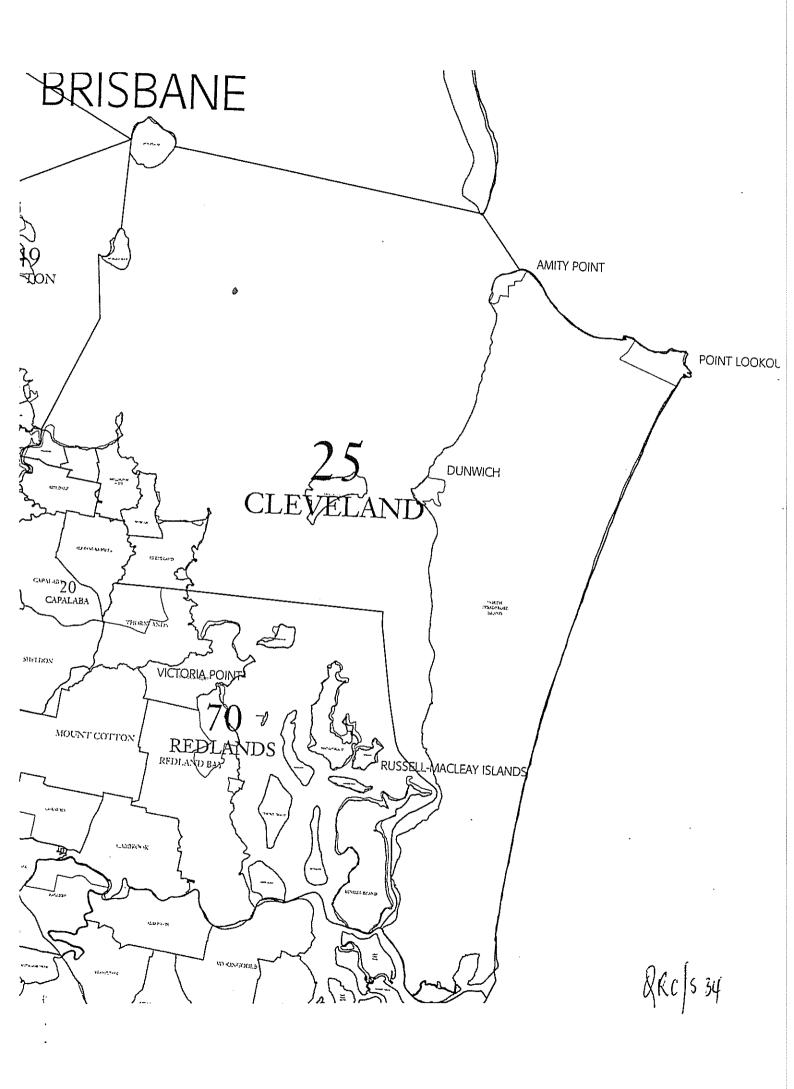


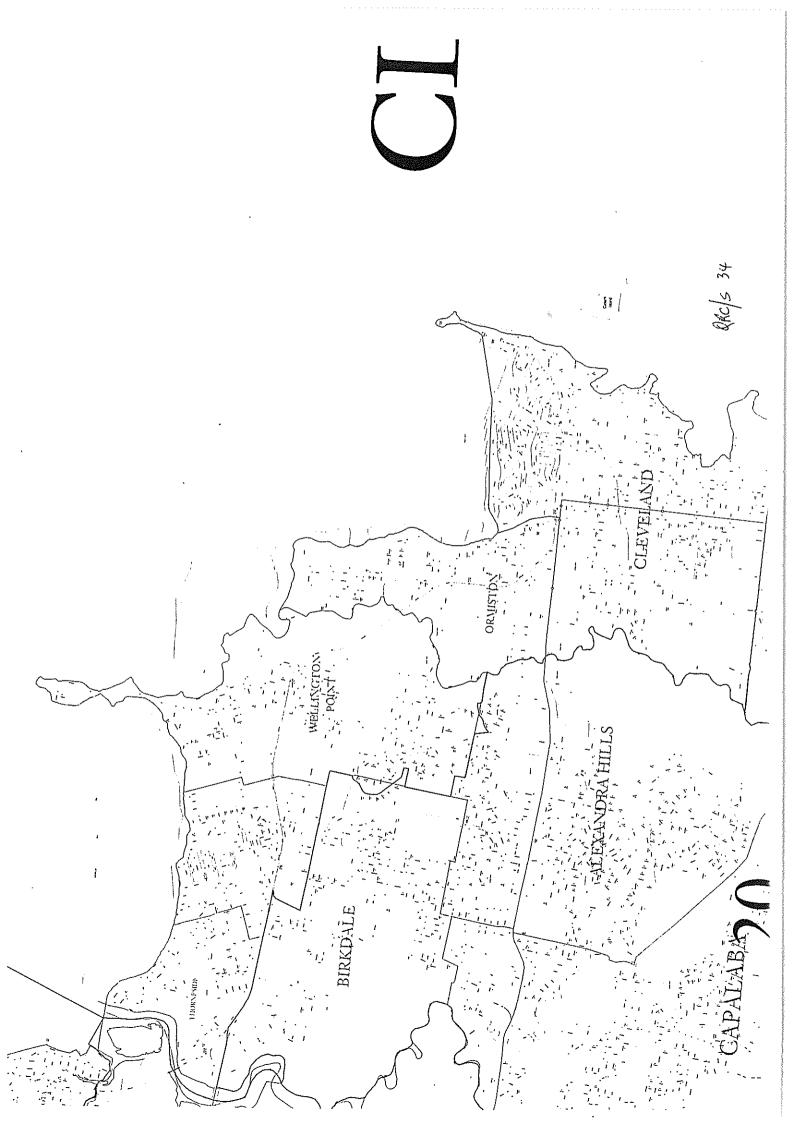


THORNE GREENSLOPES ABBA 114 Ļ (F CT 17 GUIG NHC HIL SOLTM BRISBA k S



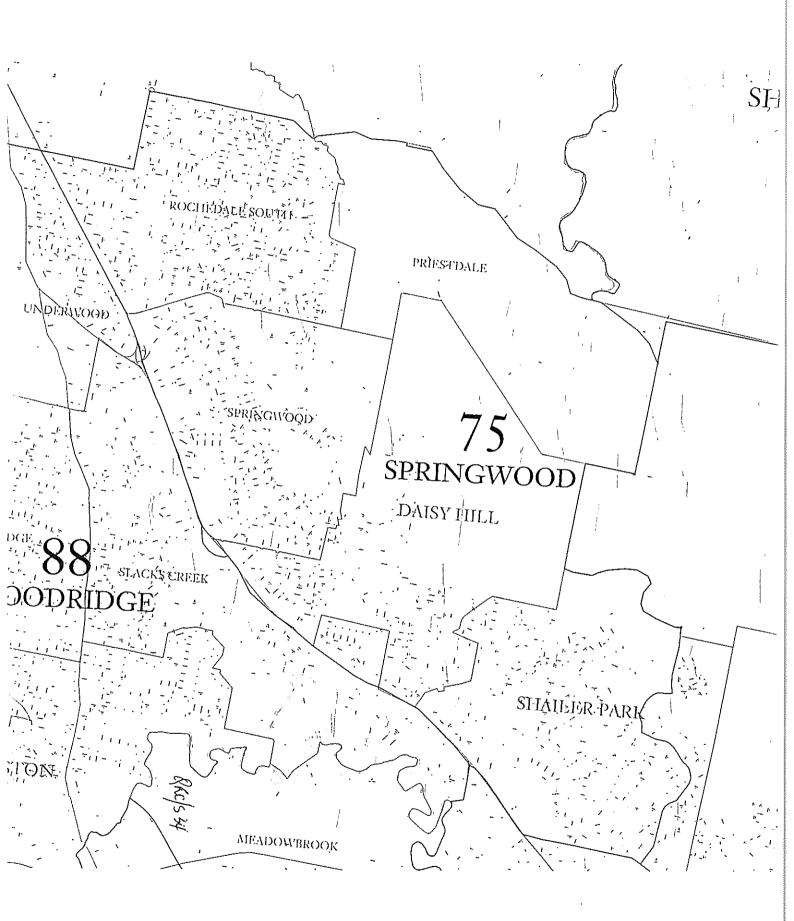
Ś PARTEL LY GREENSLOPES 'ERI F 1~ 11 YERONG TENNYSON Ξ ARR GINDI YEERONGPILLY Ó MOORDO -----111 + 7 1-1-ROCKSGA NATHA 1 11 Ξ - 1 4 <u>,</u>



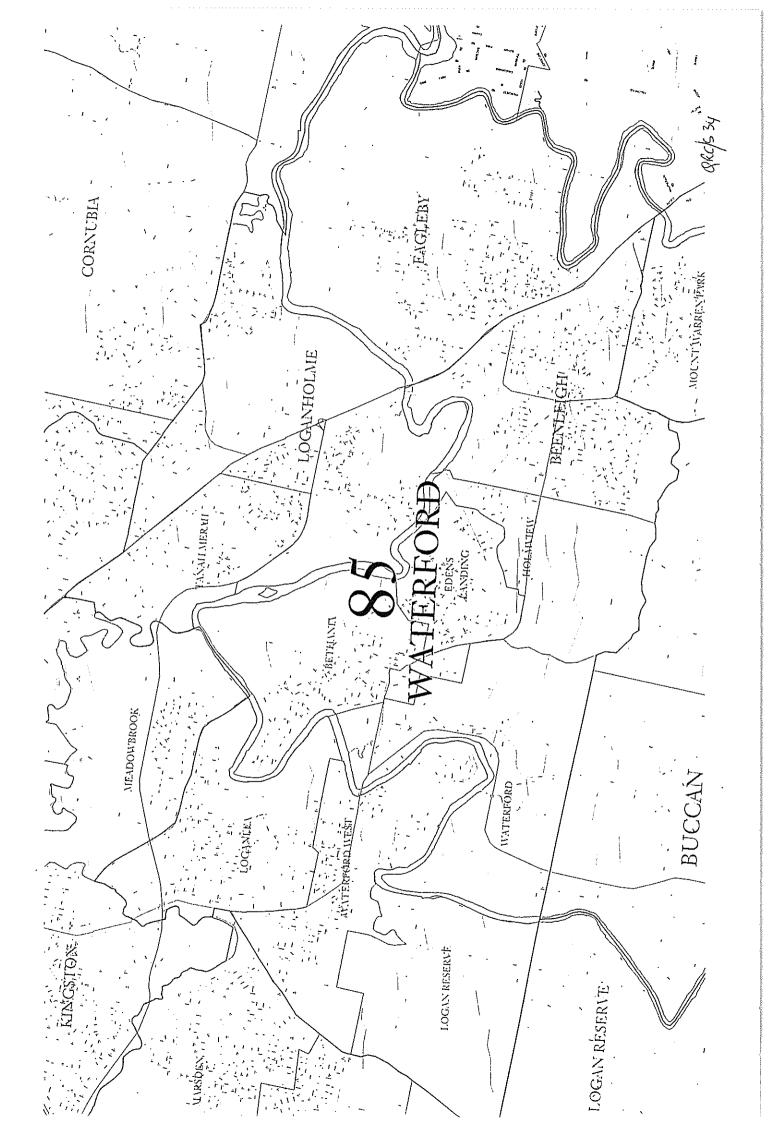


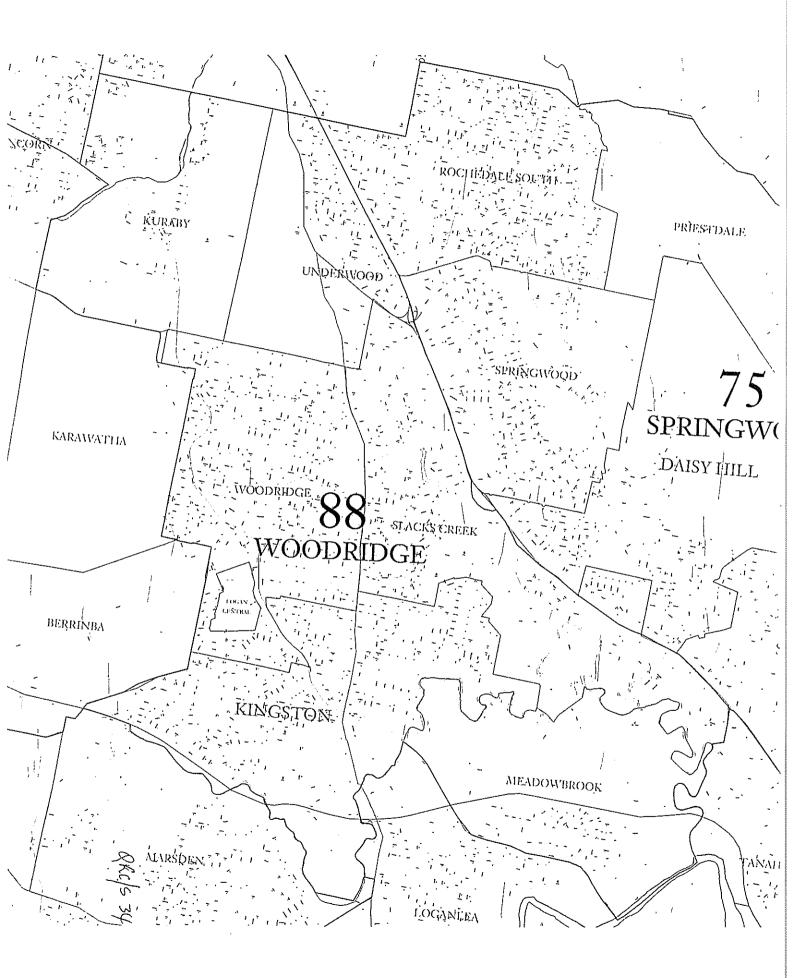


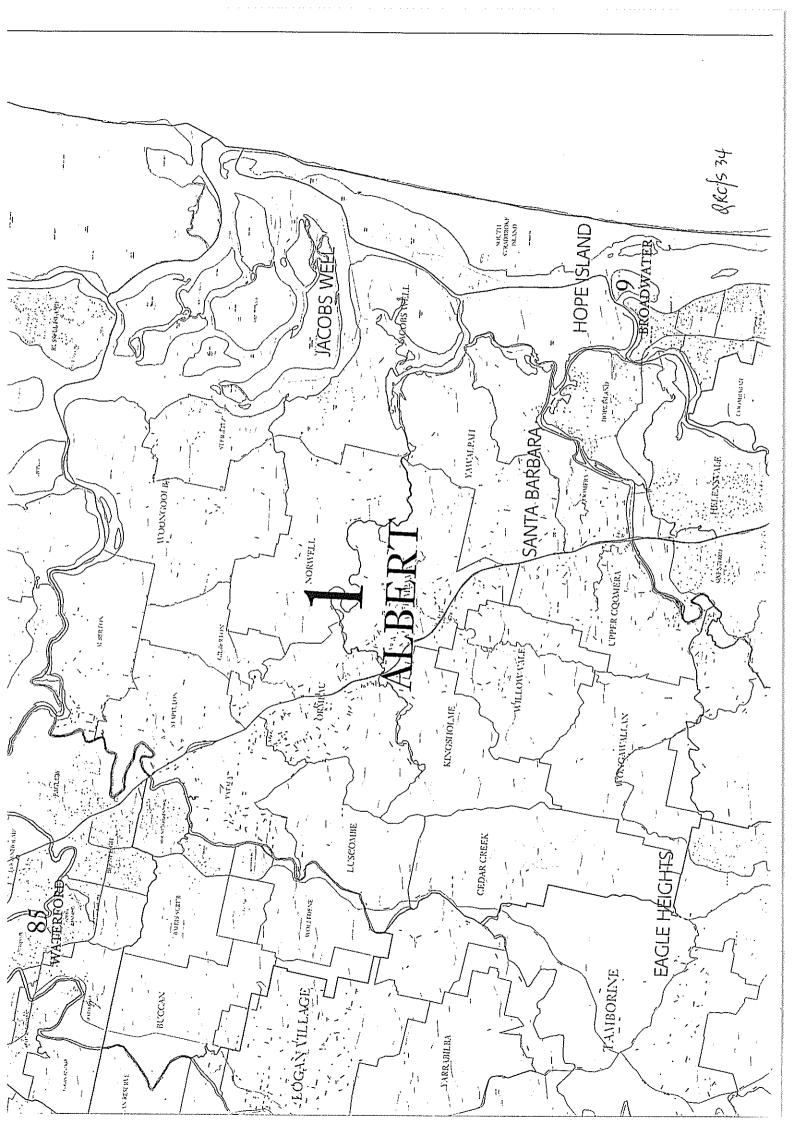


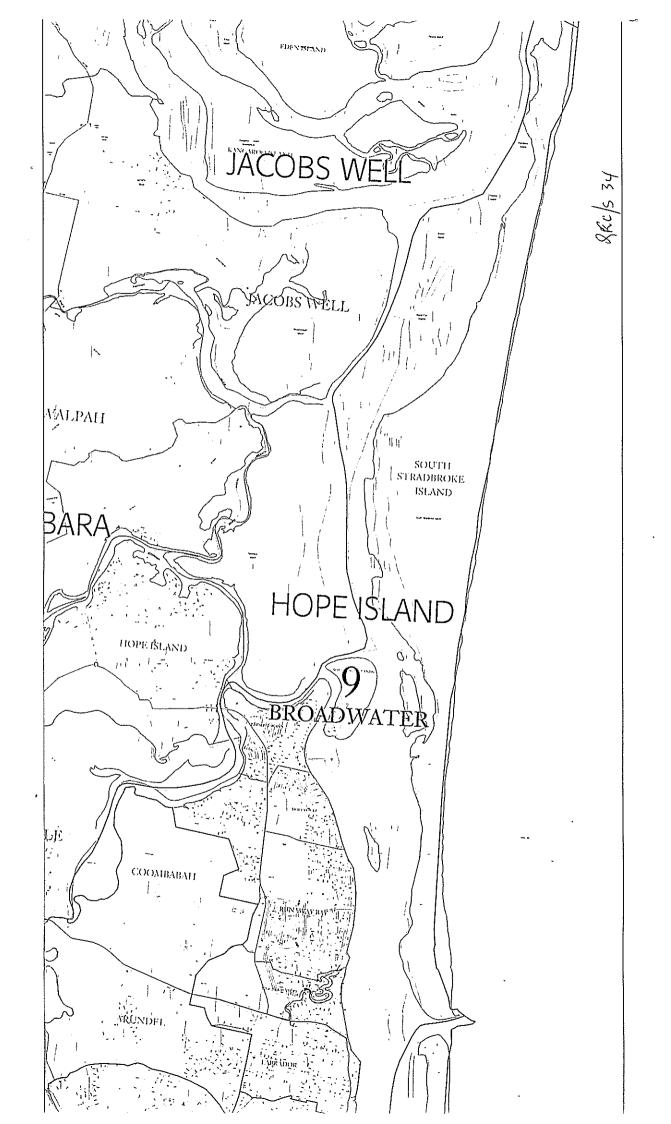


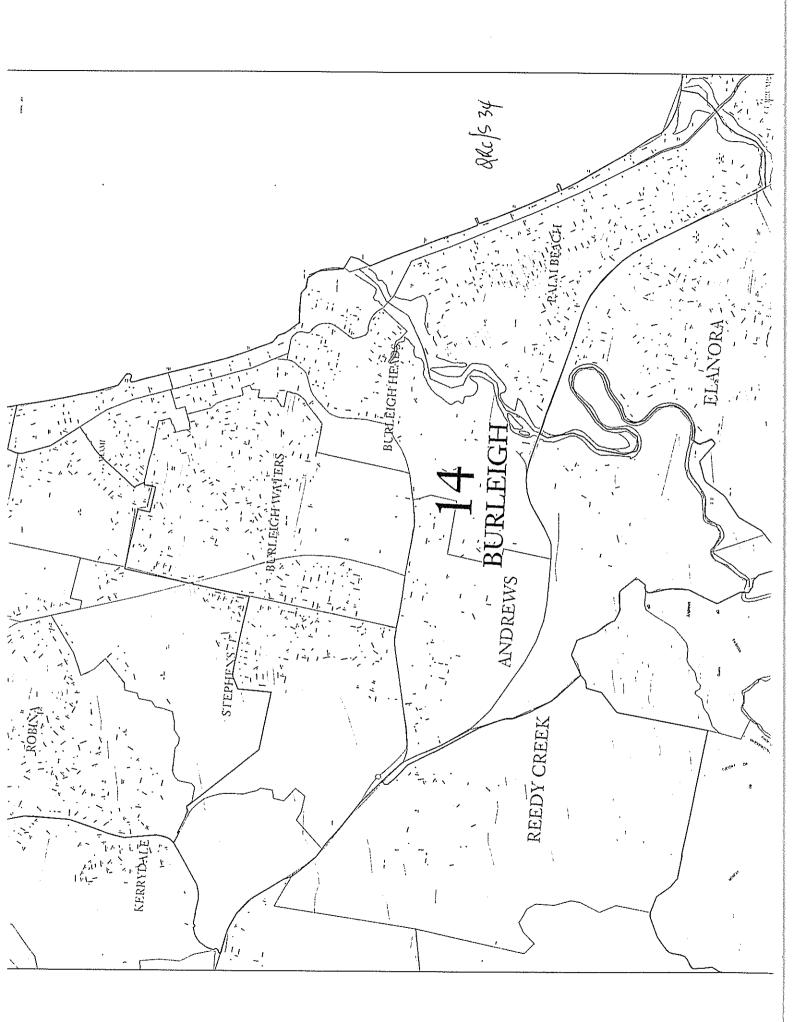
;

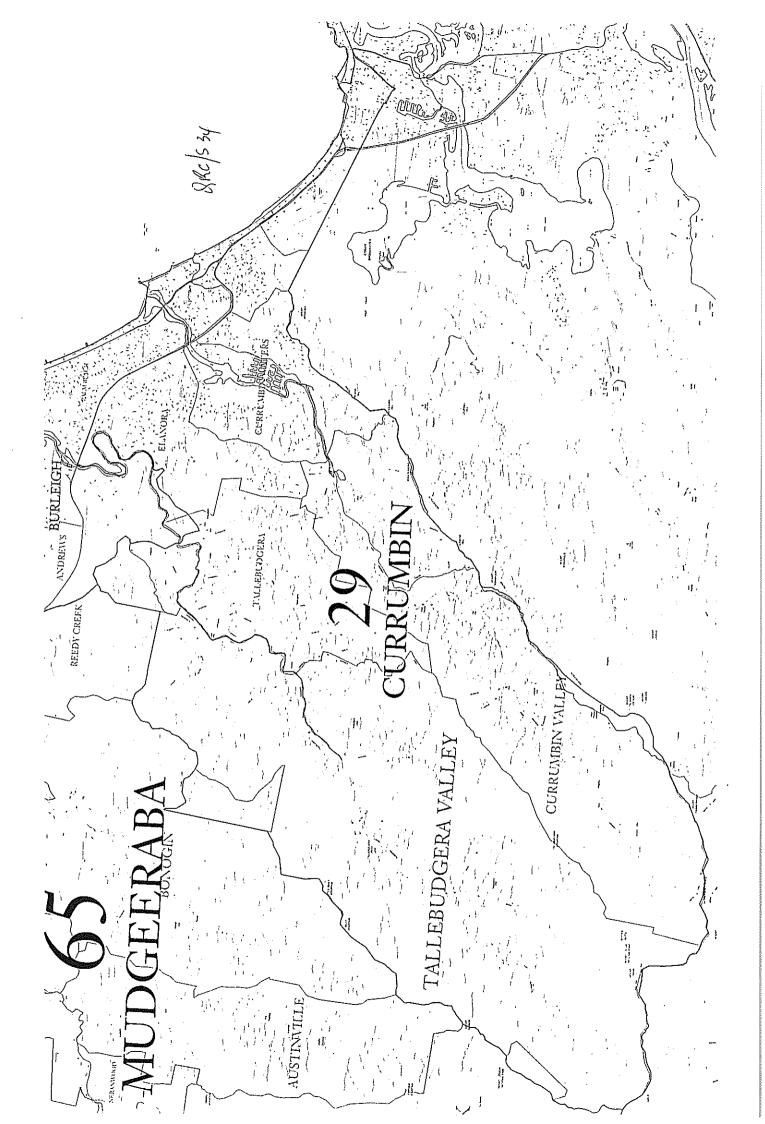


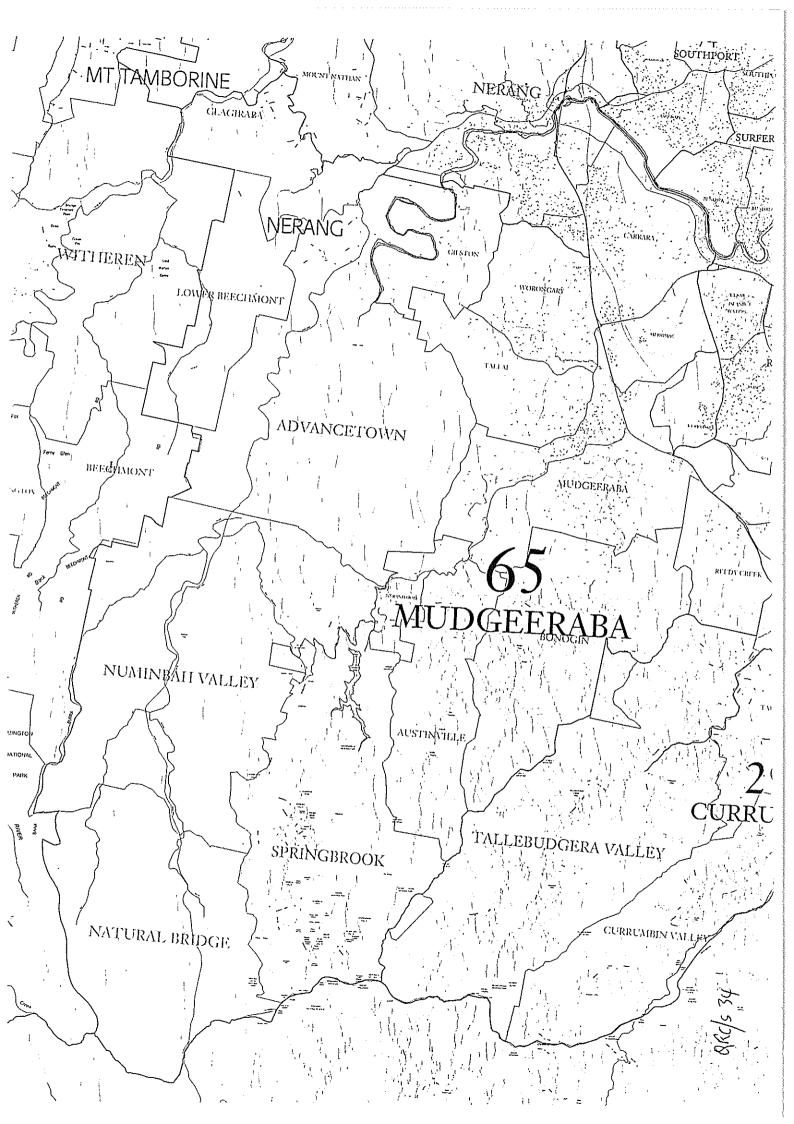


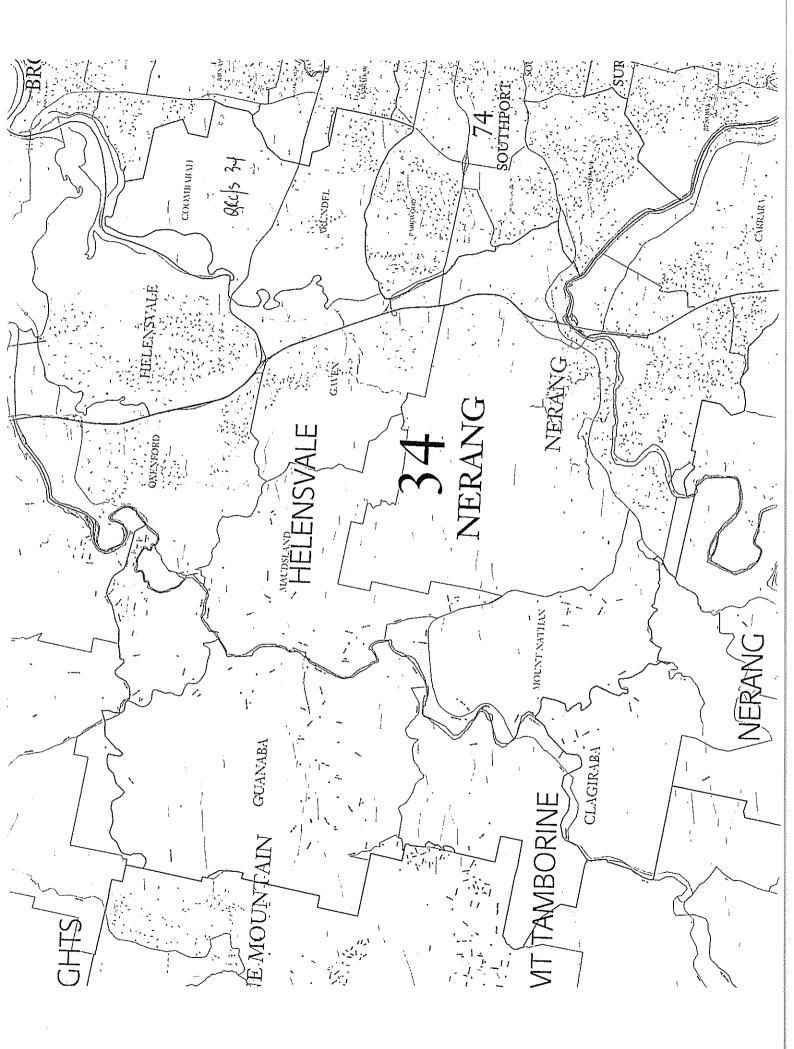


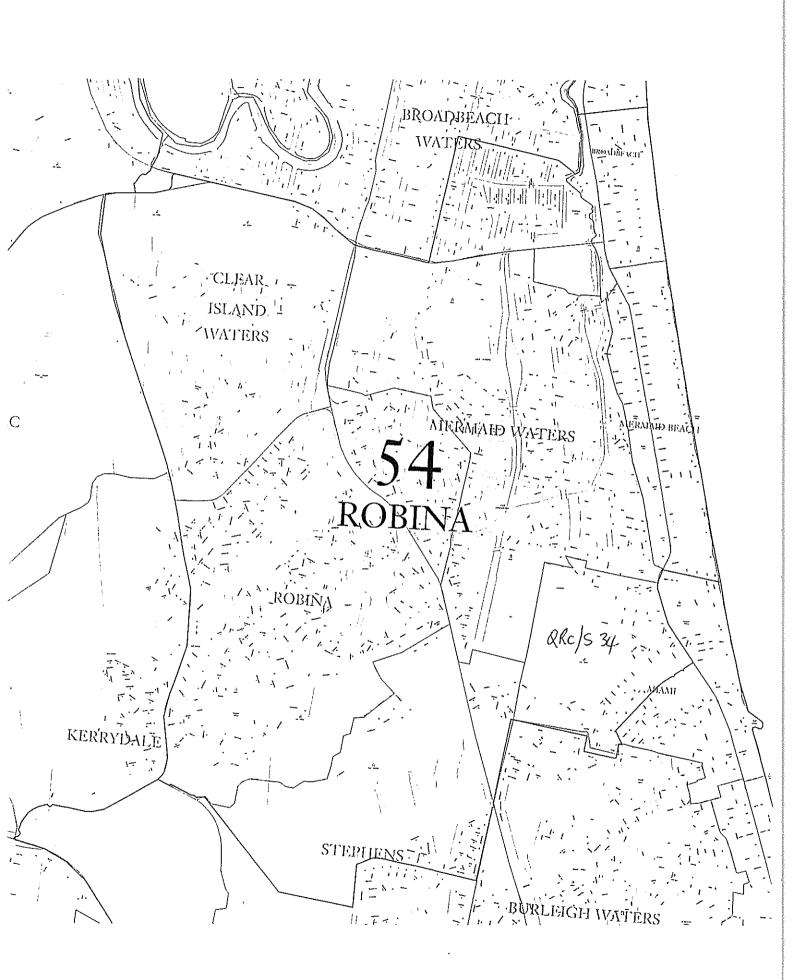


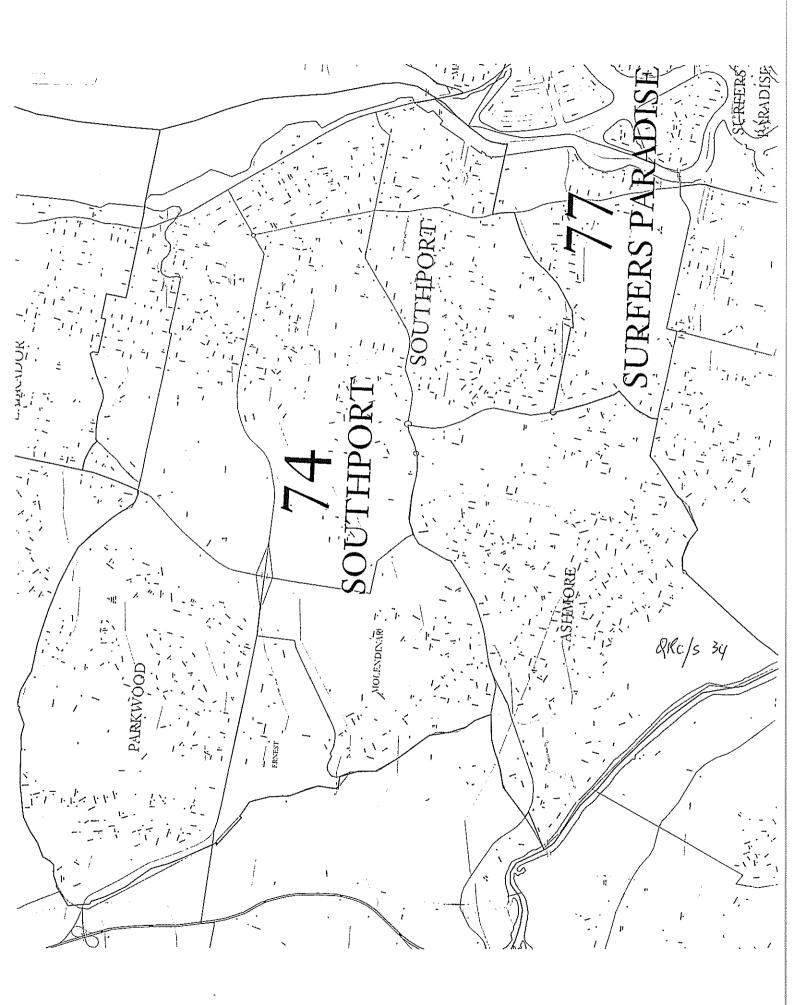


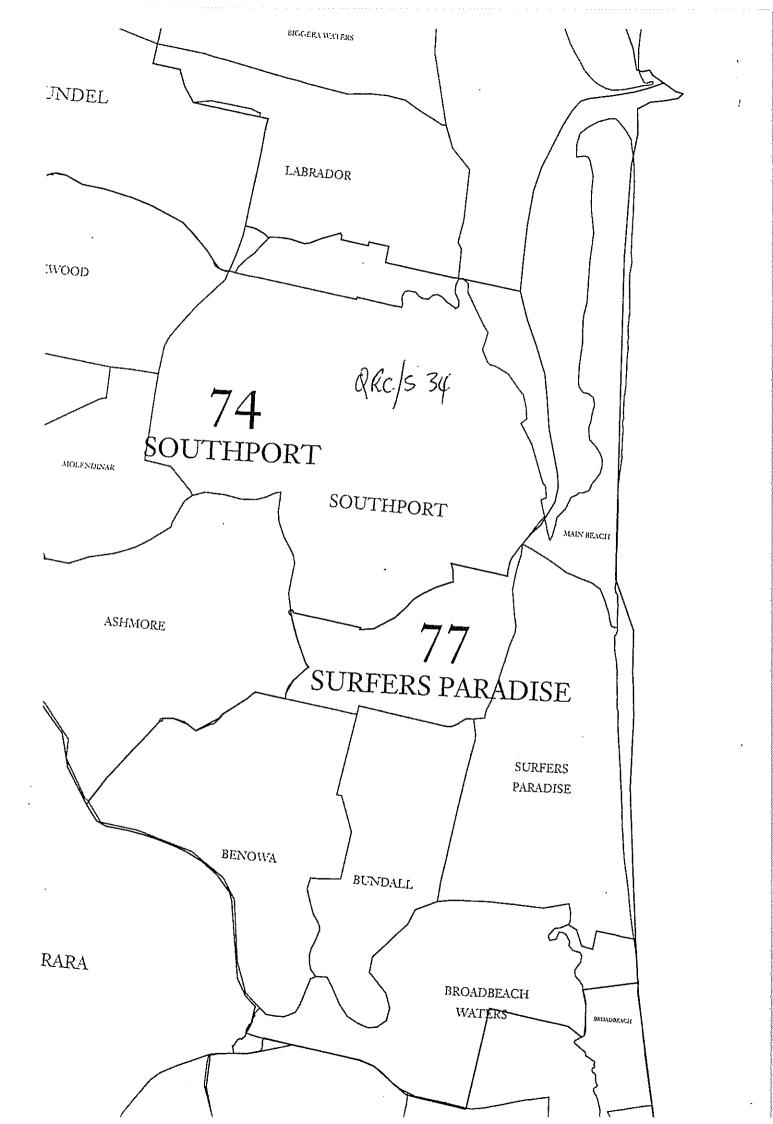


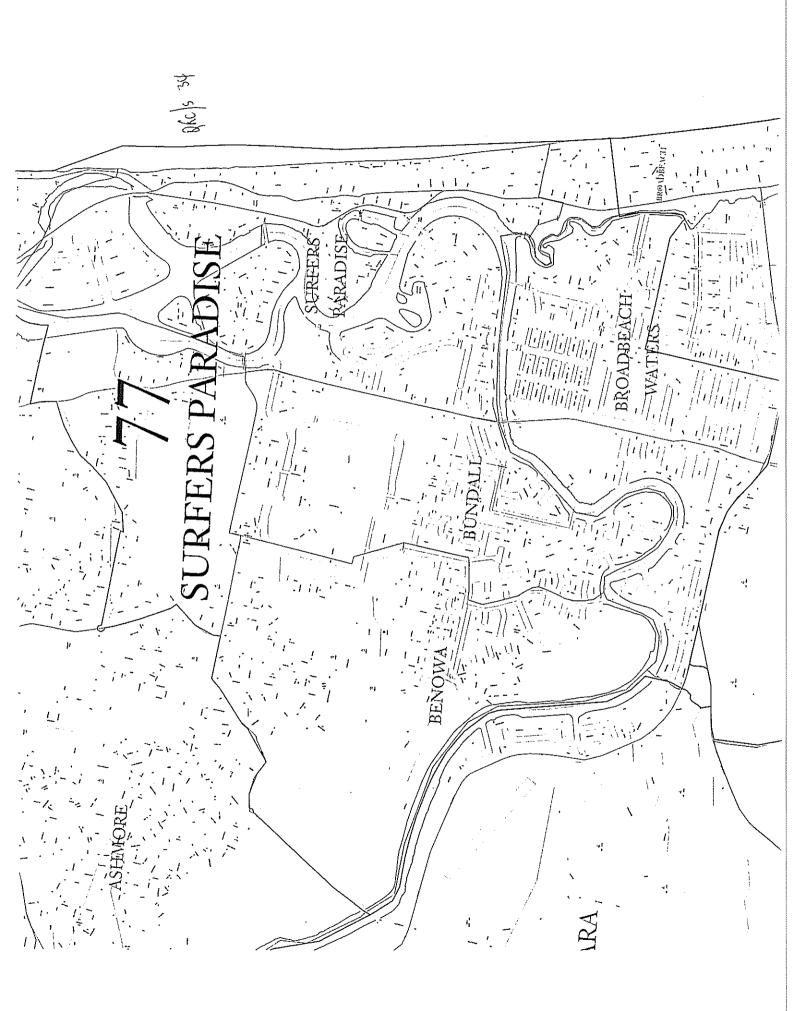


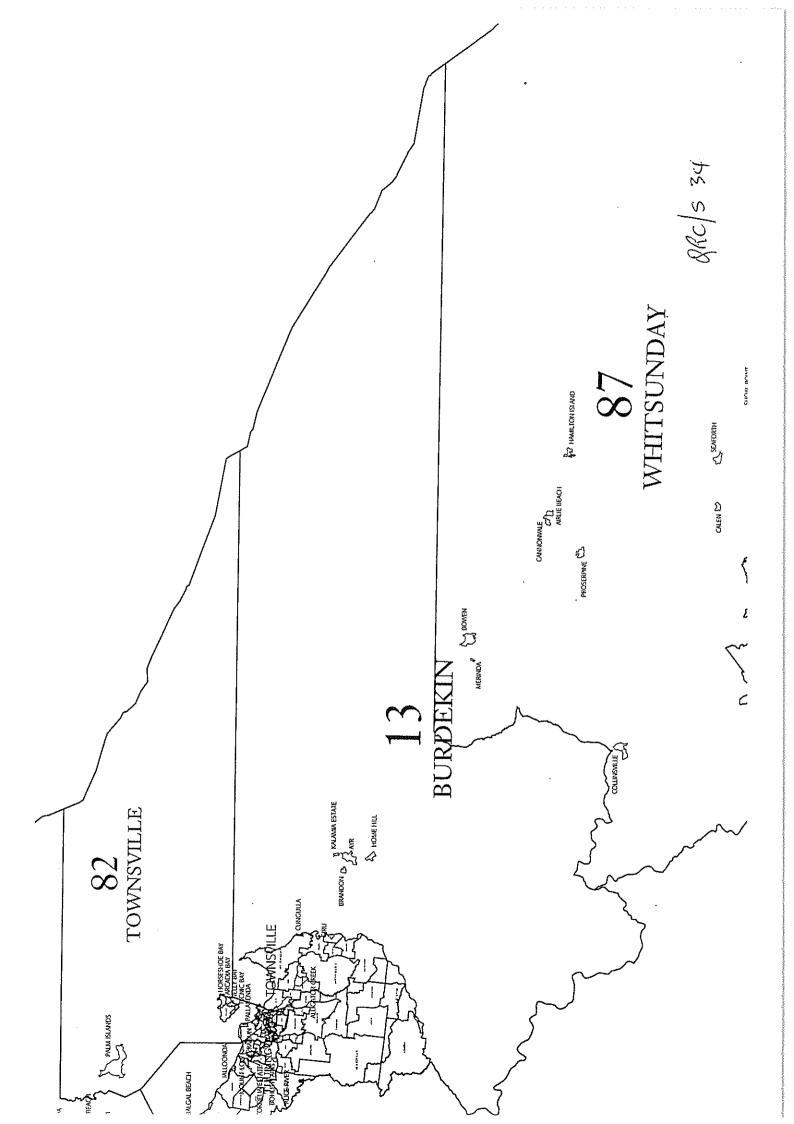


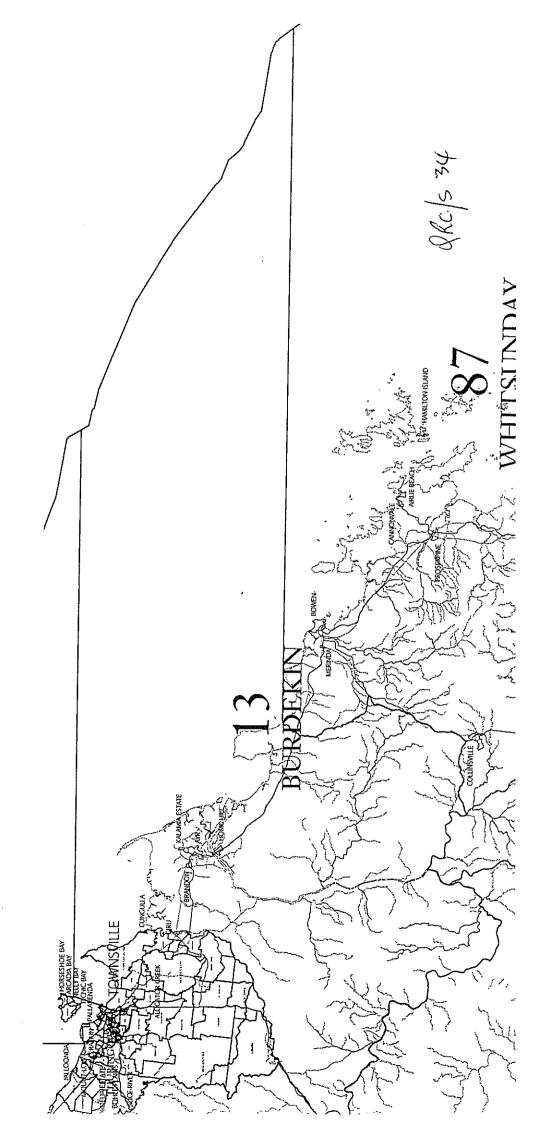


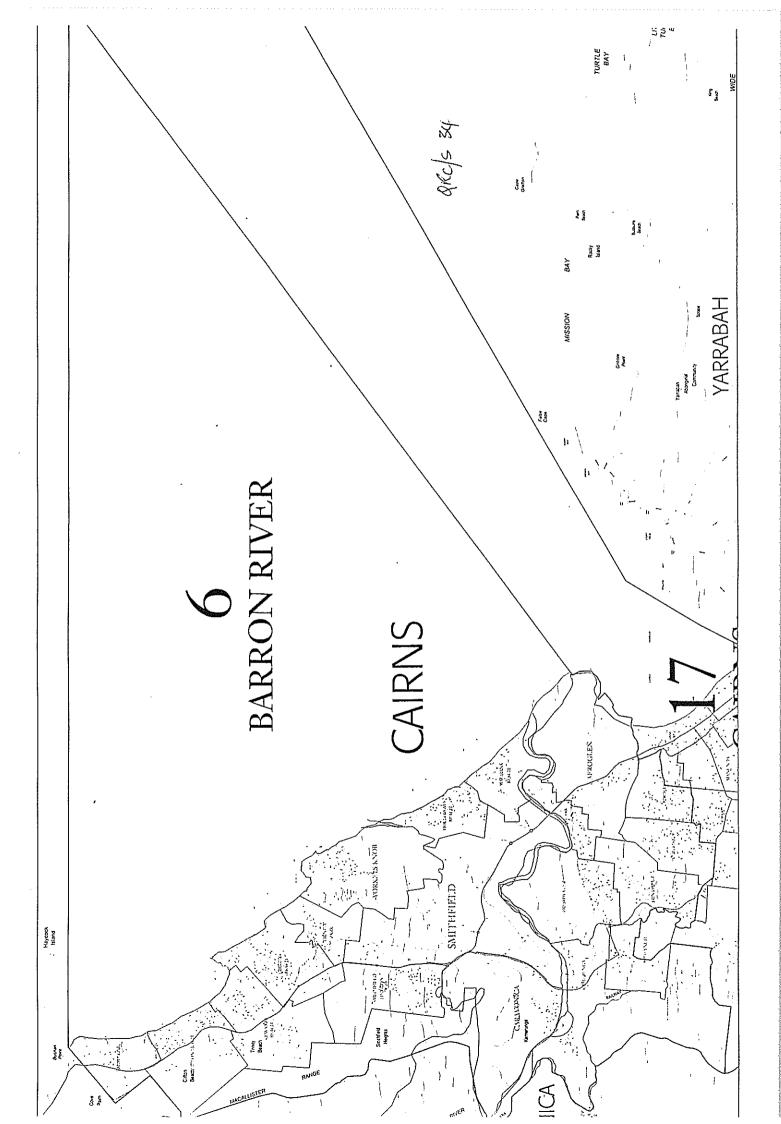


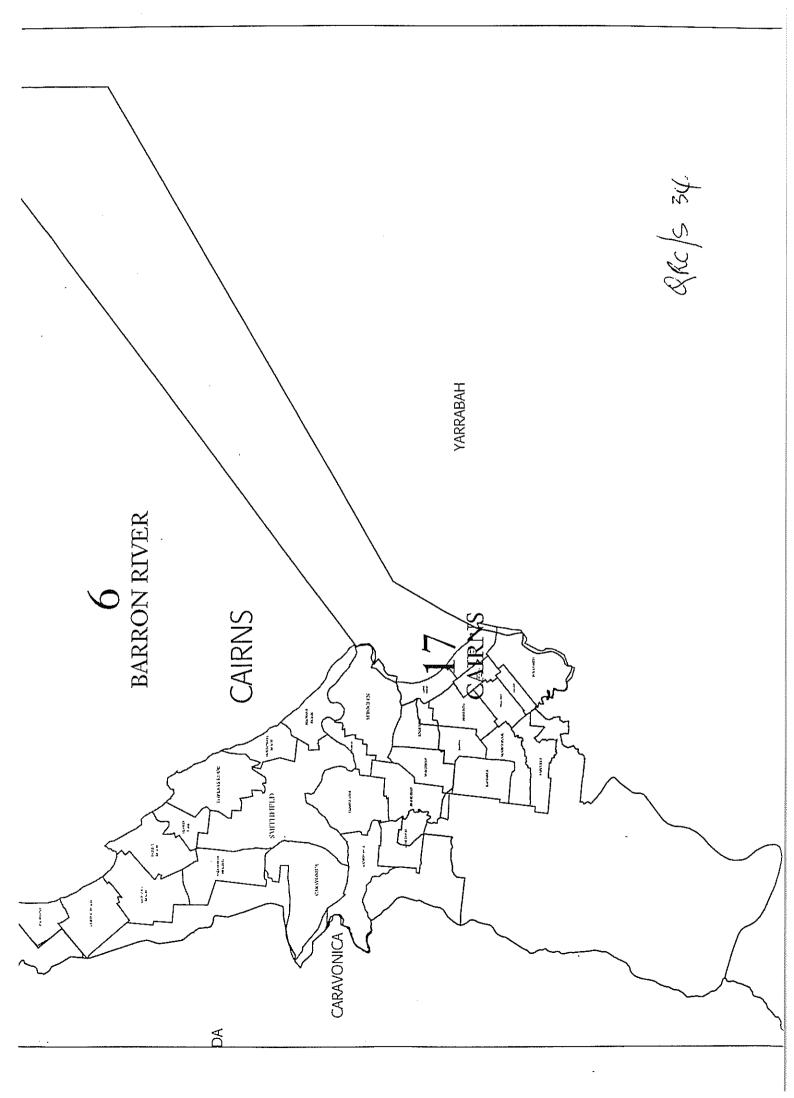


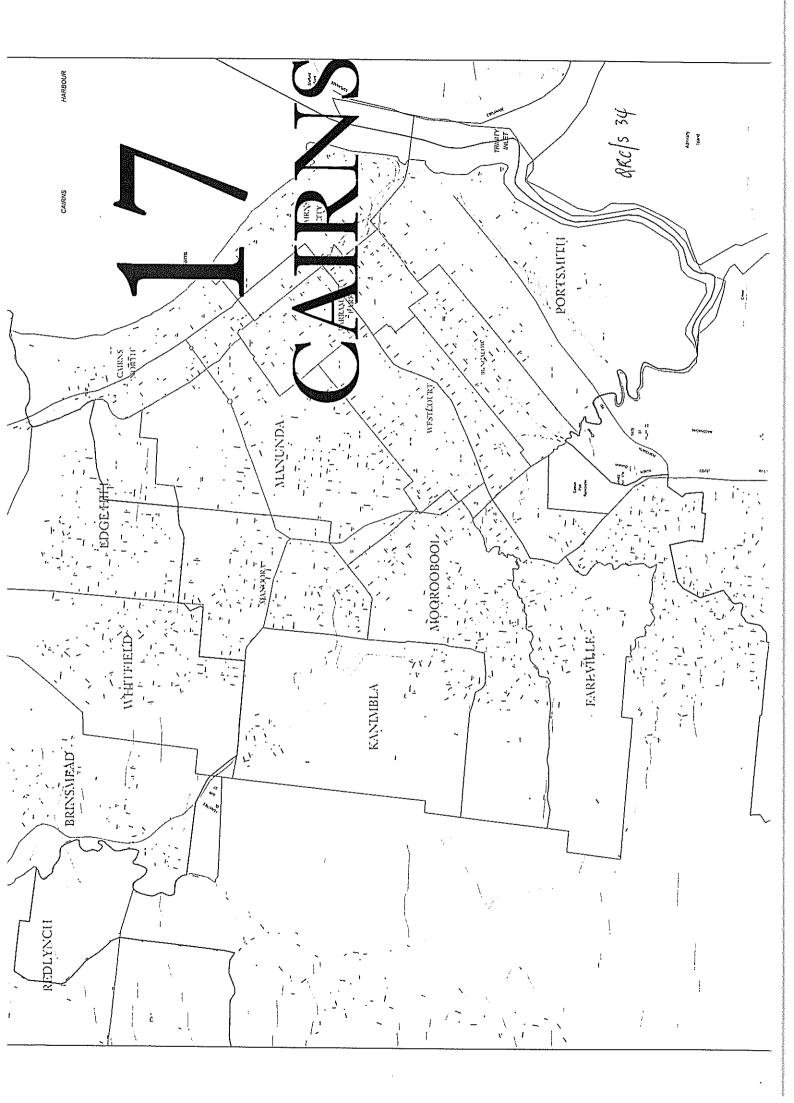


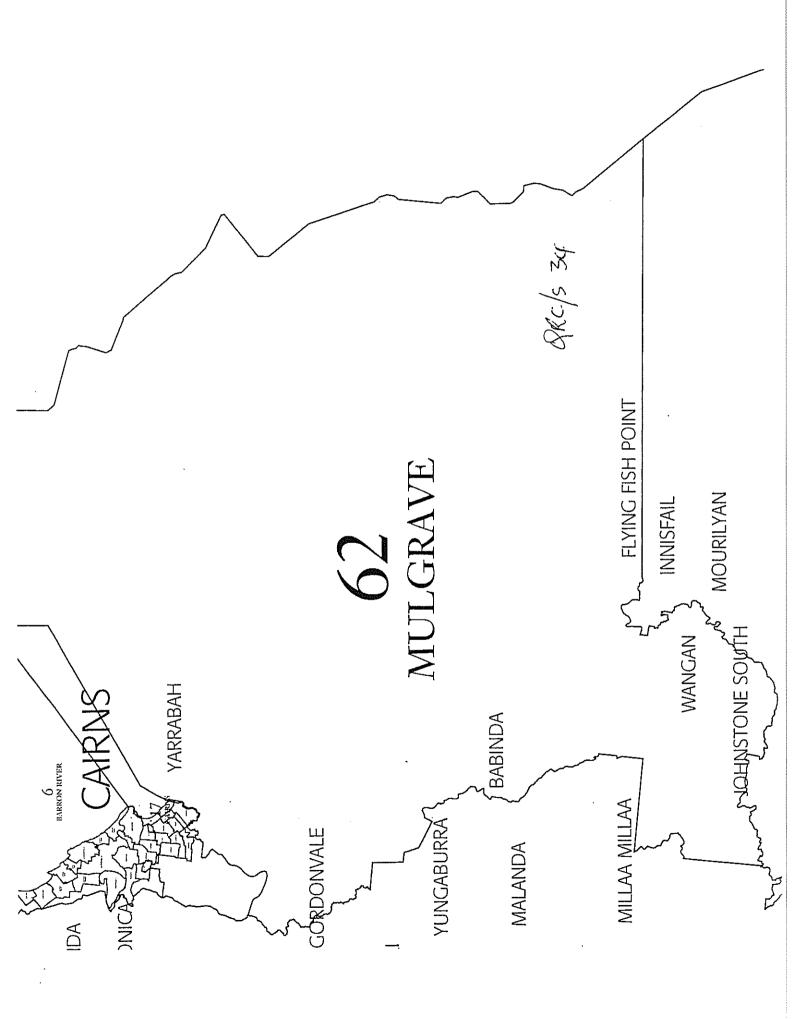


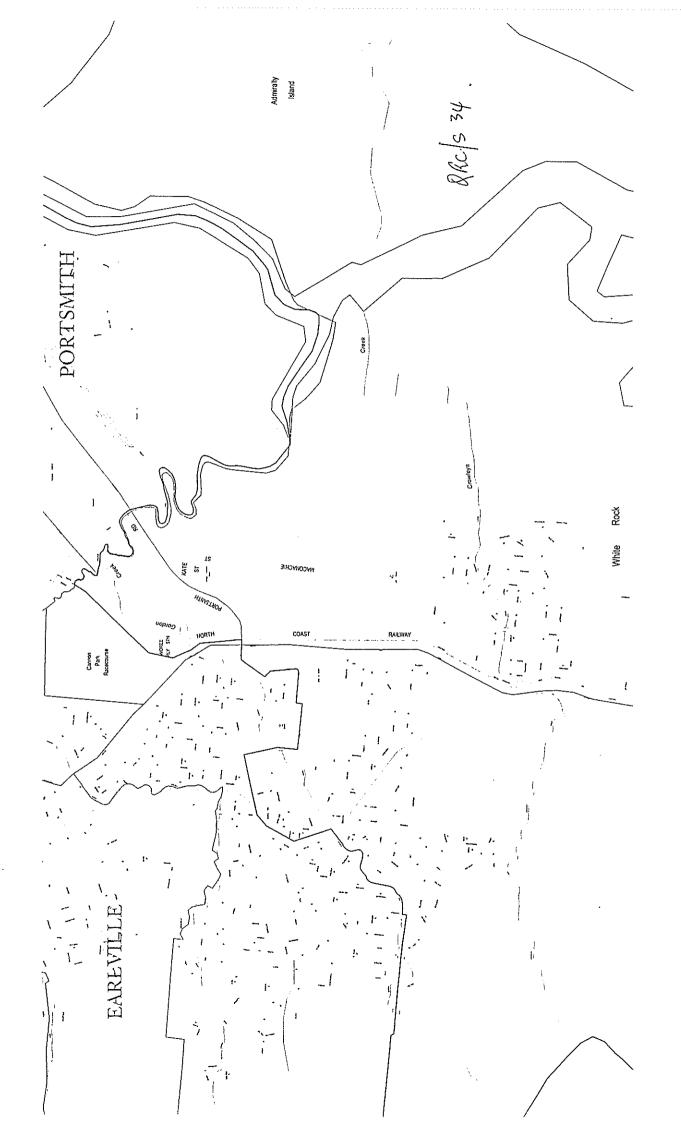


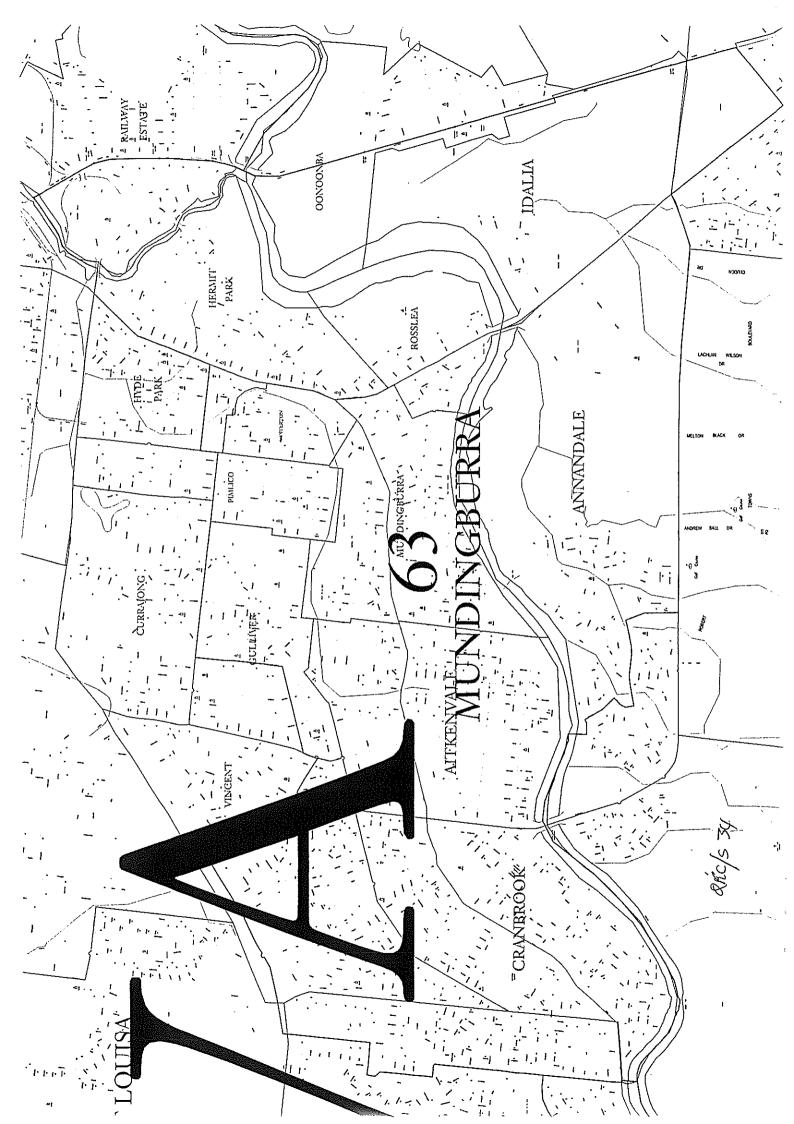


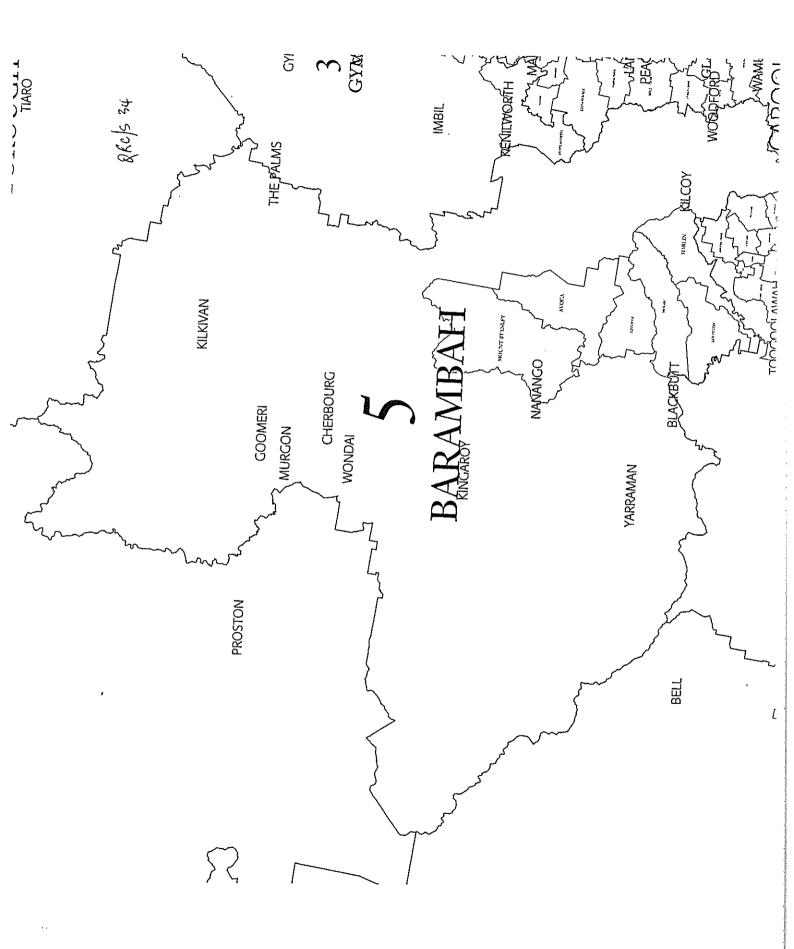


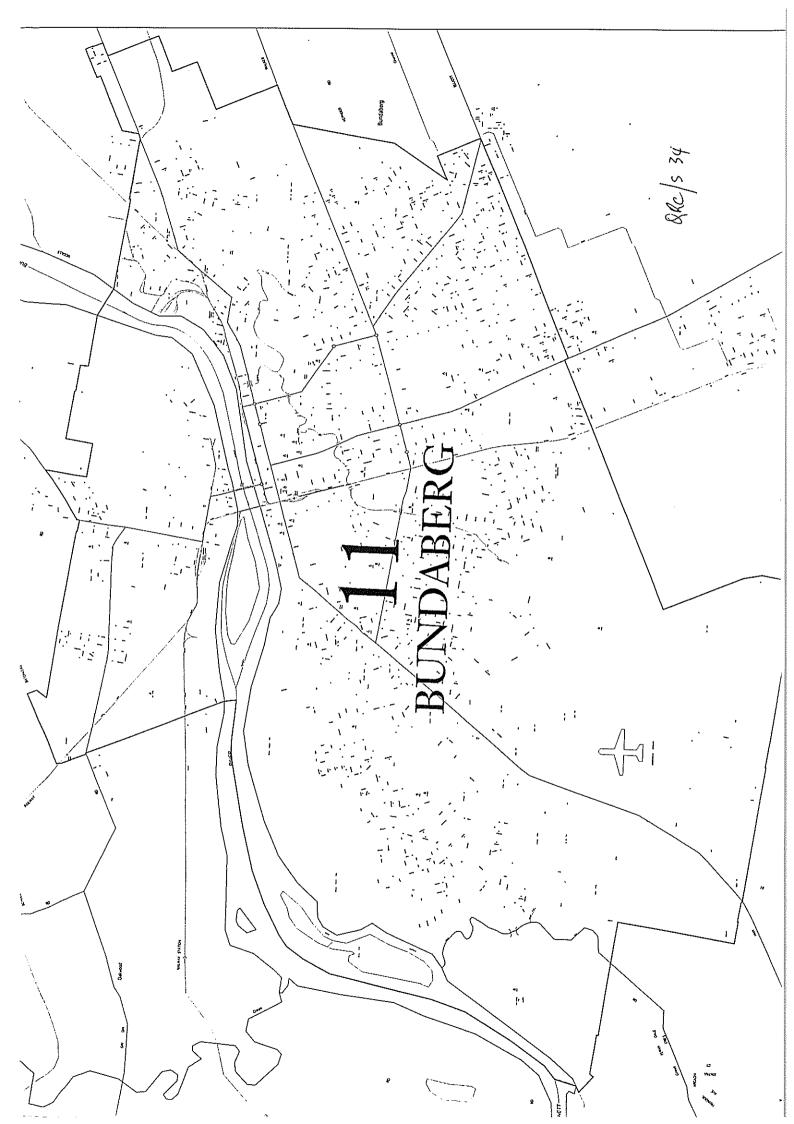


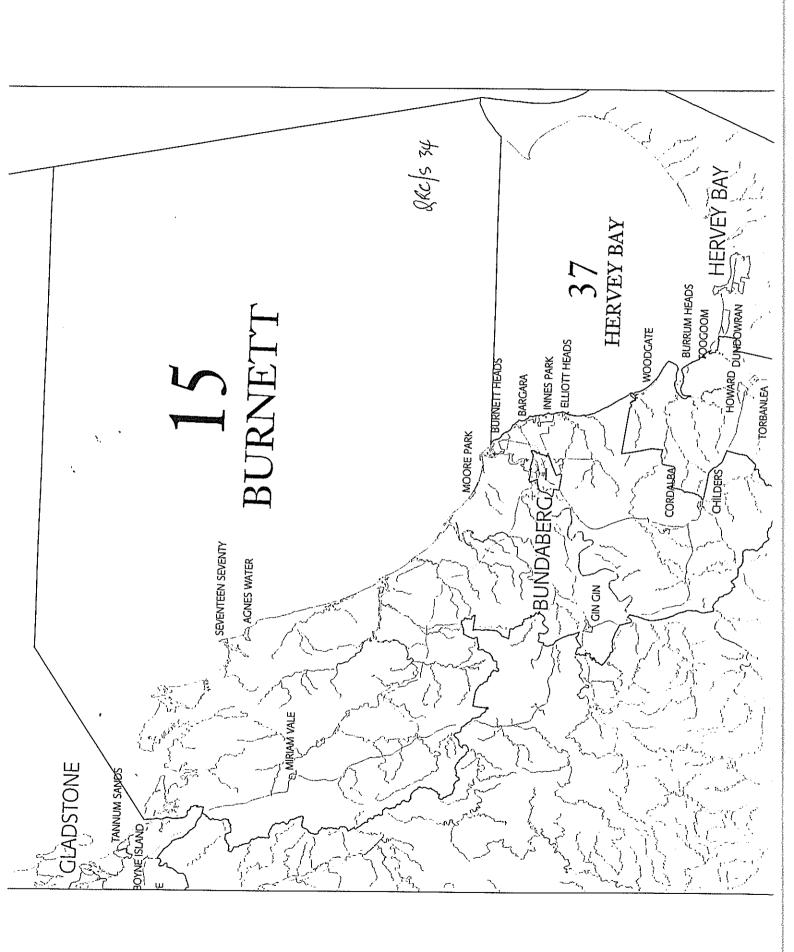


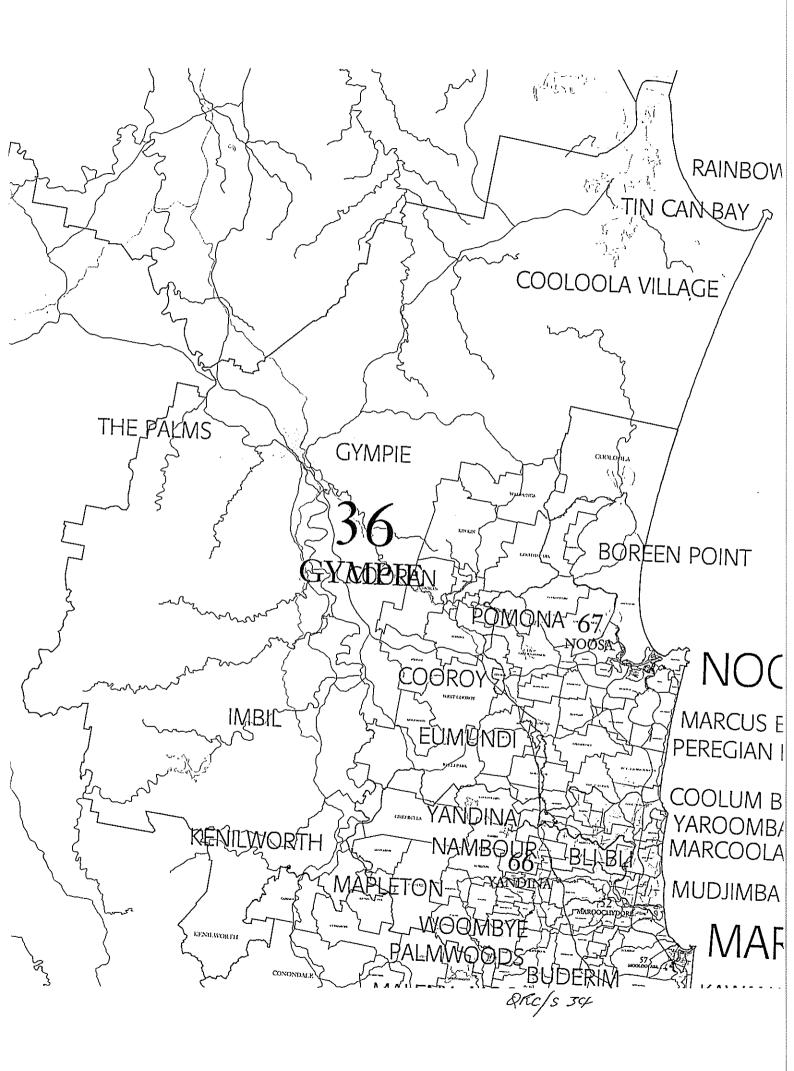




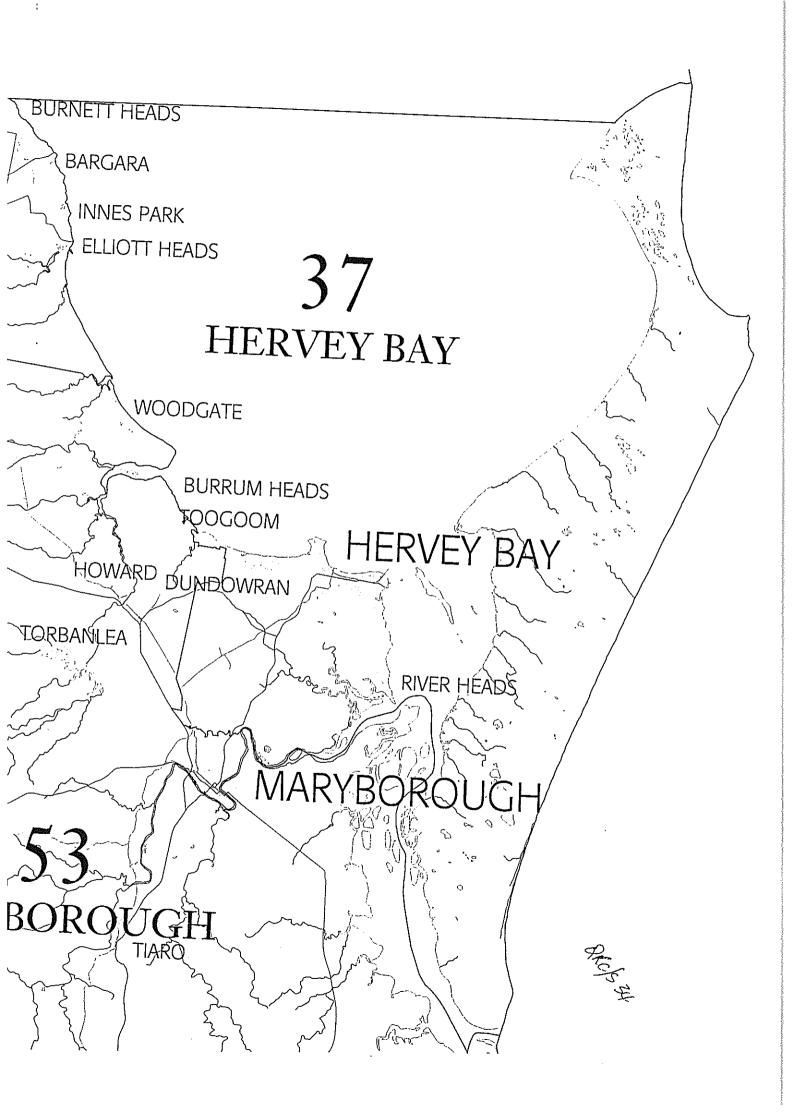


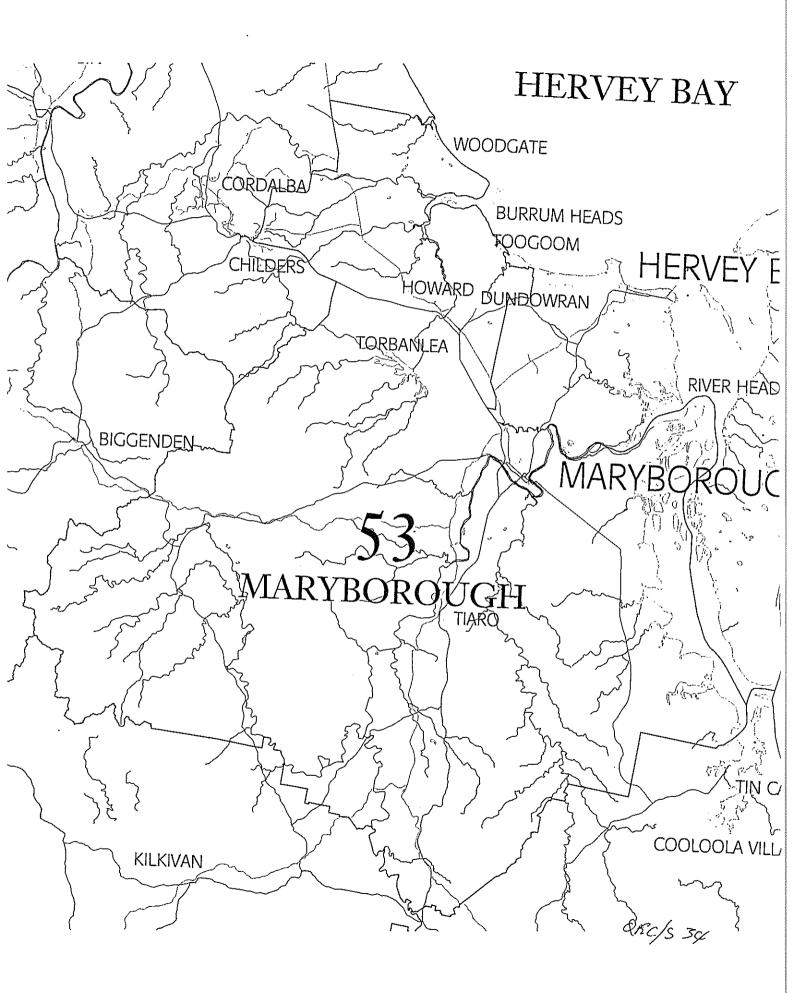




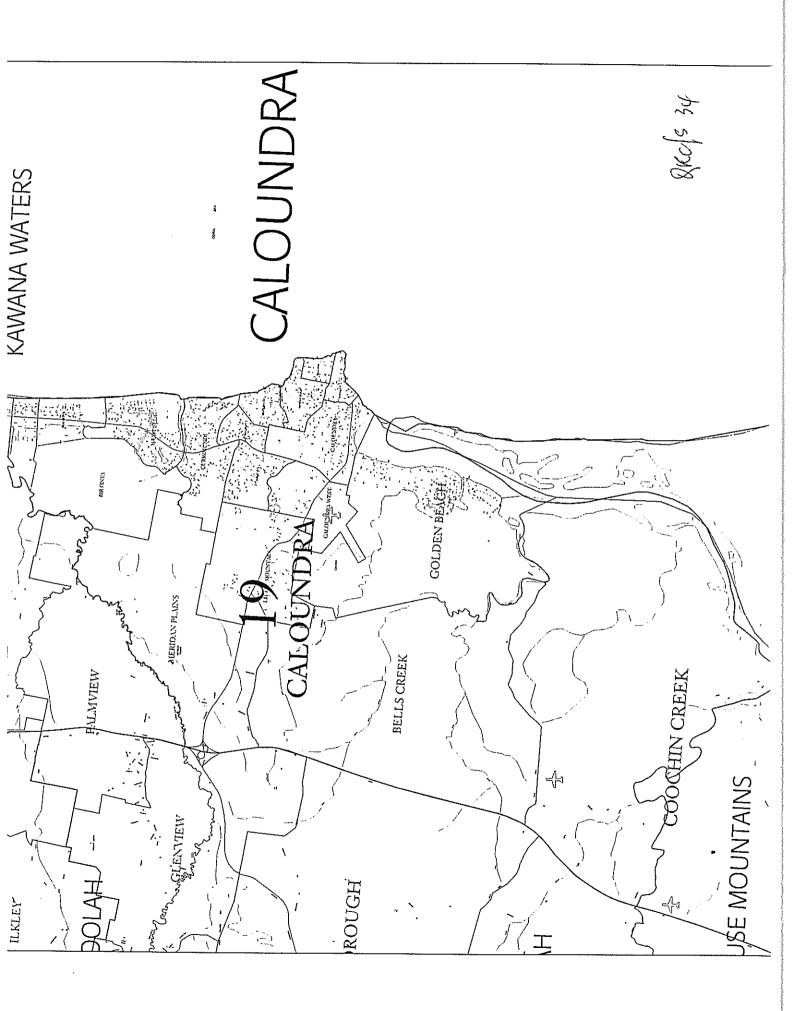


t








;






























GREENSLOPES Ξ ŧ CARINA HEIG -HOLLAND PARRAGINDT Τ. MQÚNT GRÁVATŤ EAST MOUNT GRAVATE 3-1. NATHAN يد ر ا Ļ QKC: IIDDED 34














THORNE GREENSLOPES ABBA 114 Ļ (F CT 17 GUIG NHC HIL SOLTM BRISBA k S




Ś PARTEL LY GREENSLOPES 'ERI F 1~ 11 YERONG TENNYSON Ξ ARR GINDI YEERONGPILLY Ó MOORDO -----111 + 7 1-1-ROCKSGA NATHA 1 11 Ξ - 1 4 <u>,</u>
















;







































































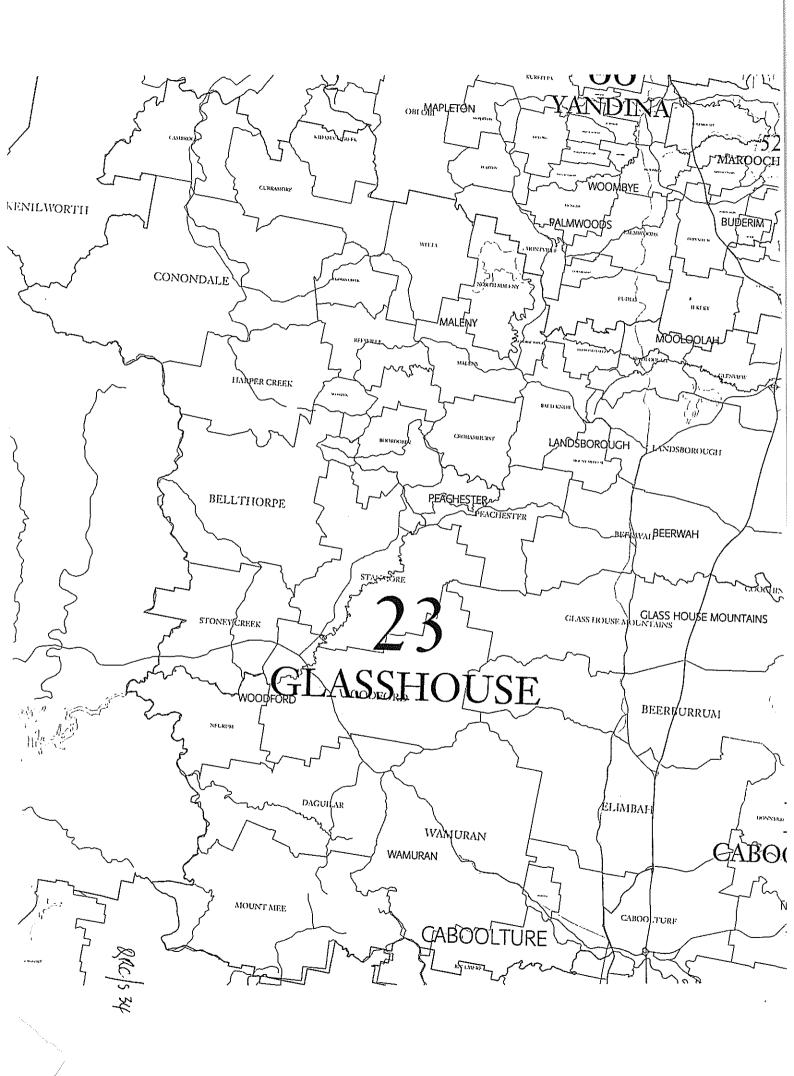
t



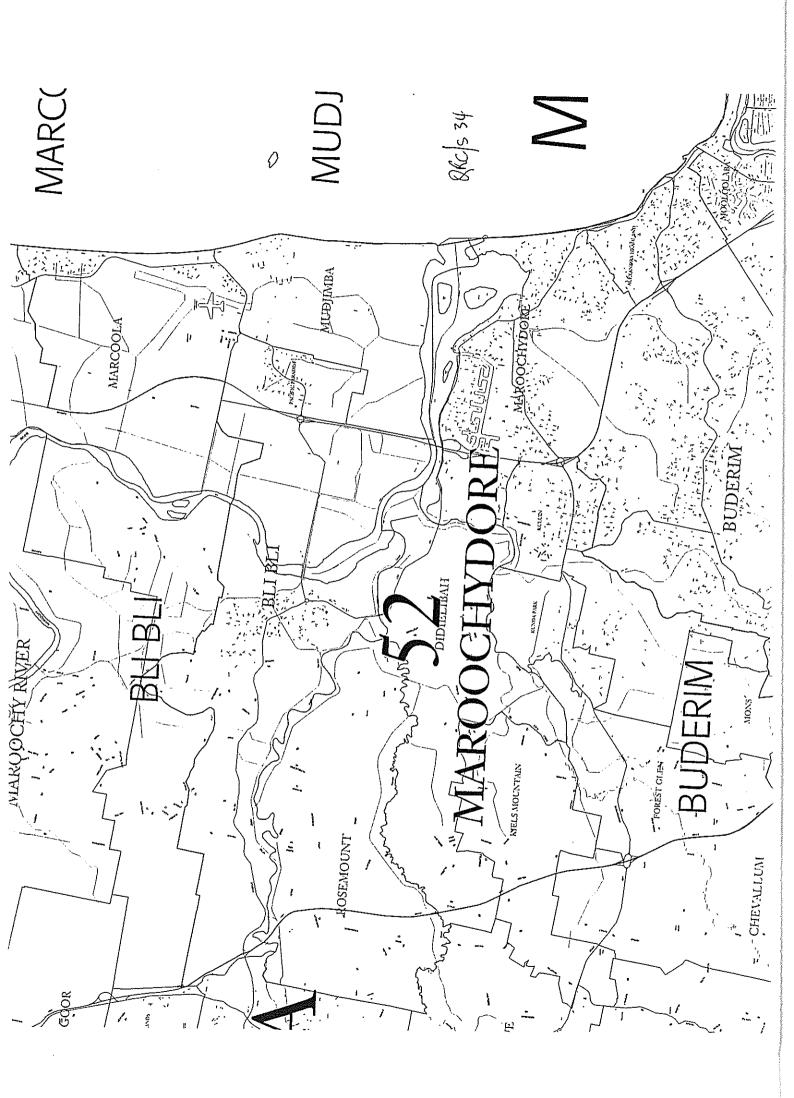


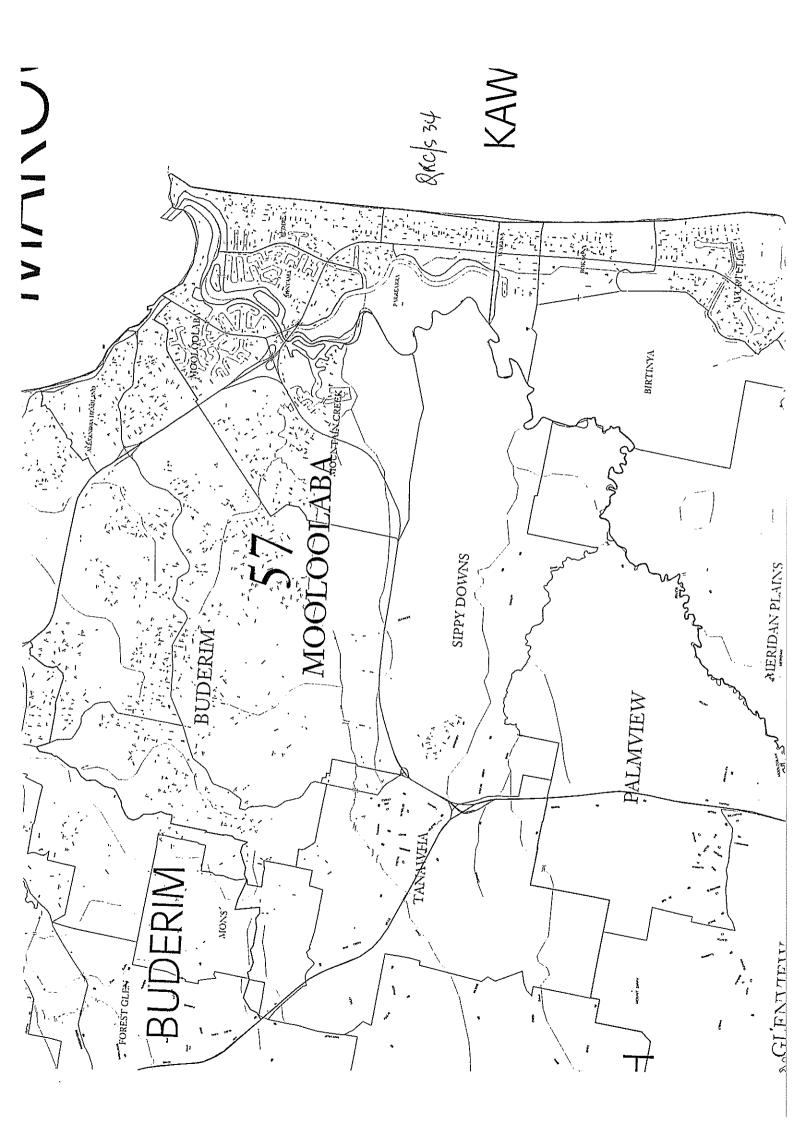
;

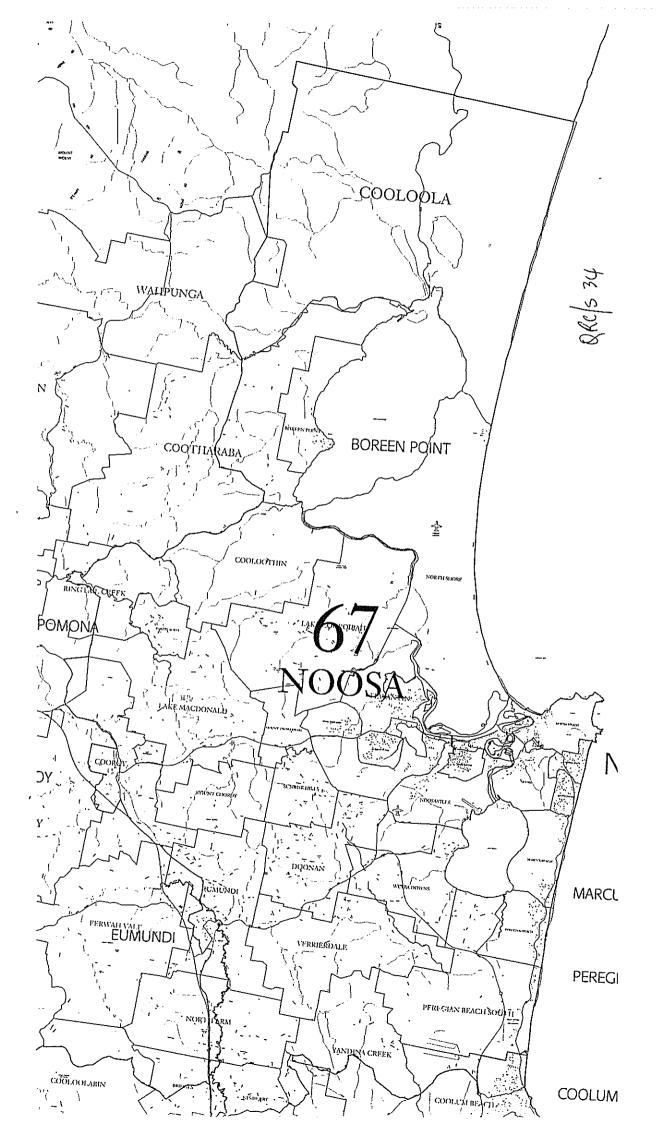


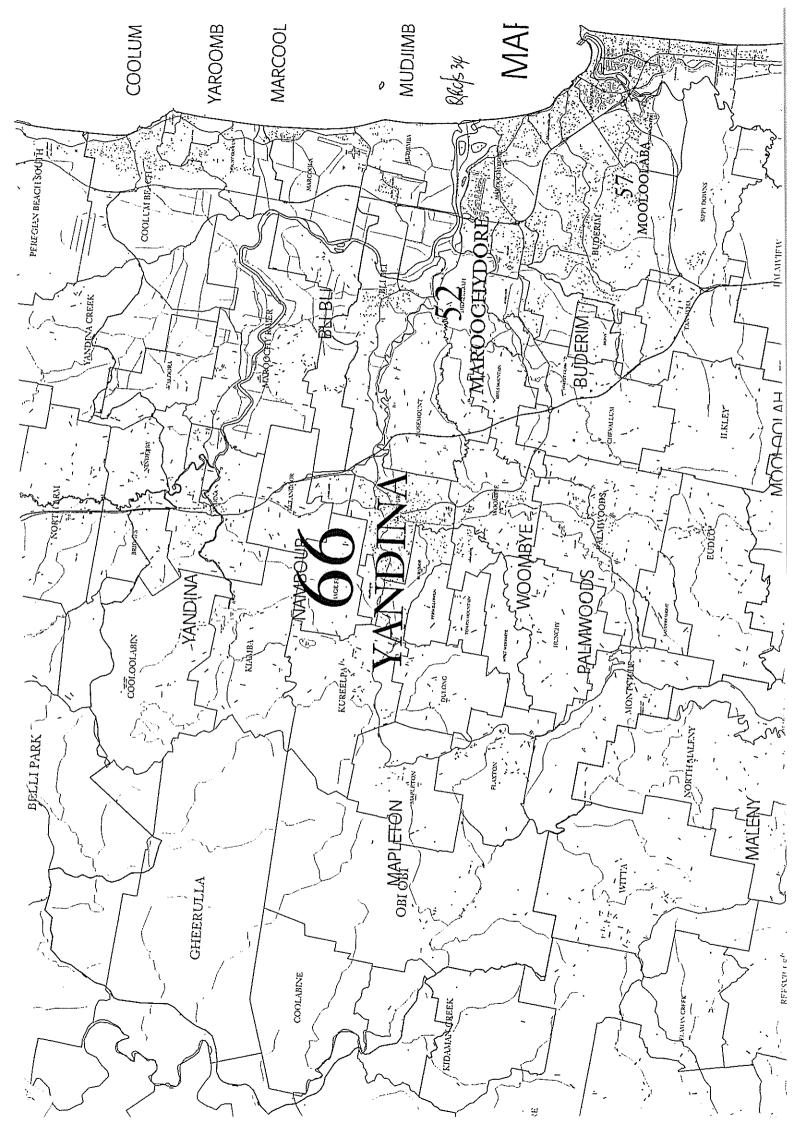


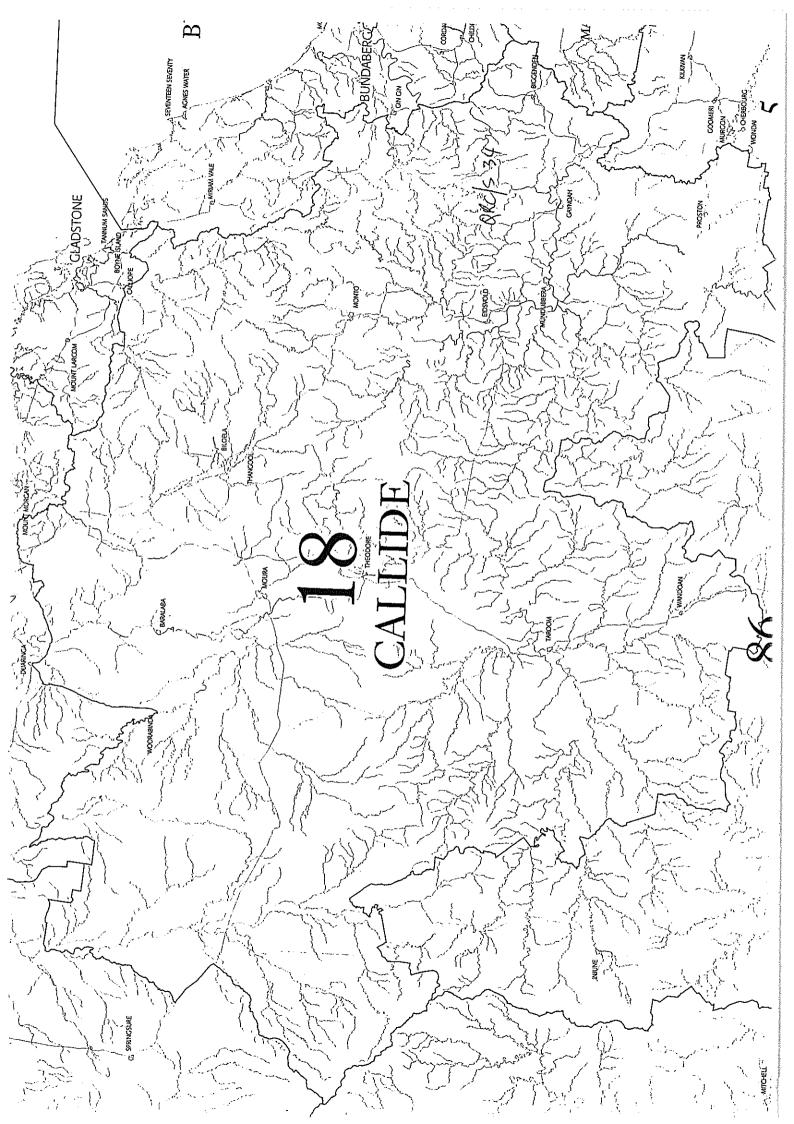
:

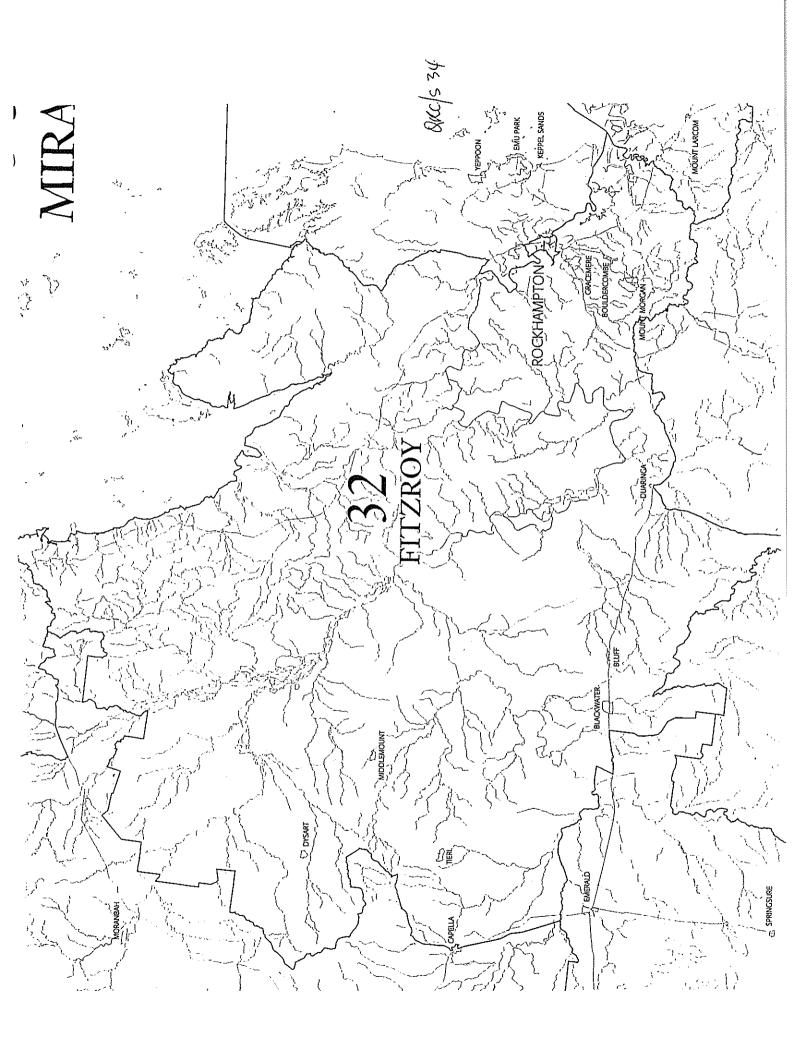


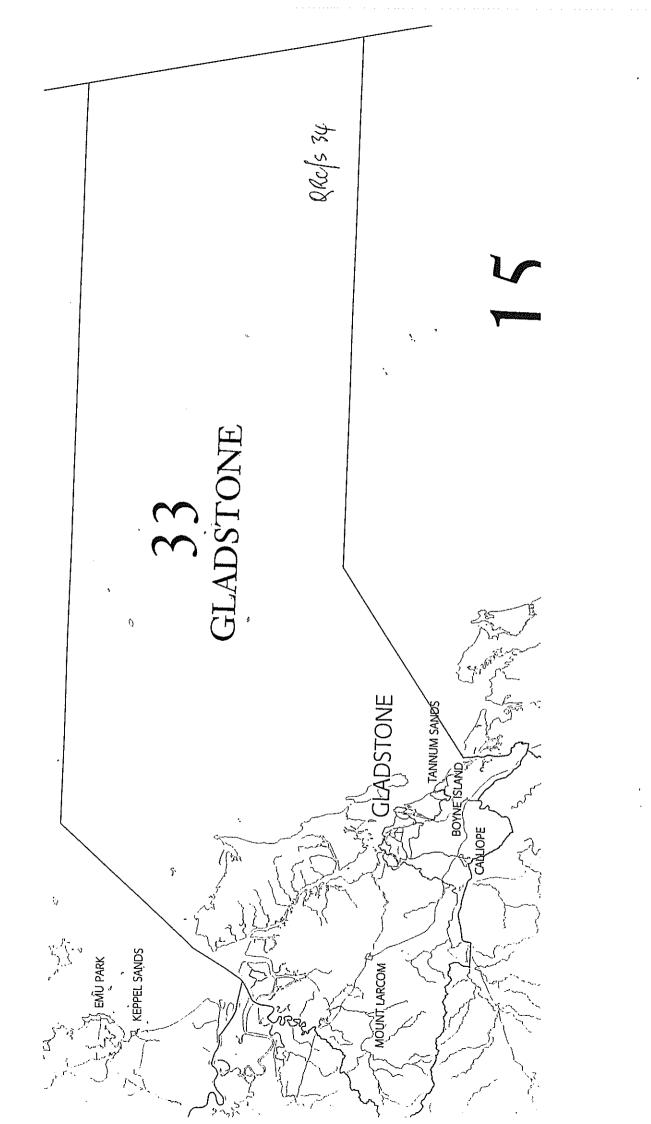


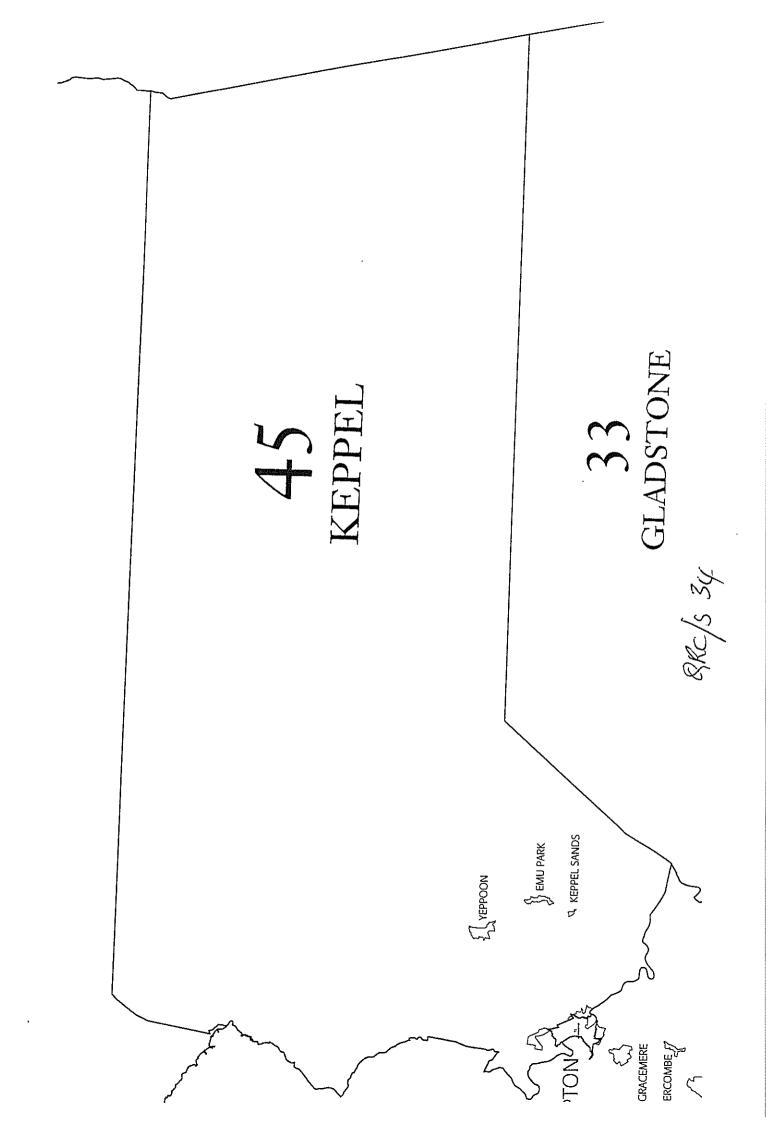


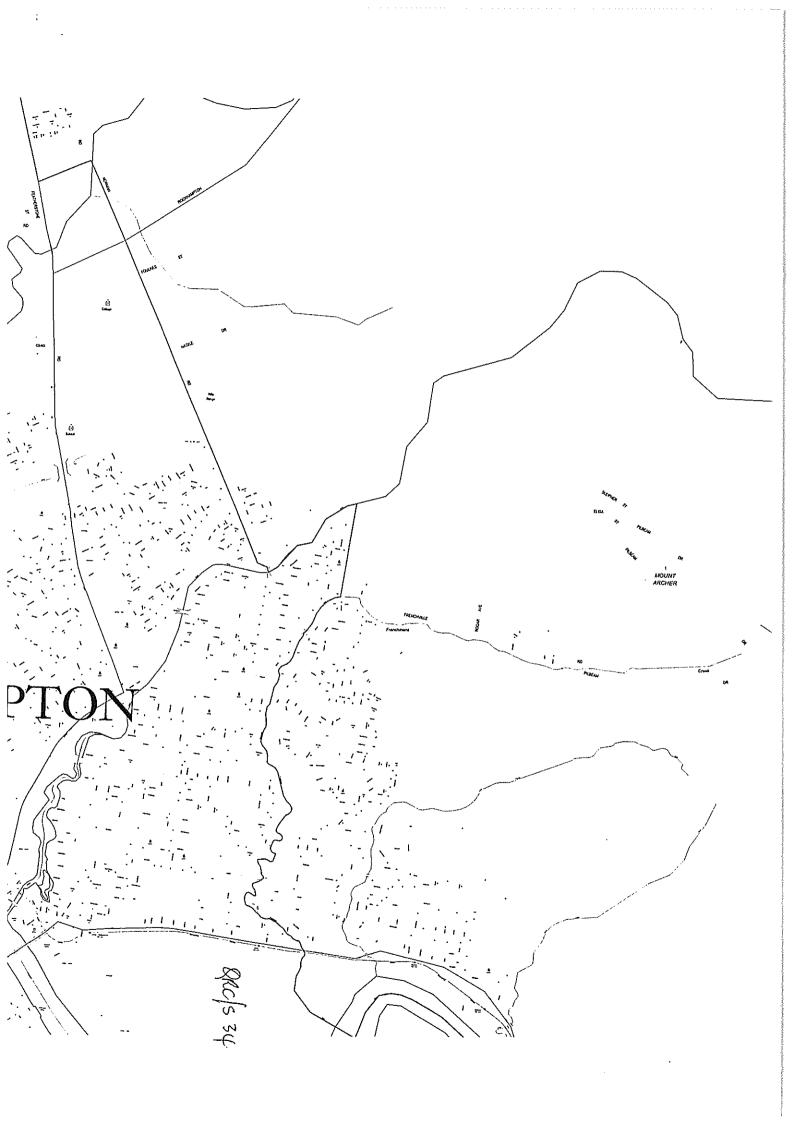


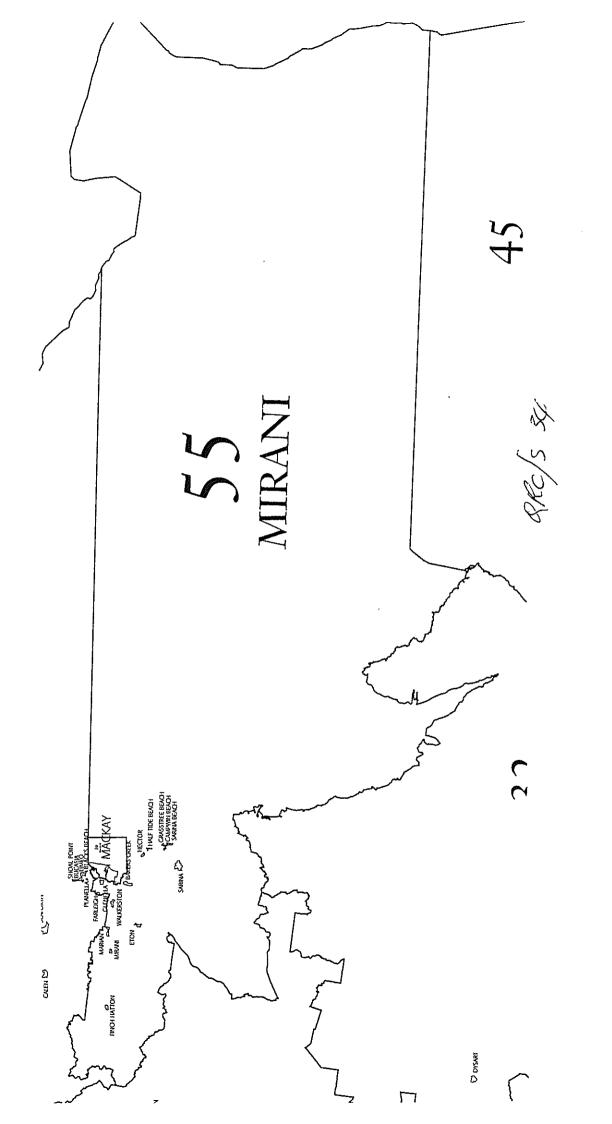




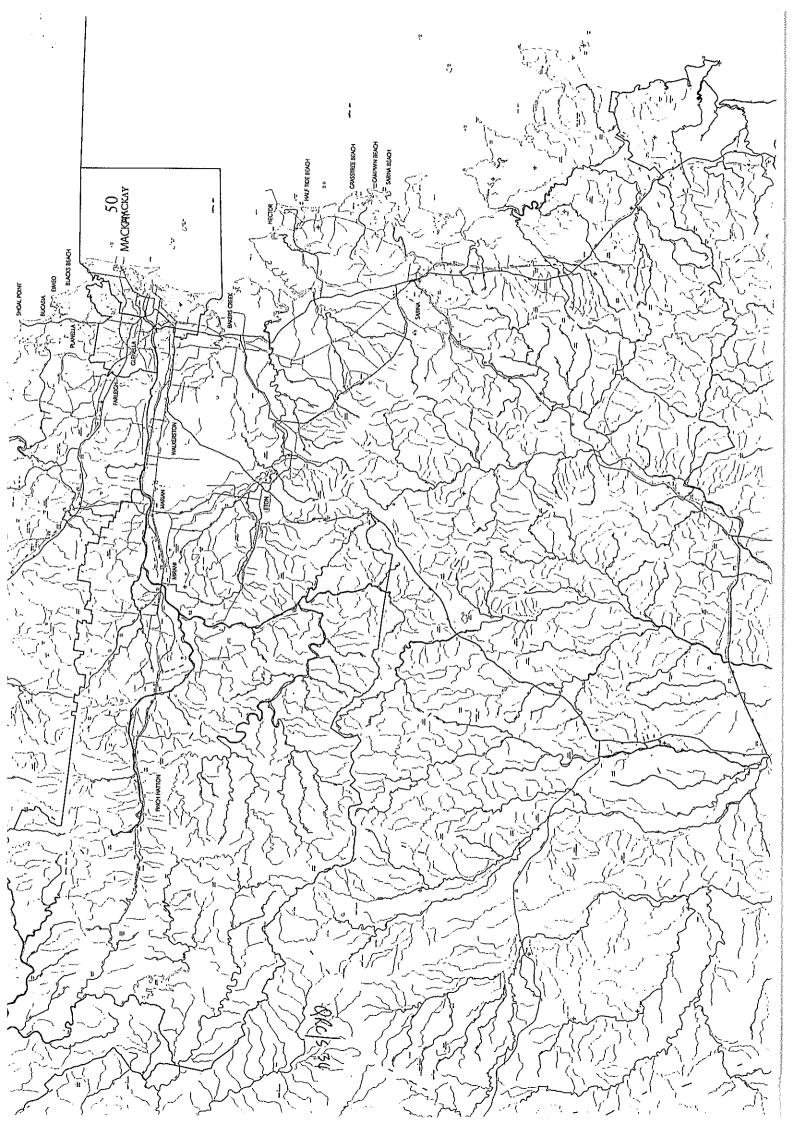


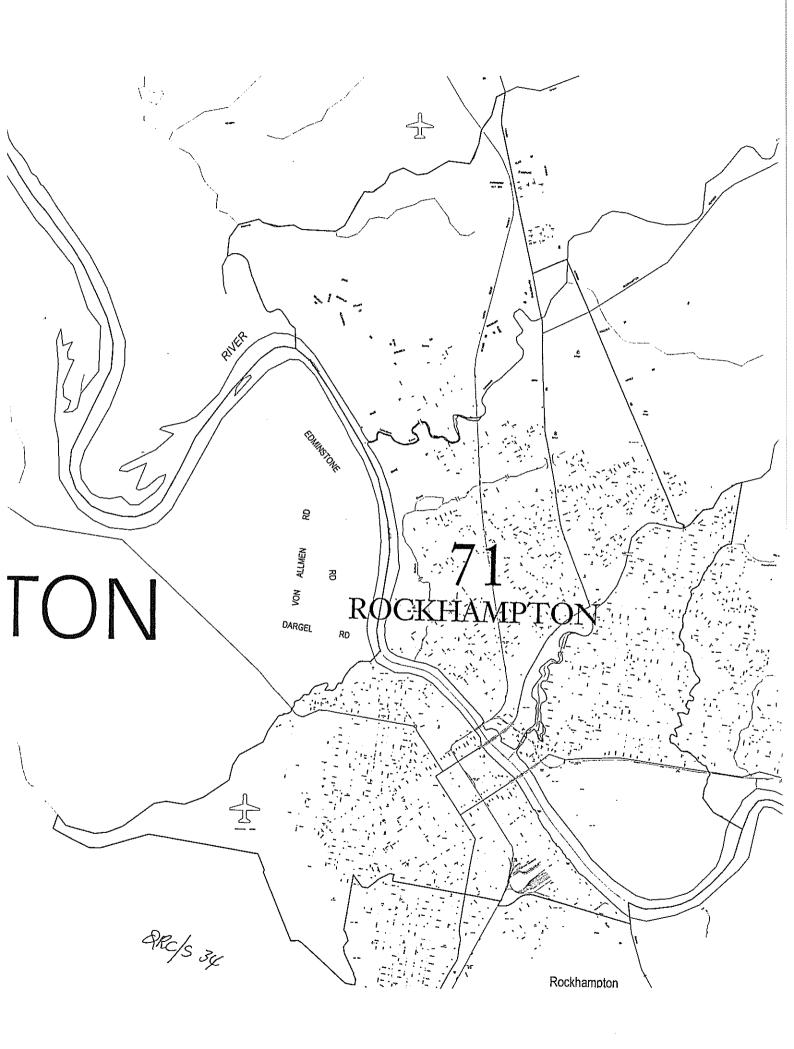




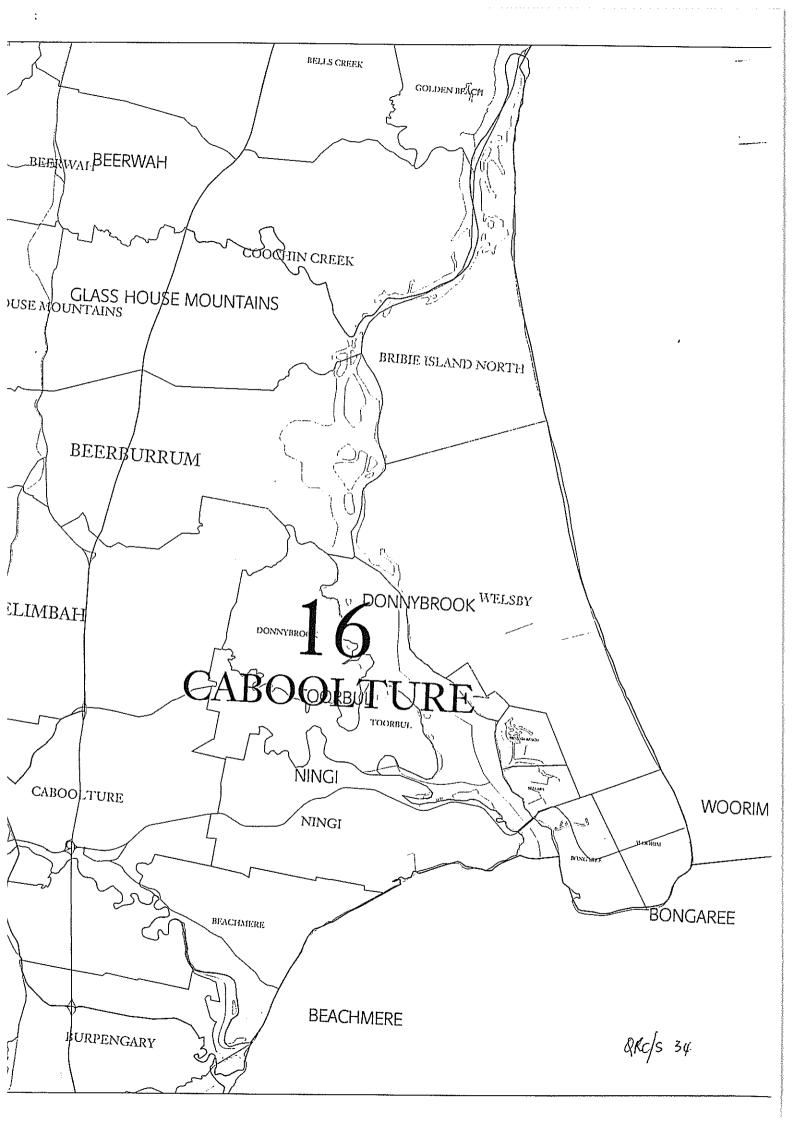


.

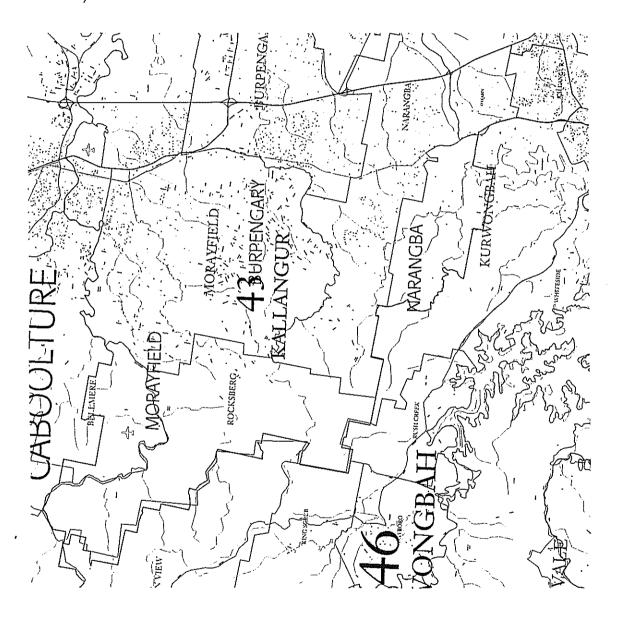


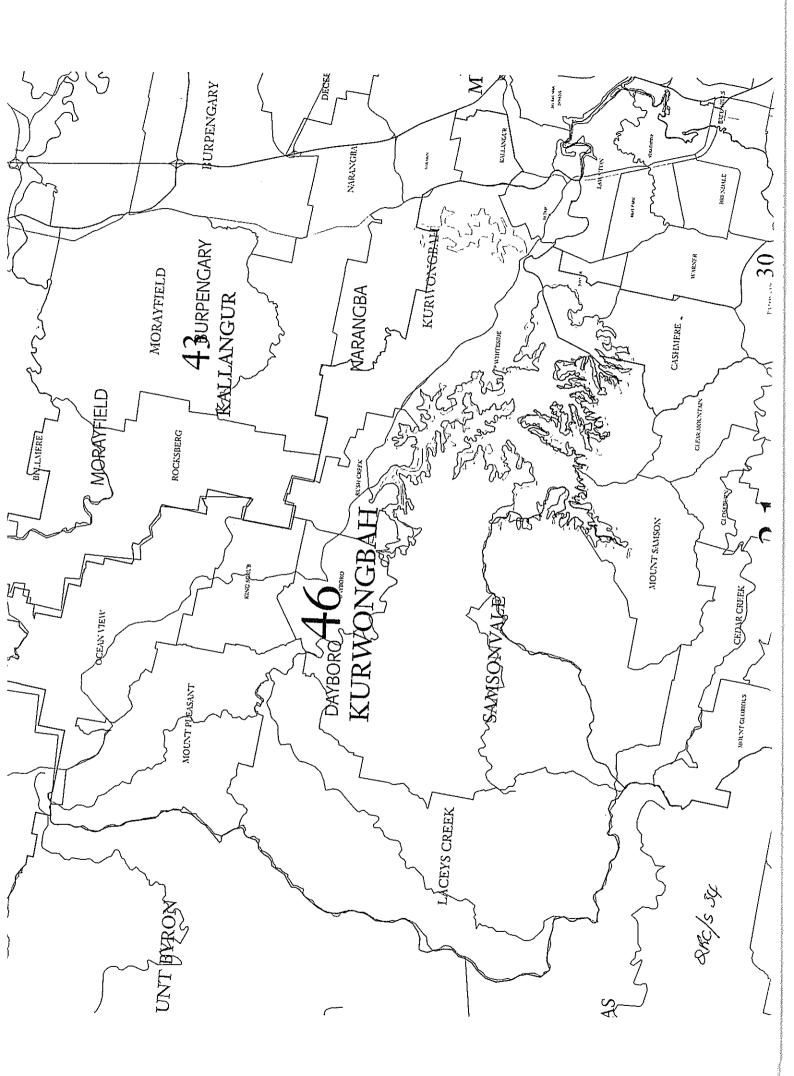


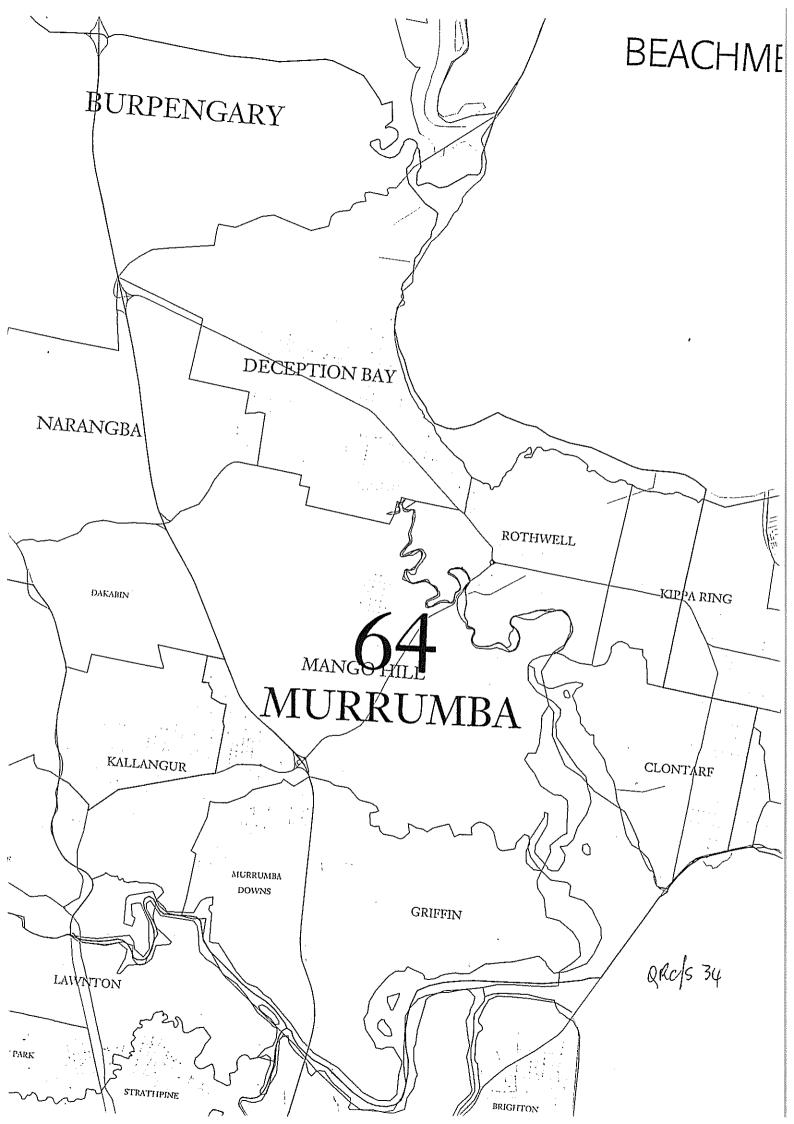
:

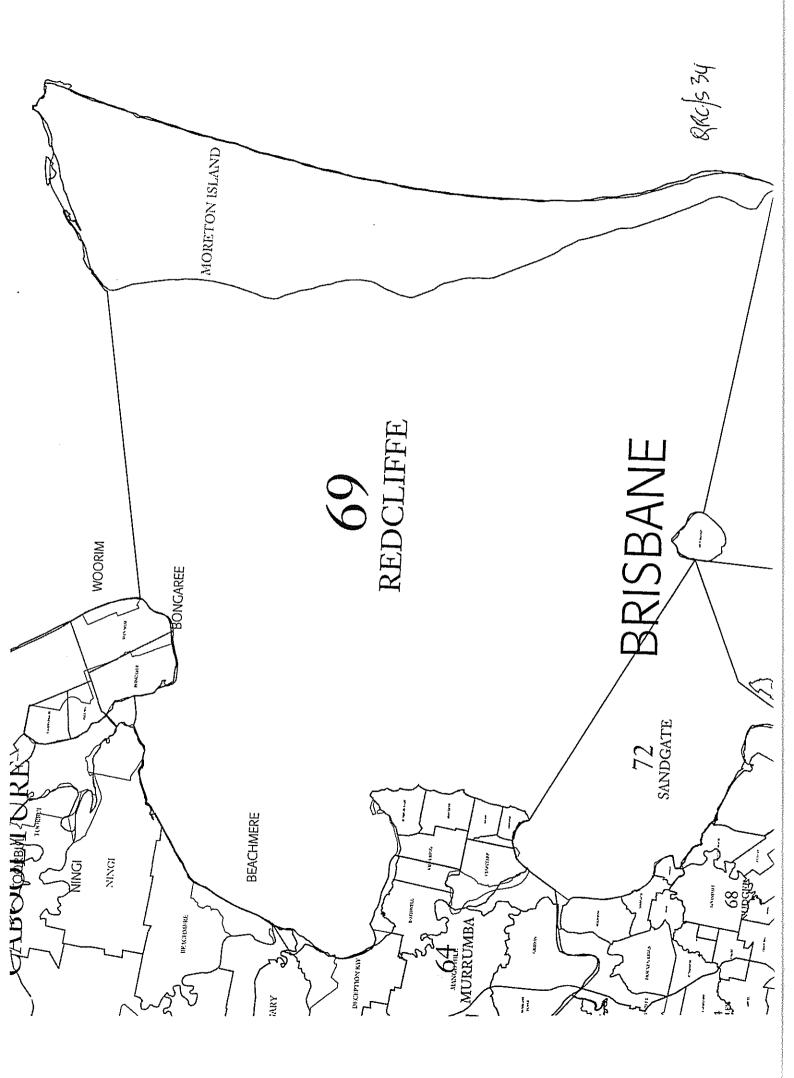


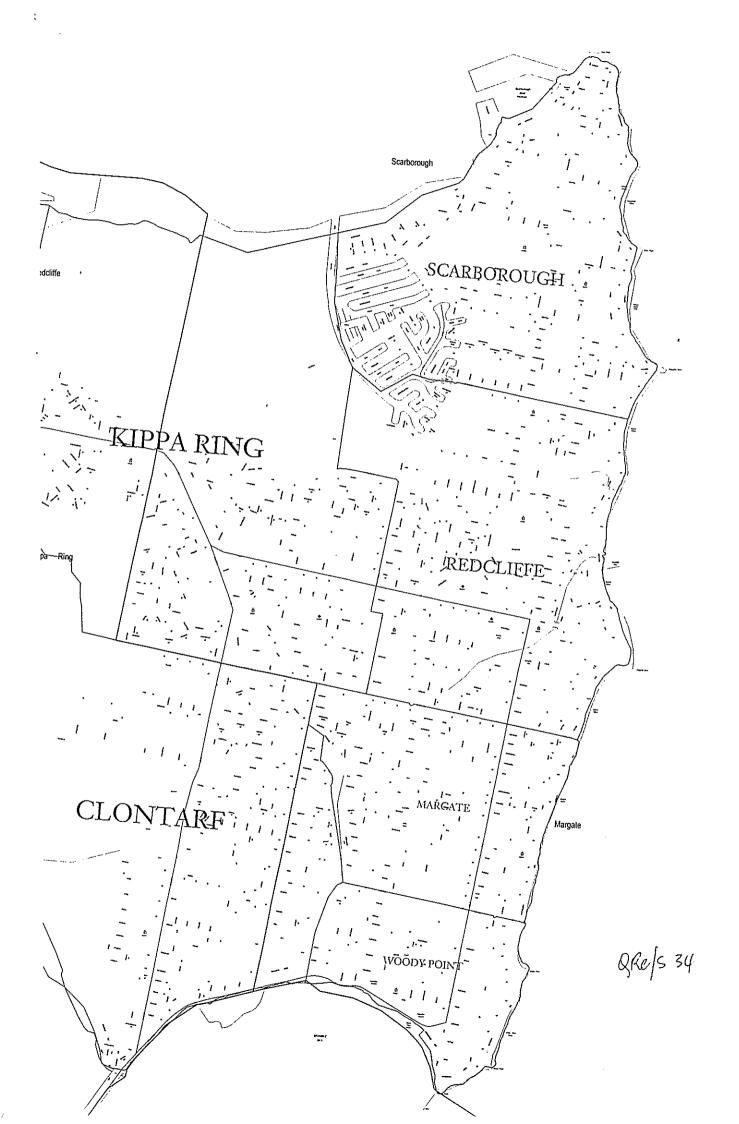
ns s/sys

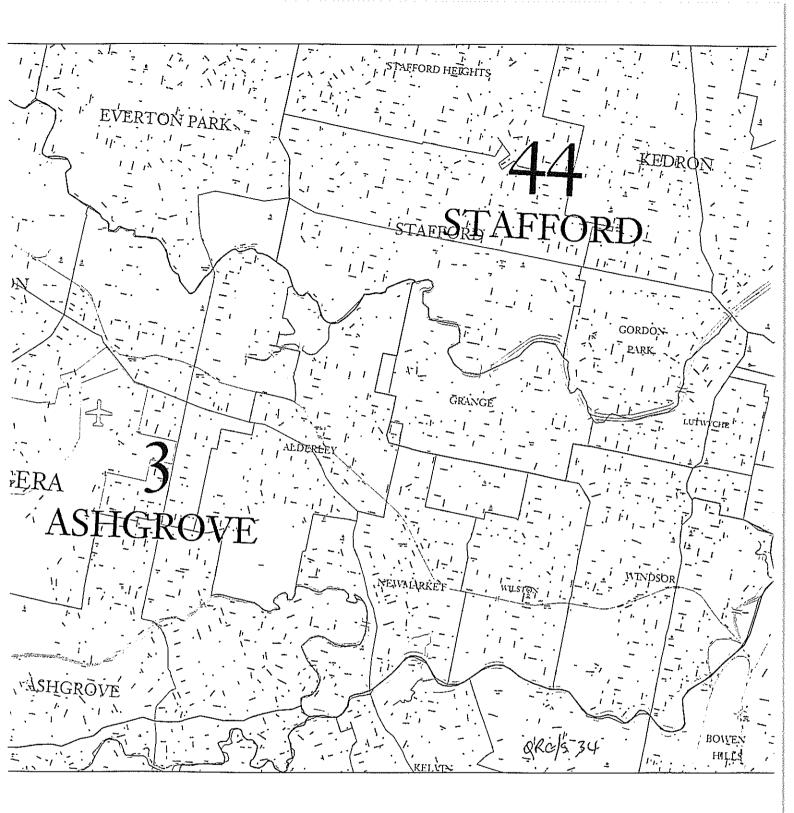


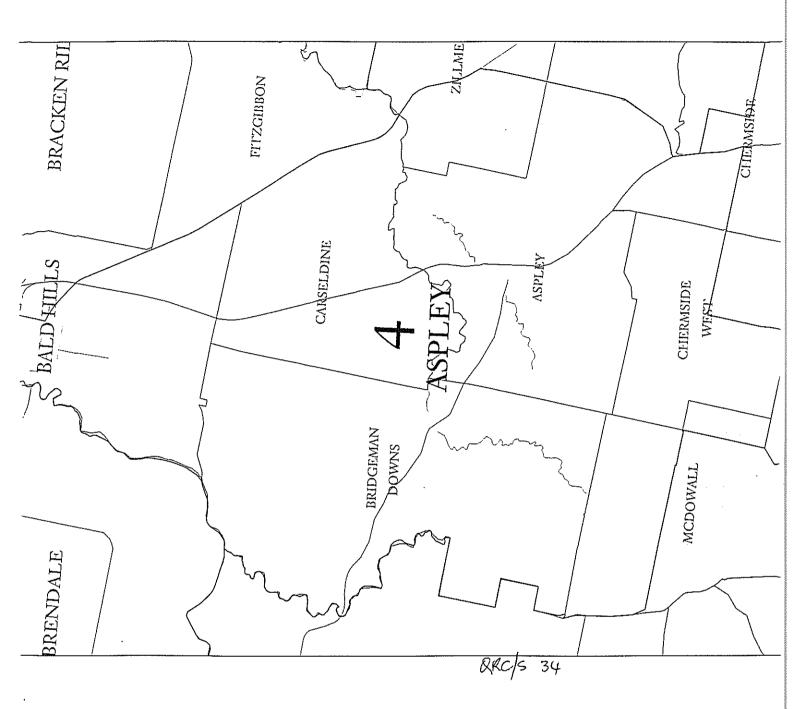


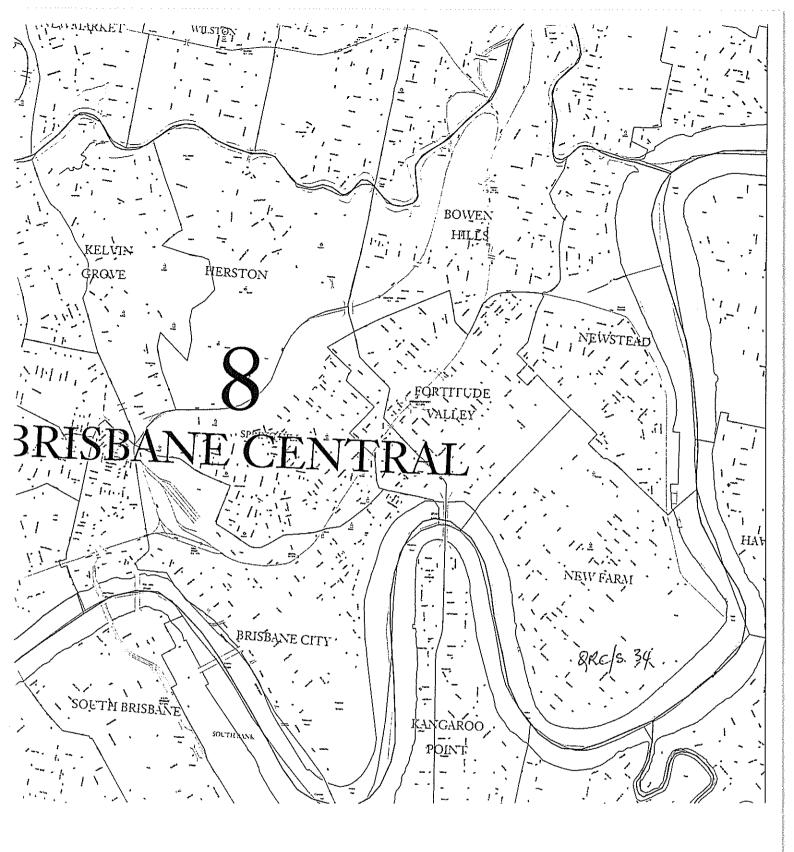


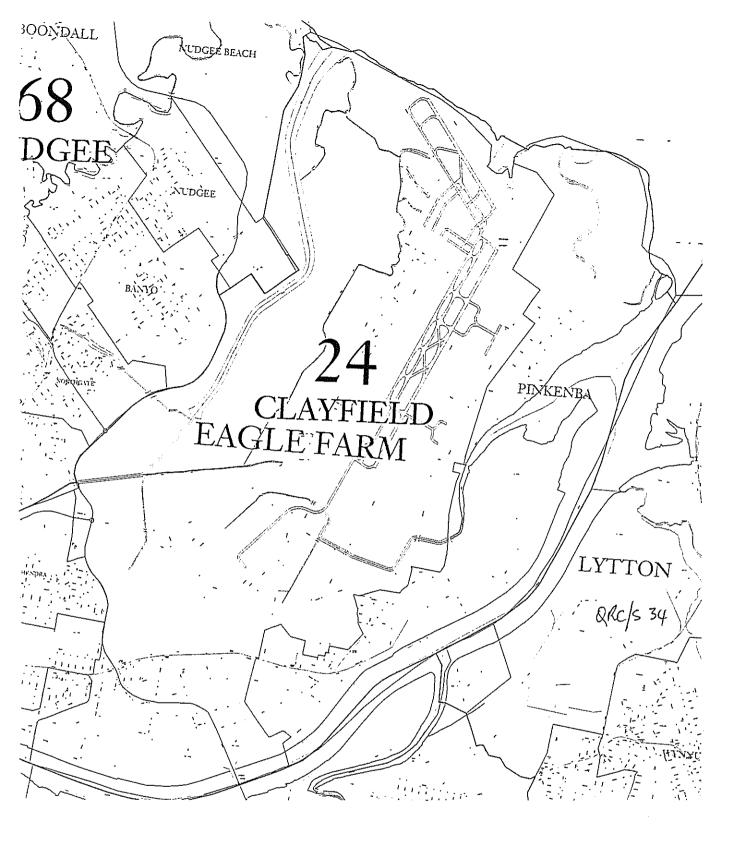




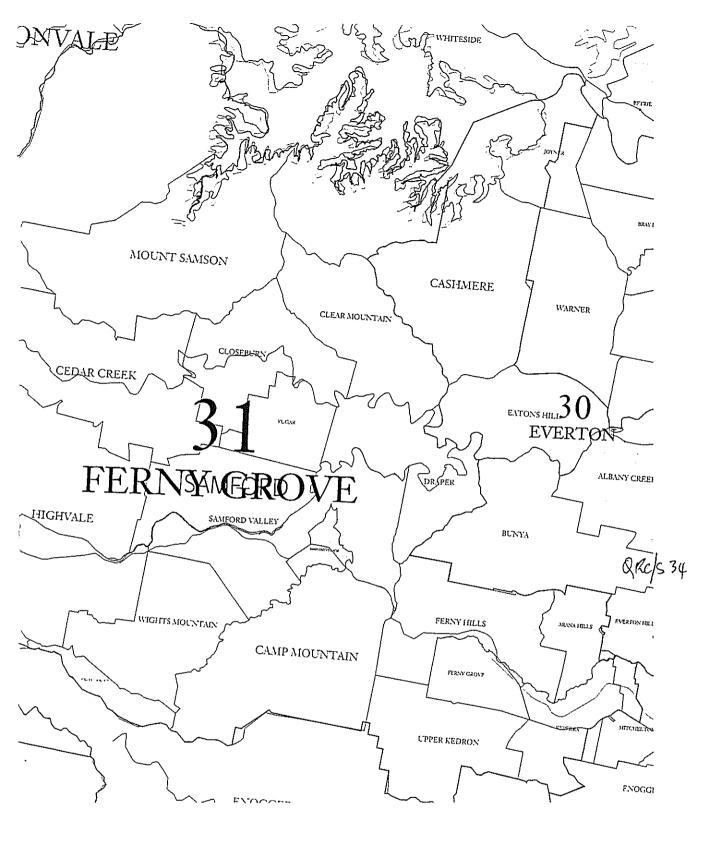


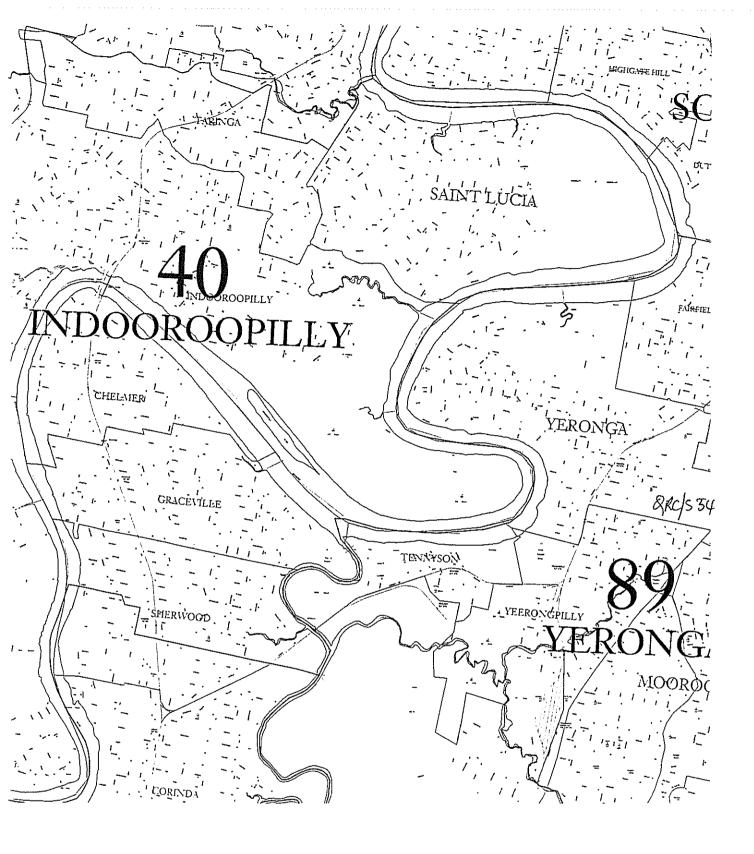


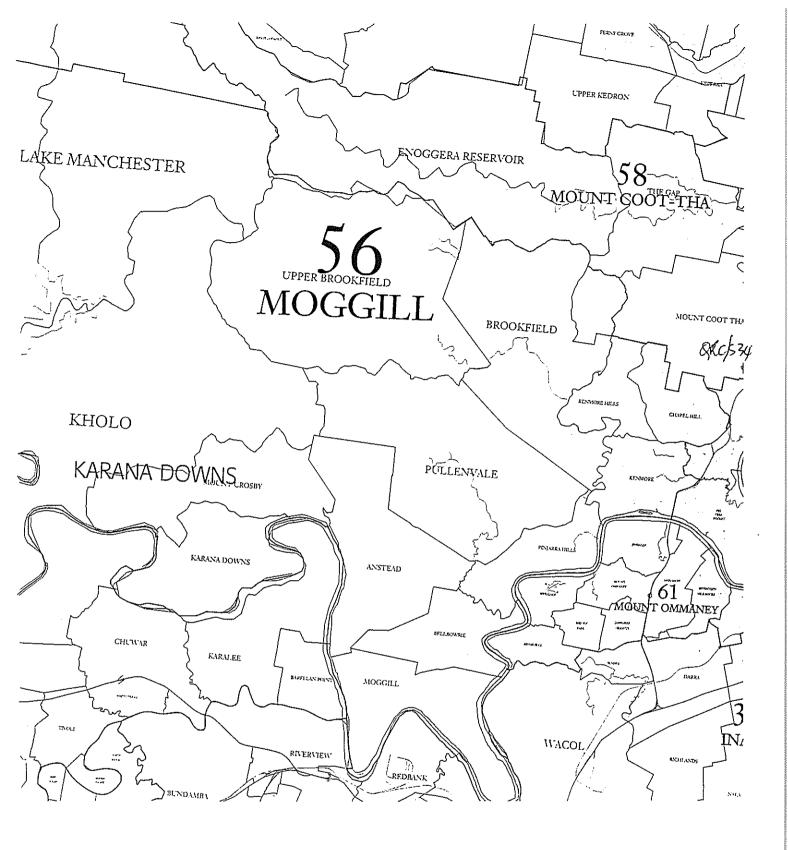


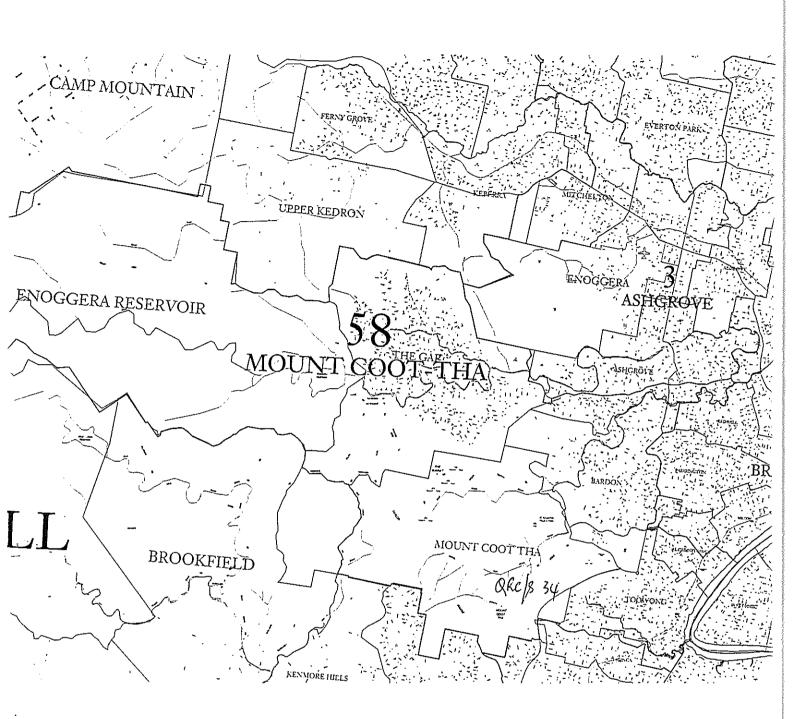


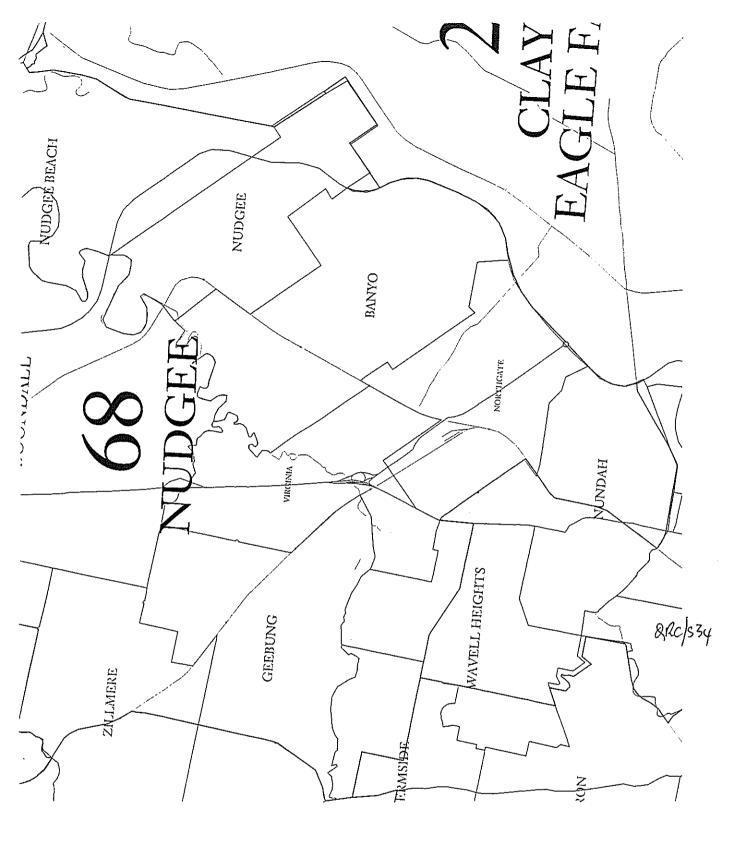


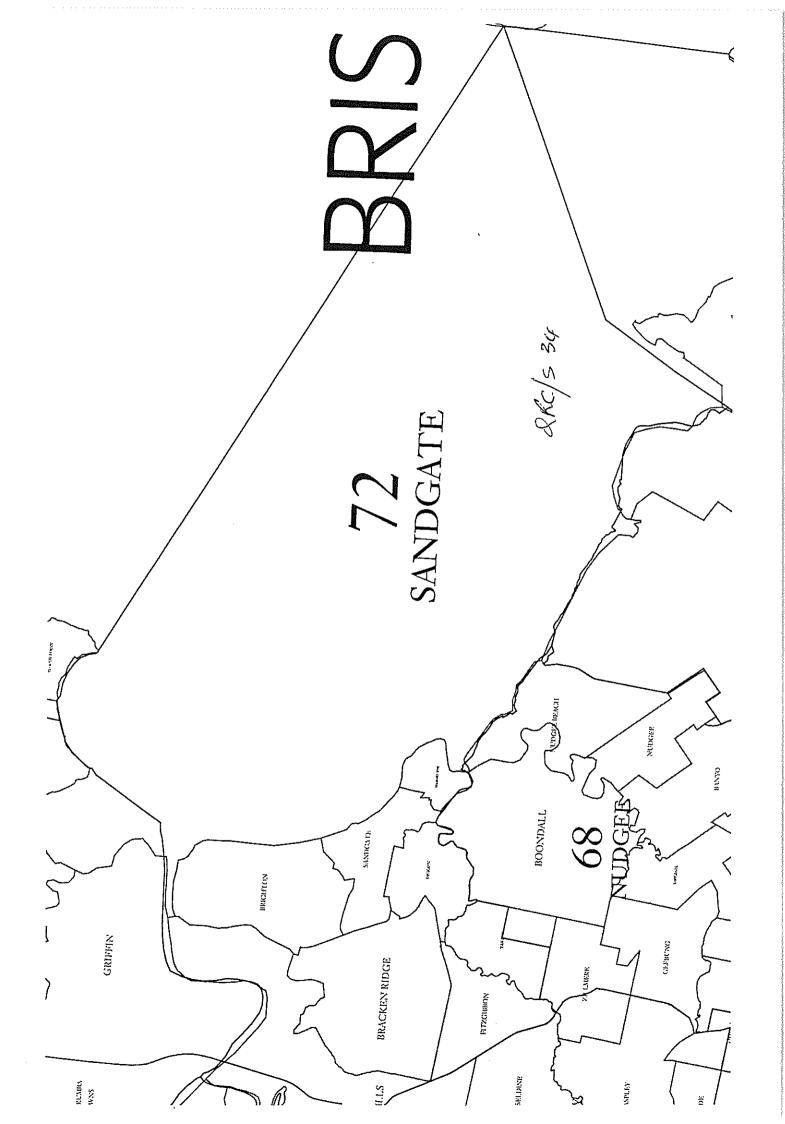


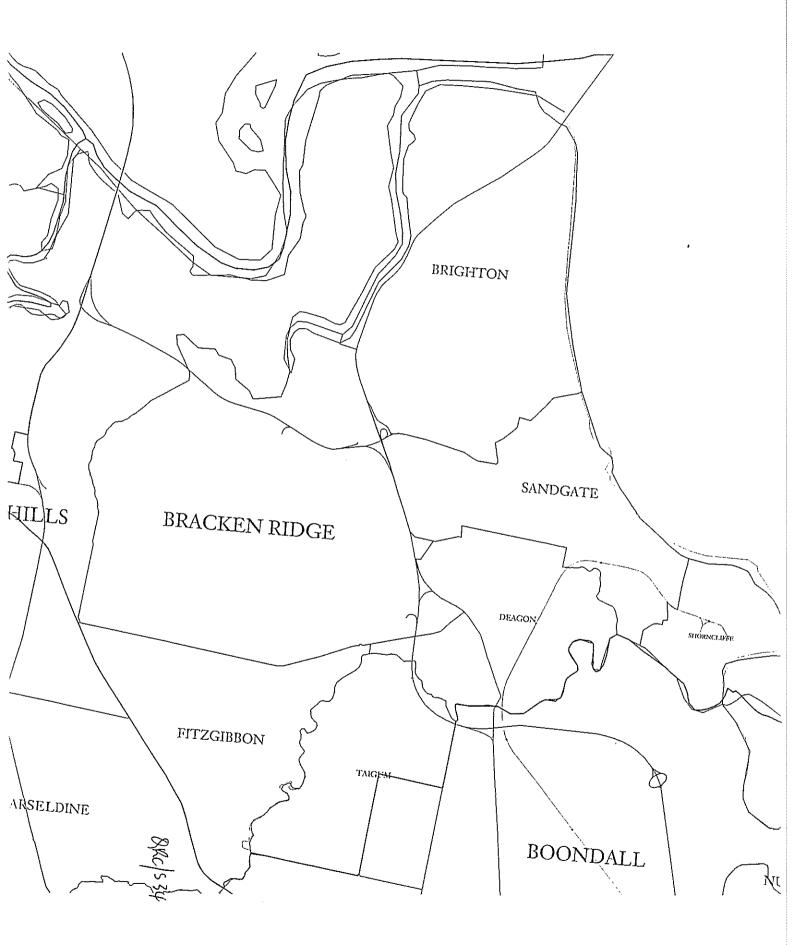












•

:

00£00WI . I. J. - 1 |-|-11 <u>I.</u> 1 11 $\mathbf{\mu}$ **WWO** i ŀ • 1. ۶L

ミメグ Mr D O'Dempsey FILE No. 302 Preston Rd ACTION OFFICE DEC Wynnum West O 4178 QRC/S35 REG. No. RC/535 YES/NO DOCUMENTED 17 November 1998 YES/RO SCANNÉD QRC/S YES/NO ATTACHED The Secretary Queensland Redistribution Commission REPLY BY Locked Bag 3300 **BEPLY SENT** Brisbane Q 9001 17/17 ECO, RECORDS Dear Sir/Madam

07 38931136

RE: SUGGESTION FOR CONSIDERATION OF REDISTRIBUTION COMMISSION - ELECTORATE OF LYTTON (SITUATED WITHIN SUBURBS OF WYNNUM/MANLY/LOTA)

I write in relation to the invitation for the proposal of suggestions for the Queensland redistribution.

My submissions are restricted to the Wynnum/Manly/Lota area which is currently substantially contained within the electorate of Lytton.

Basic Submission

My suggestion is that the electorate of Lytton as it currently stands very well represents the community of interests in the Wynnum/Manly/Lota area and that the additional numbers that it needs to secure to ensure that it remains within the tolerance up until the next redistribution requires only the addition of parts of Manly West from the current electorate of Chatsworth <u>or</u> Hernmant from the current electorate of Bulimba <u>or</u> a combination of both.

Based upon section 46 matters:

- a) Extent to which there is a community of economic, social, regional or other interests within each proposed electoral district.
- Services Port of Brisbane

The current electorate of Lytton services the Port of Brisbane and is very much orientated as a "bayside: seat.

QRC/535

Two state high schools

There are two local state high schools, Wynnum North State High School and Wynnum State High School. Both service the area in the electorate.

07 38931136

Shopping Centres

There is an older shopping centre in both Wynnum and Manly areas and a newer shopping area at Wynnum West Plaza. There is a tendency for locals to do their vast majority of shopping within this area.

b) The ways of communication and travel within each proposed electoral district:

roads do not bisect the electorate

As the electorate is bounded by water on two sides, it is at the end of the roads rather than bisected by them. This makes natural features such as the water and greenbelts far more important.

train lines

The Cleveland trainline runs through the electorate and services the current Lytton very well - the Wynnum/Manly area has its own Brisbane City Council funded loop bus service which again focuses the local community on itself.

c) The physical features of each proposed electoral district

- Uniquely for an urban electorate, the current electorate of Lytton is very well defined in terms of its geographical and physical features. This is why it has such an unusually high community of interest for an urban electorate. In this respect it is much more akin to the community of interest found in a small provincial city seat. This, of course, is a highly desirable feature of the electorate.
- Physical boundaries are:-

Mouth of the Brisbane River to the north, Moreton Bay in the east, Lota Creek and a greenbelt in the south and a greenbelt in the west. The current Lytton falls within these boundaries as would any accretions necessary to the electorate to bring it within the proposed tolerances for the redistribution.

d) Boundaries of existing electoral districts

 My suggestion is that the seat of Lytton maintain all of its current area for the very strong community of interests reasons that tie it together. Insofar as it is required to take on additional areas then, firstly, the most appropriate area would be 38931136 aining areas of Manly West bounded by Wondall Road in the west and Manly Road in the south and east. Secondly, the area of Hermant from Doboy Creek in the west, Hermant/Tingalpa Road in the south and Kianawah Road in the east should also be added. Both of these areas basically align with the boundary of the Federal divisions of Griffith and Bowman and would therefore bring the boundaries of Bulimba, Lytton and Chatsworth in these areas into a similar basic alignment.

QRC/535

e) Demographic trends in the state with a view to ensuring as far as practicable that on the basis of the trends, the need for another electoral redistribution will not rise until one year after the third election held after the redistribution or 7.5 years after the redistribution is final, whichever is the later.

- Most parts of the electorate have a relatively modest increase in population with the exception of Wynnum West which is still growing
- Of proposed areas both Hernmant and the remainder of Manly West are still growing reasonably rapidly
- Current enrolment is 4% under quota suggestion would be to place electorate at approximately 8% above quota

CONCLUSION AND SUMMARY

The current electorate of Lytton as a unique community identity amongst urban electorates. Its current boundaries very closely reflect communities of interest and natural and physical boundaries. The electorate has to grow slightly in the proposed redistribution. As a first priority, that small area of Manly/West still in Chatsworth should be placed in Lytton and then secondly, the area of Hemmant should be returned to Lytton. This would also align the electorate with the Federal boundaries.

Yours sincerely

u vjdN Darcy O'Dempsey



EXTON

DEC

YES/NO

YES/NO

YES/NO

GR /S 36

FILE No.

REG. No.

SCANNED

ATTACHED

REPLY BY

REPLY SENT

ECQ. RECORDS

DOCUMENTED

ACTION OFFICER

QRC/536

Submission

to

Queensland

Electoral

Comission


on

Redistribution

Presented by

Bruce Martin

PU BUNI CANNEN MILL 4 4170 PH; 0412 084 192.



Albert

Present Enrolment: 33725

New boundary enrolment :23185

GRC/5 36

Beaudesert

Present Enrolment: 26333

New boundary enrolment :23727

Broadwater

Present Enrolment: 25956

New boundary enrolment :22548

<u>Bulimba</u>

Present Enrolment: 23709

New boundary enrolment :26886

Burleigh

Present Enrolment: 23571

New boundary enrolment :23314

<u>Capalaba</u>

Present Enrolment: 23351

New boundary enrolment :25368

Cleveland

Present Enrolment: 26906

QRC/536

Chatsworth

Present Enrolment: 26585

New boundary enrolment :24207

Currumbin

Present Enrolment: 25504

New boundary enrolment :24410

<u>Logan</u>

Present Enrolment: 28878

New boundary enrolment :22454

Lytton

Present Enrolment: 23558

New boundary enrolment :26493

Mansfield

Present Enrolment: 28590

New boundary enrolment :23656

Merrimac

Present Enrolment: 26619

QR(/S.36

Mudgeeraba (new from Nerang)

Present Enrolment: new (from old Nerang)

New boundary enrolment :23446

Nerang

Present Enrolment: from old Nerang ,Southport, Albert

New boundary enrolment :22769

<u>Redlands</u>

Present Enrolment: 29715 -

New boundary enrolment : 23244

Southport

Present Enrolment: 26745

New boundary enrolment :24410

Springwood

Present Enrolment: 20409

New boundary enrolment :26880

Surfer's Paradise

Present Enrolment: 23348

QRC/5 36

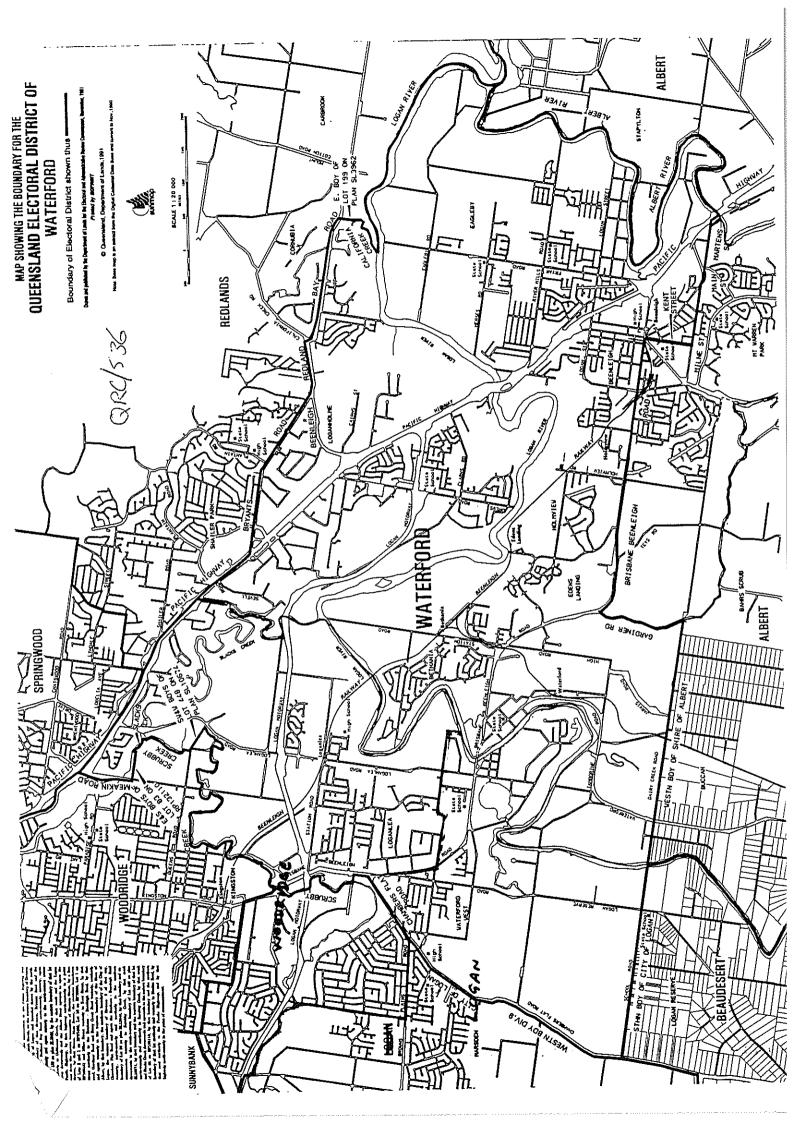
Waterford

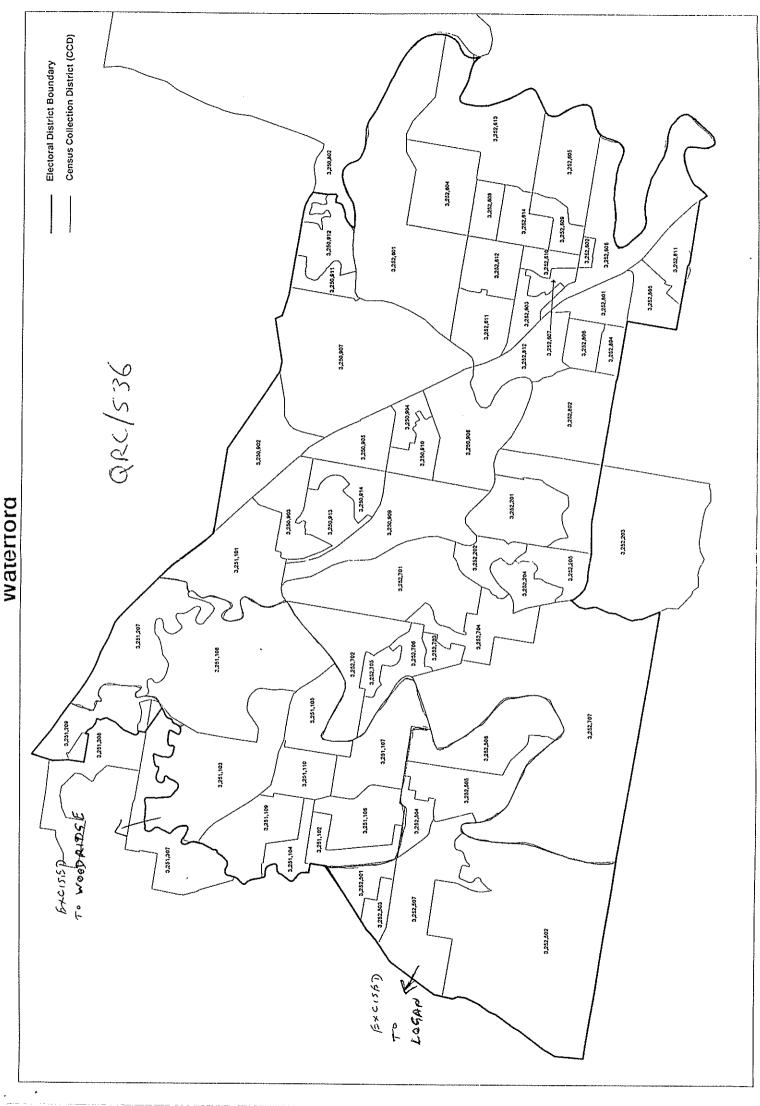
Present Enrolment: 26265

New boundary enrolment :24325

<u>Woodridge</u>

Present Enrolment: 18138



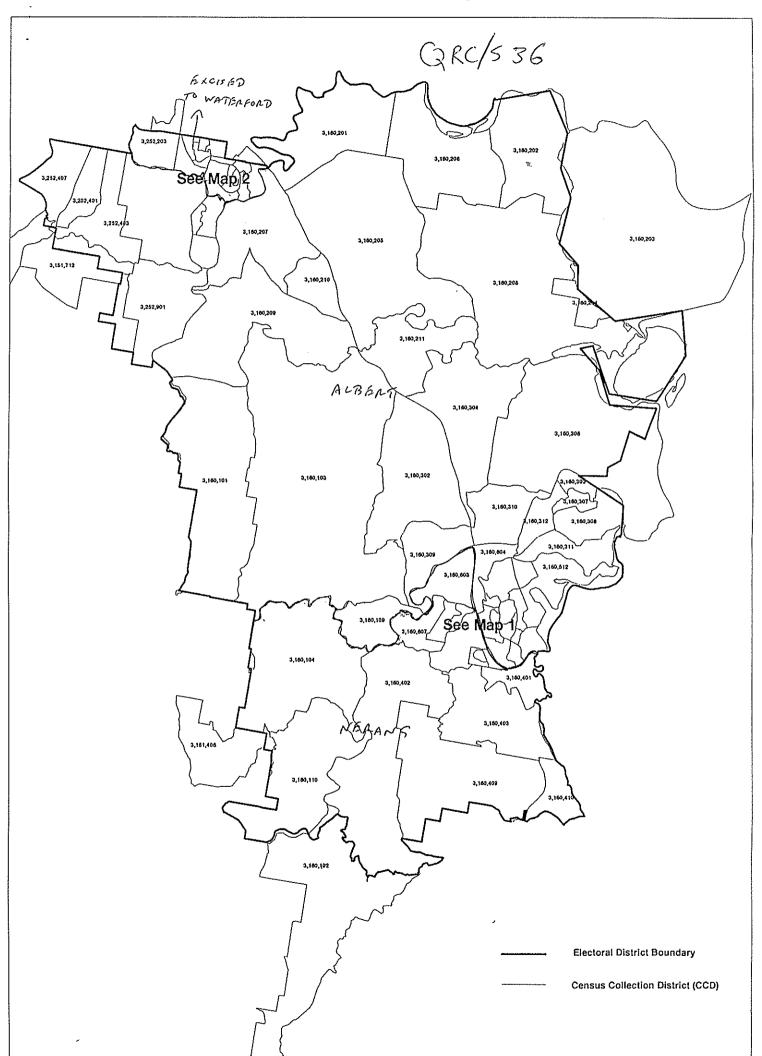


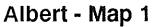
wateriord

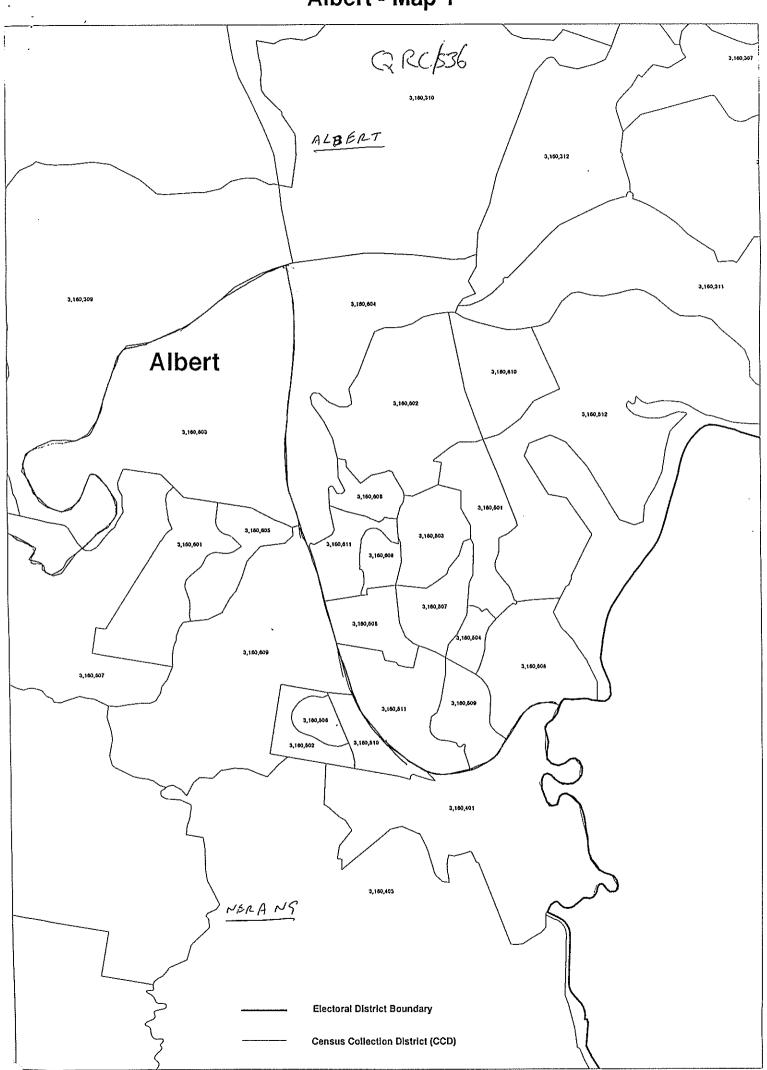


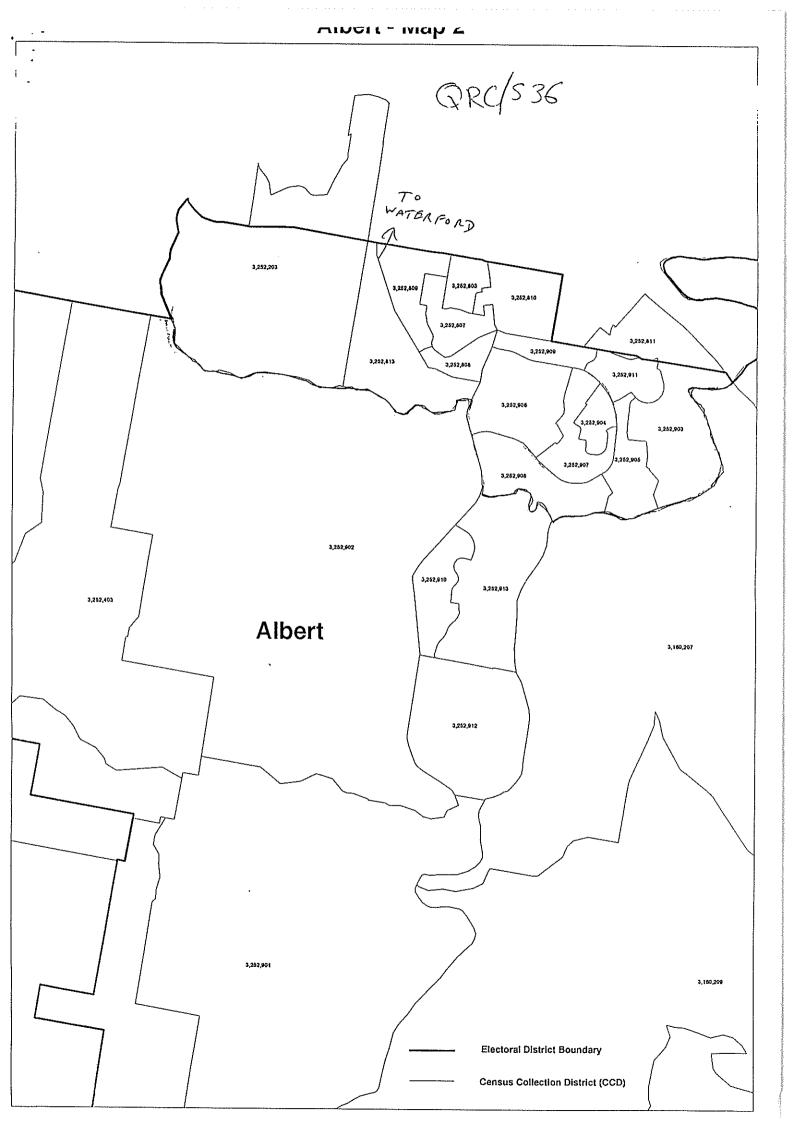
....

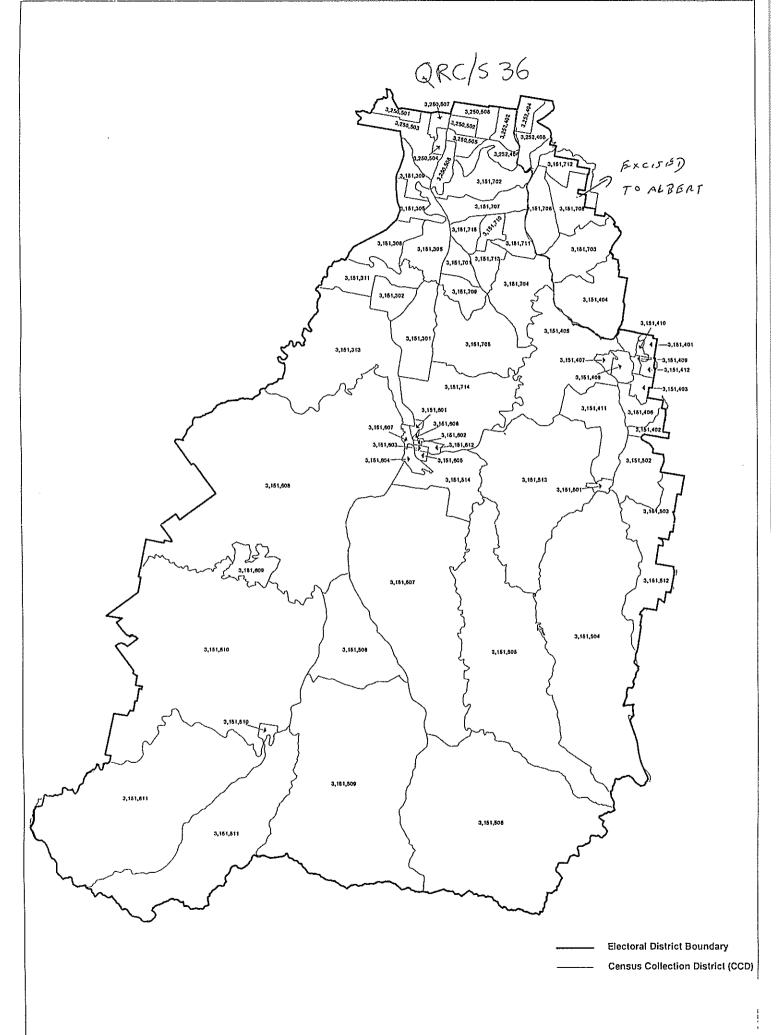
Albert - Main Map



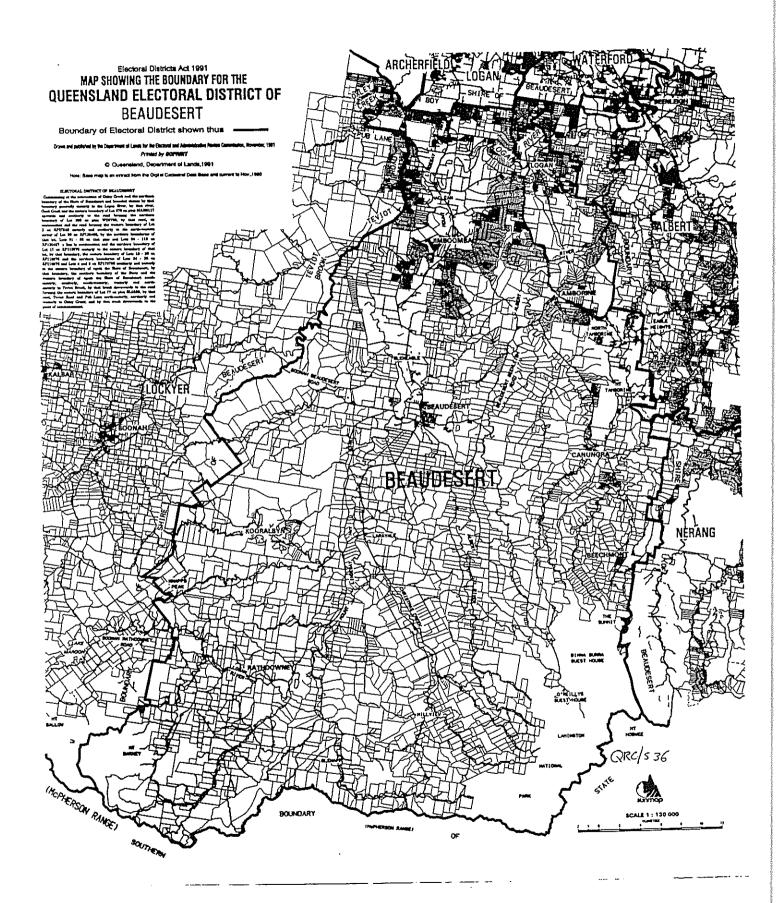


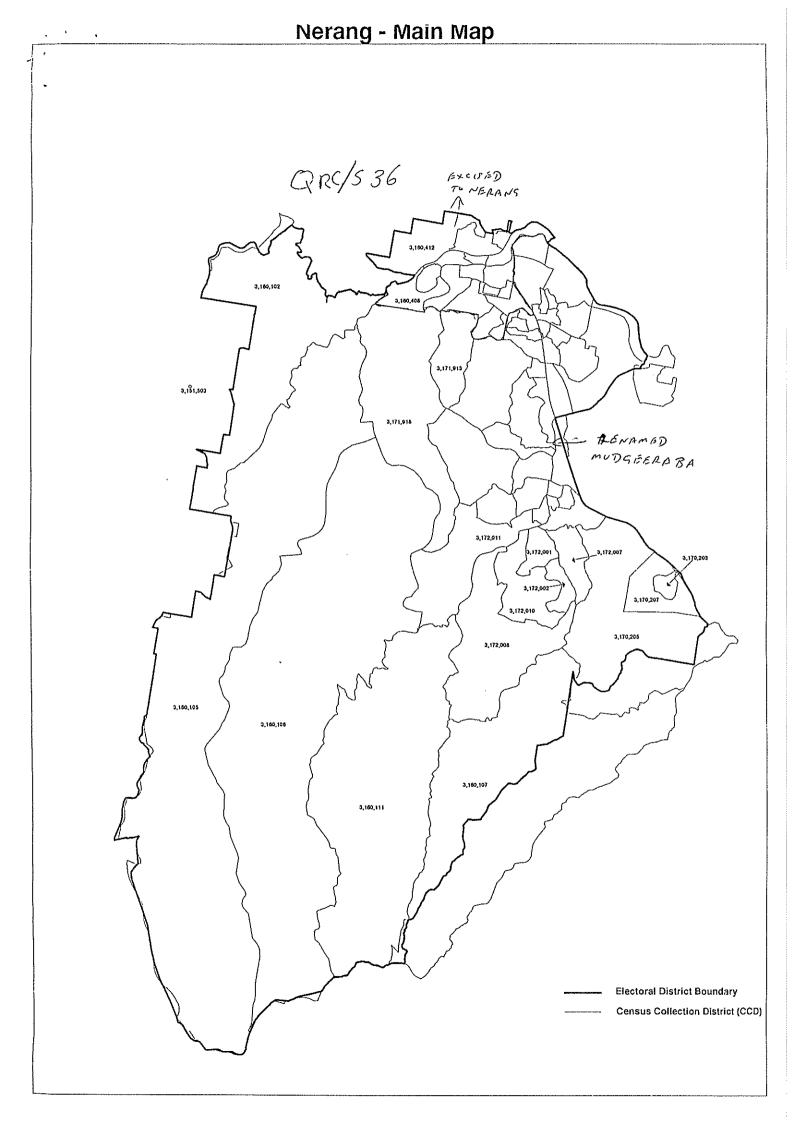




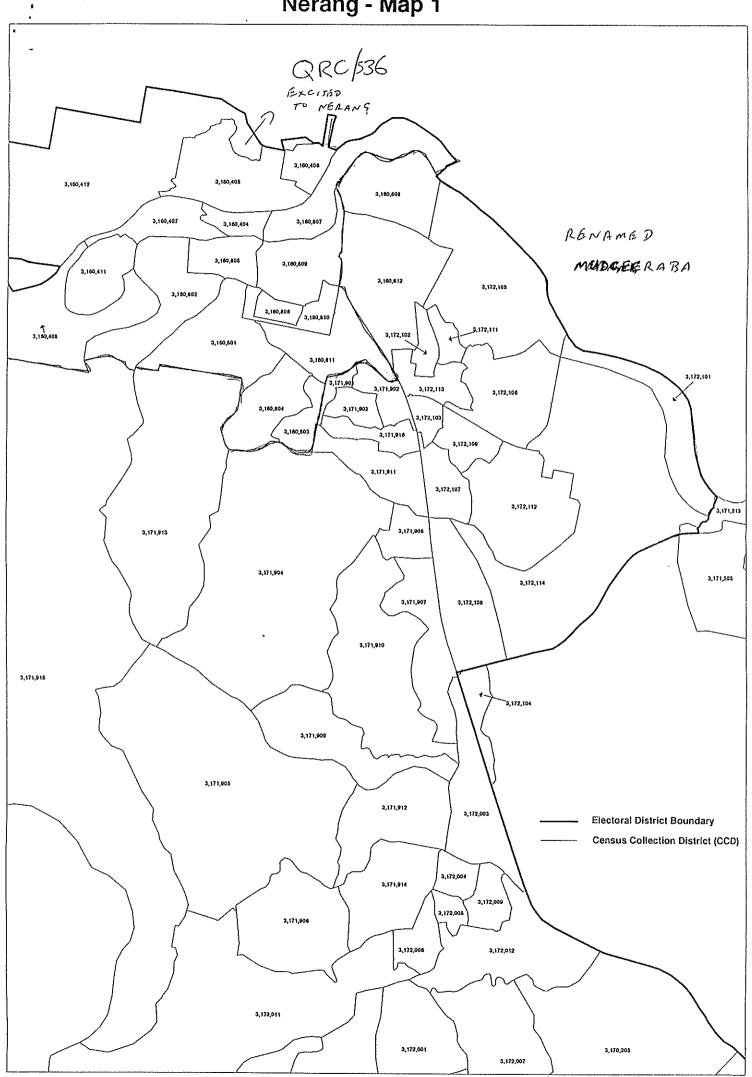


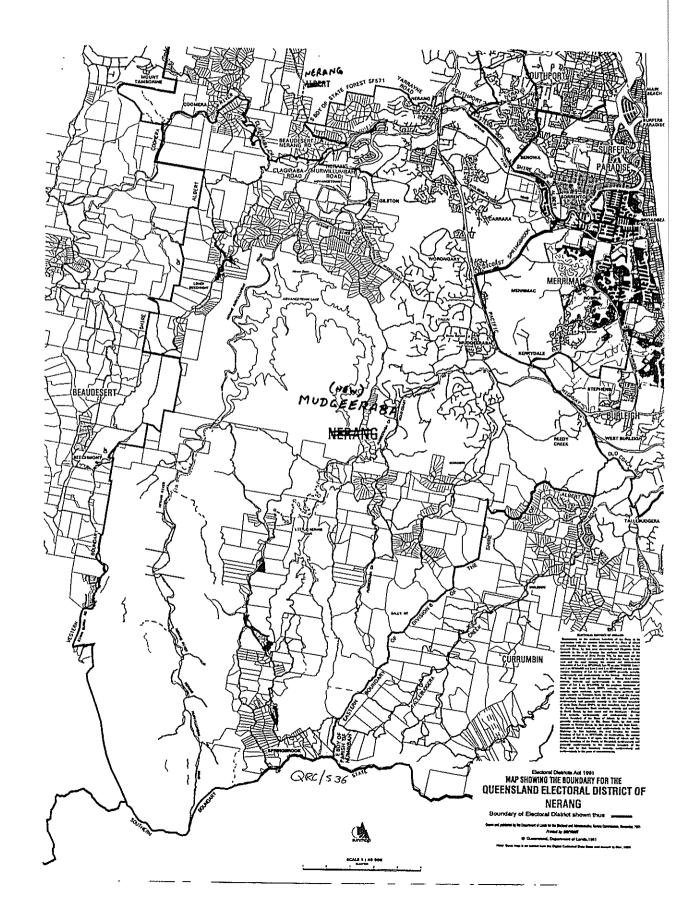
۰.

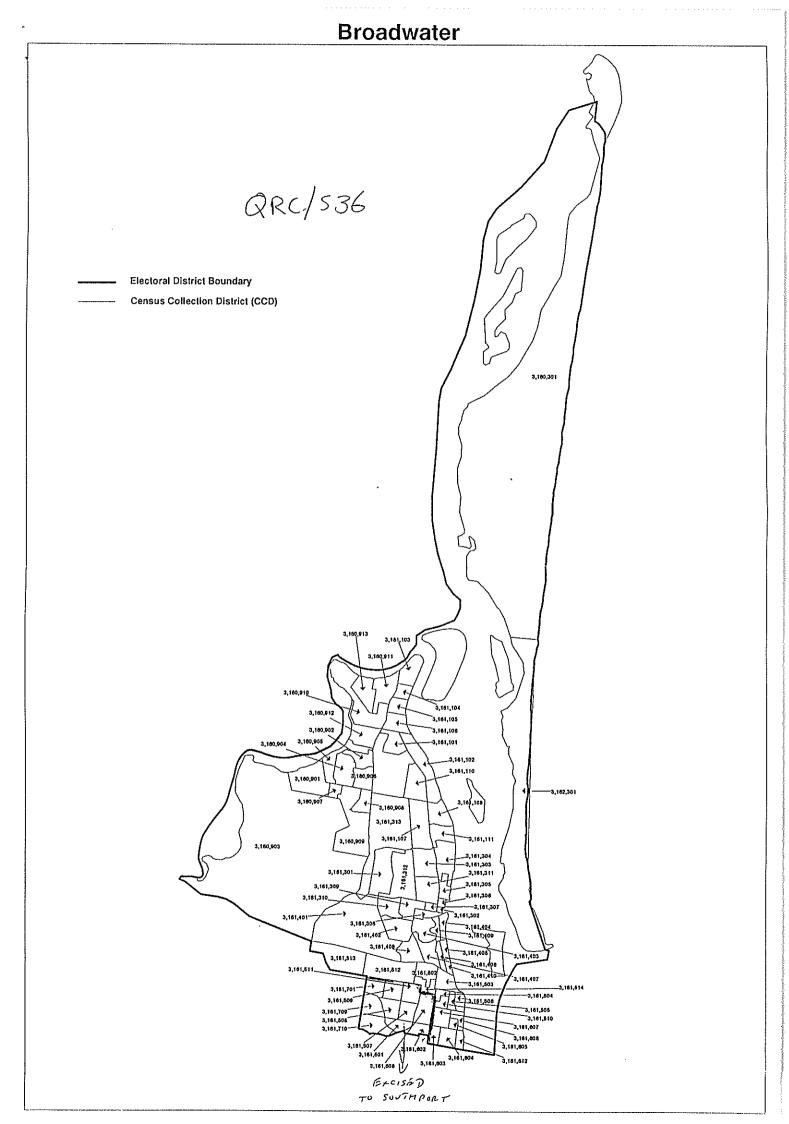


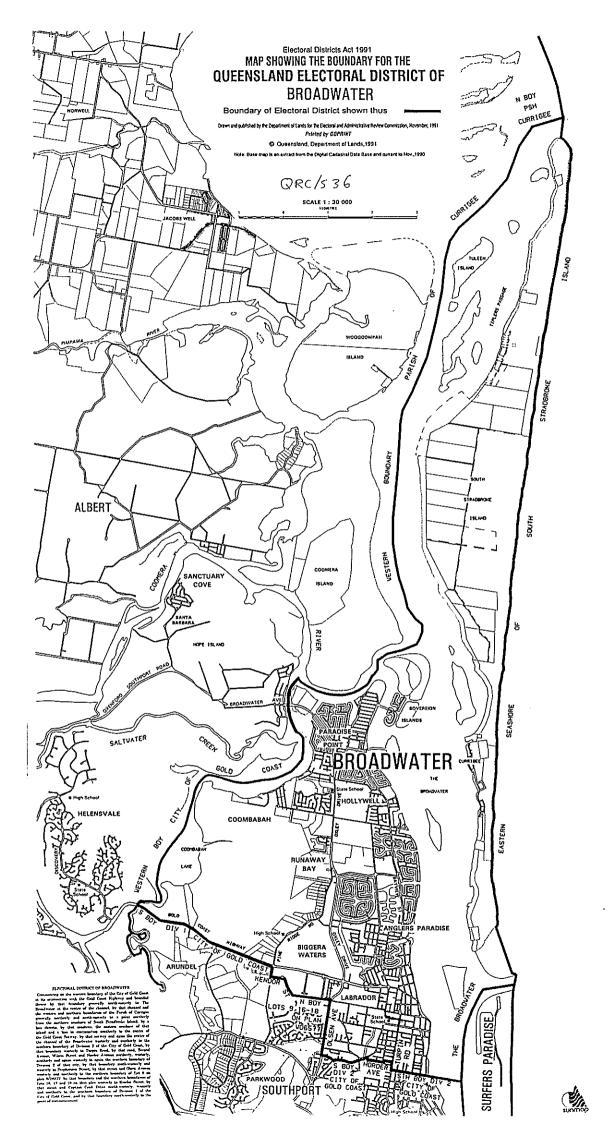


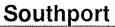
Nerang - Map 1

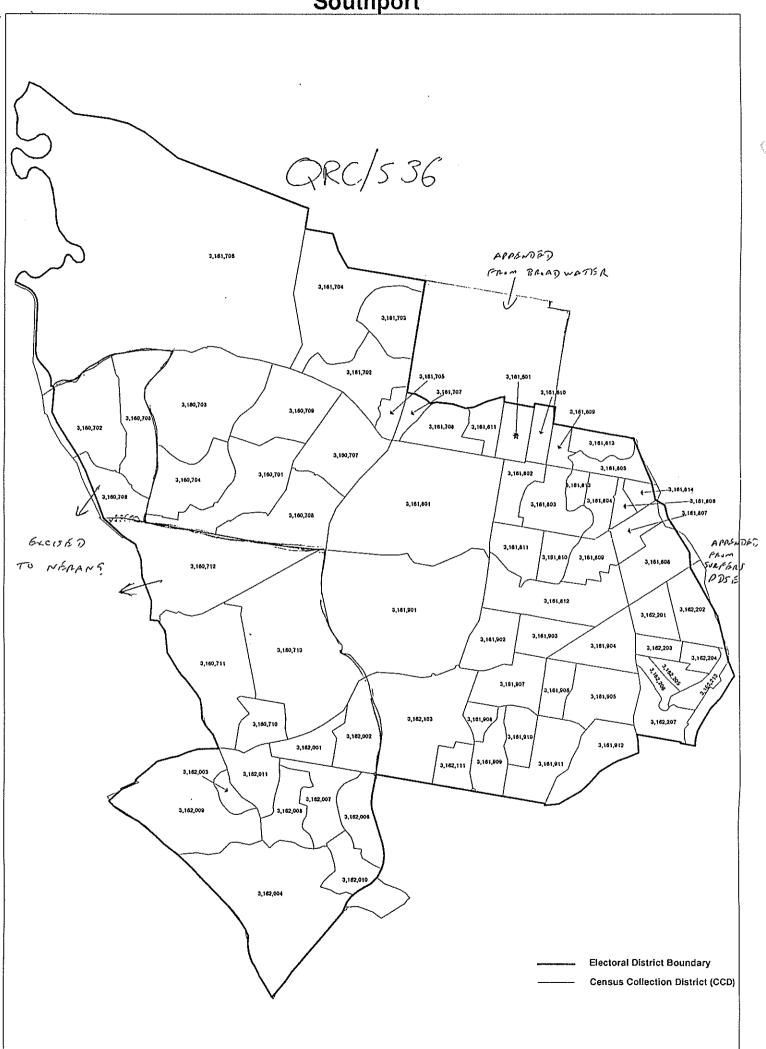


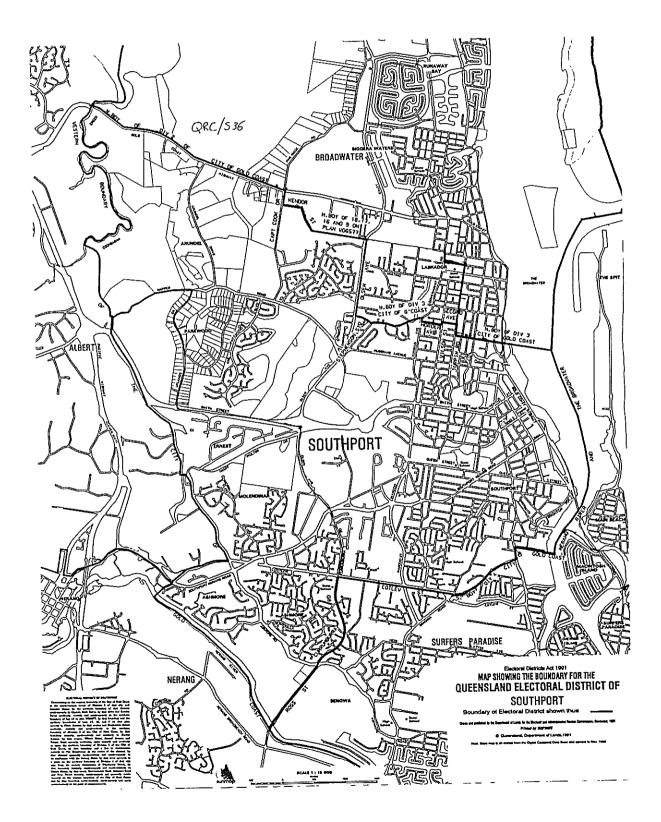


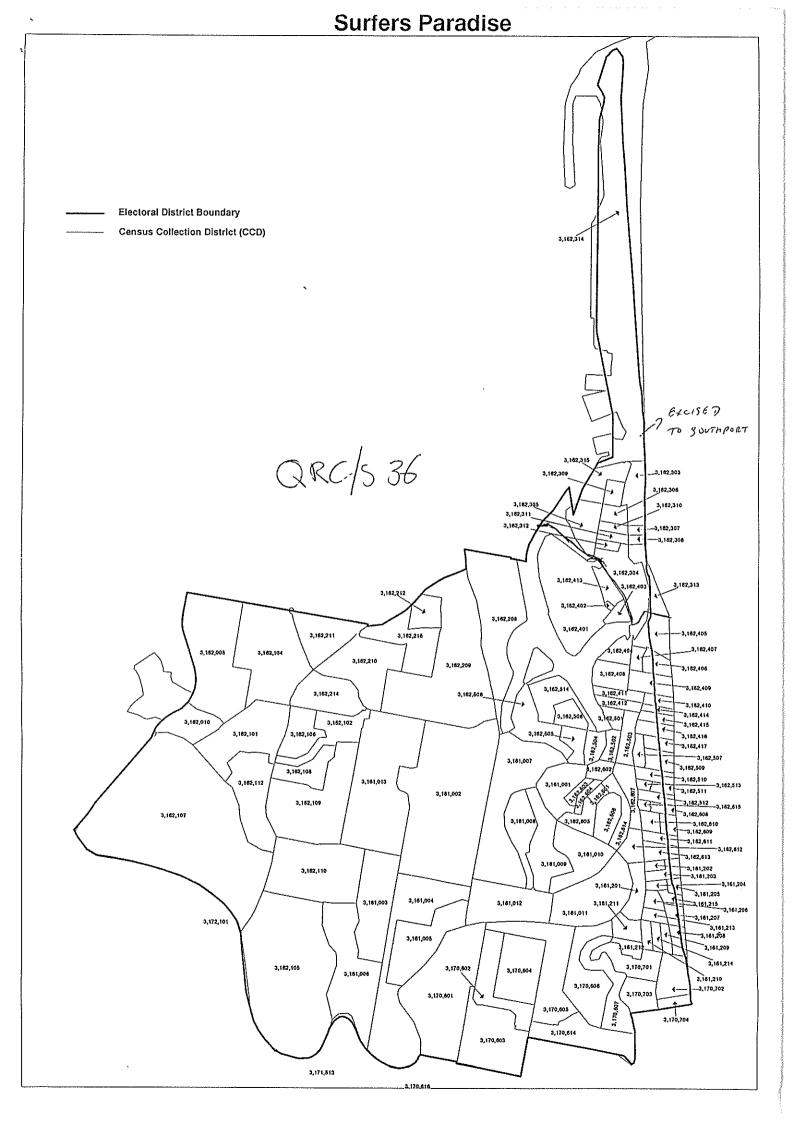


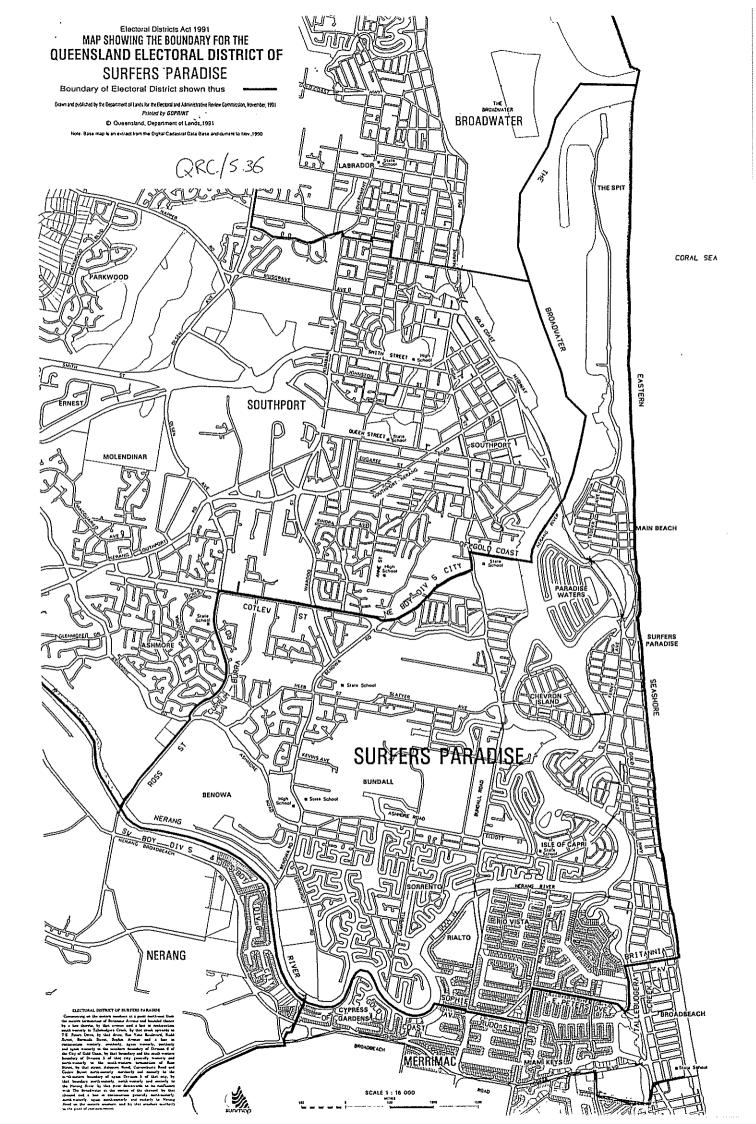


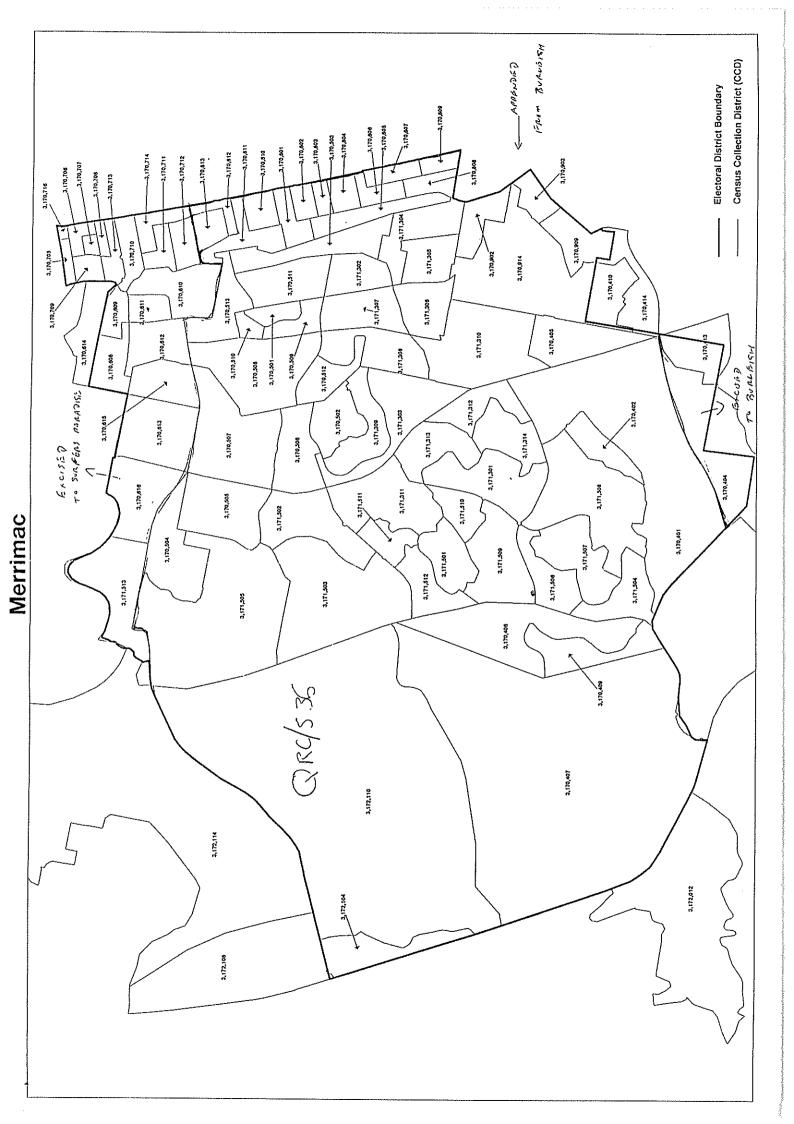






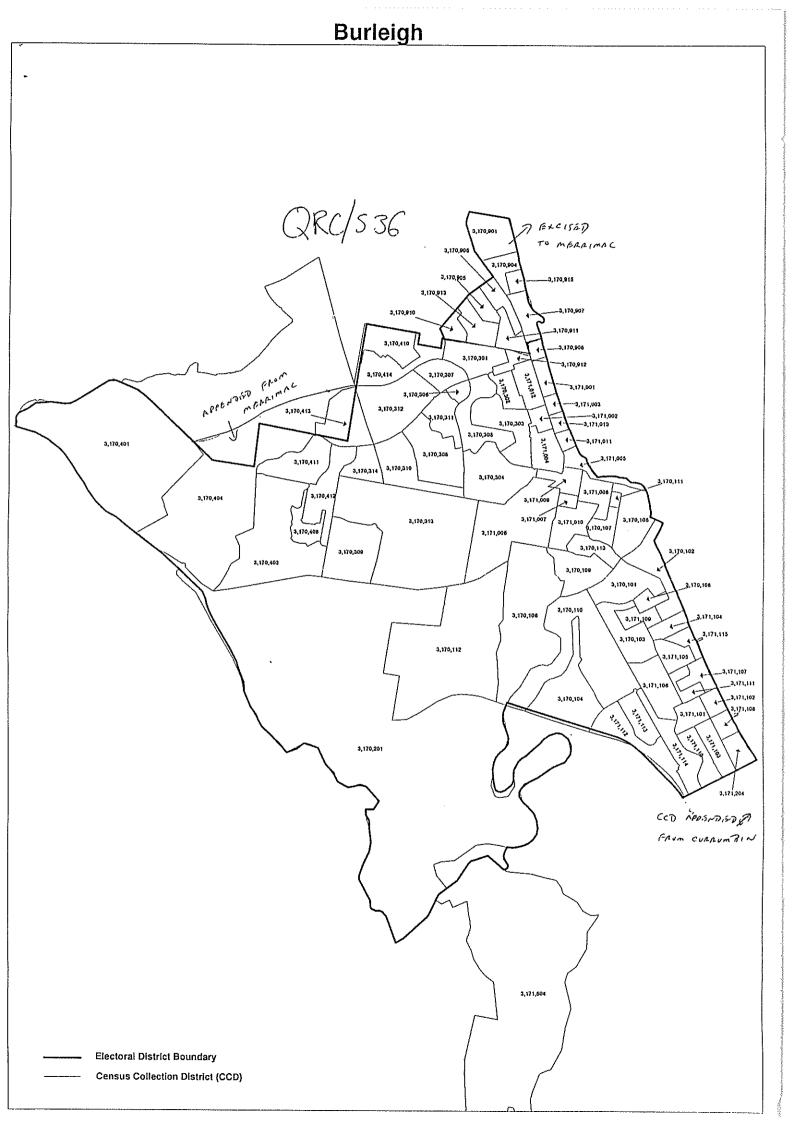


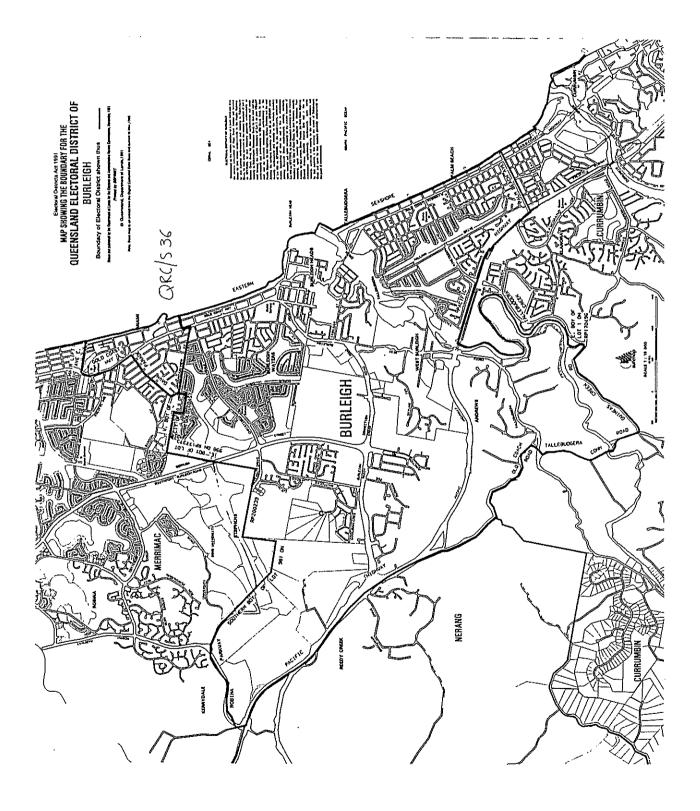


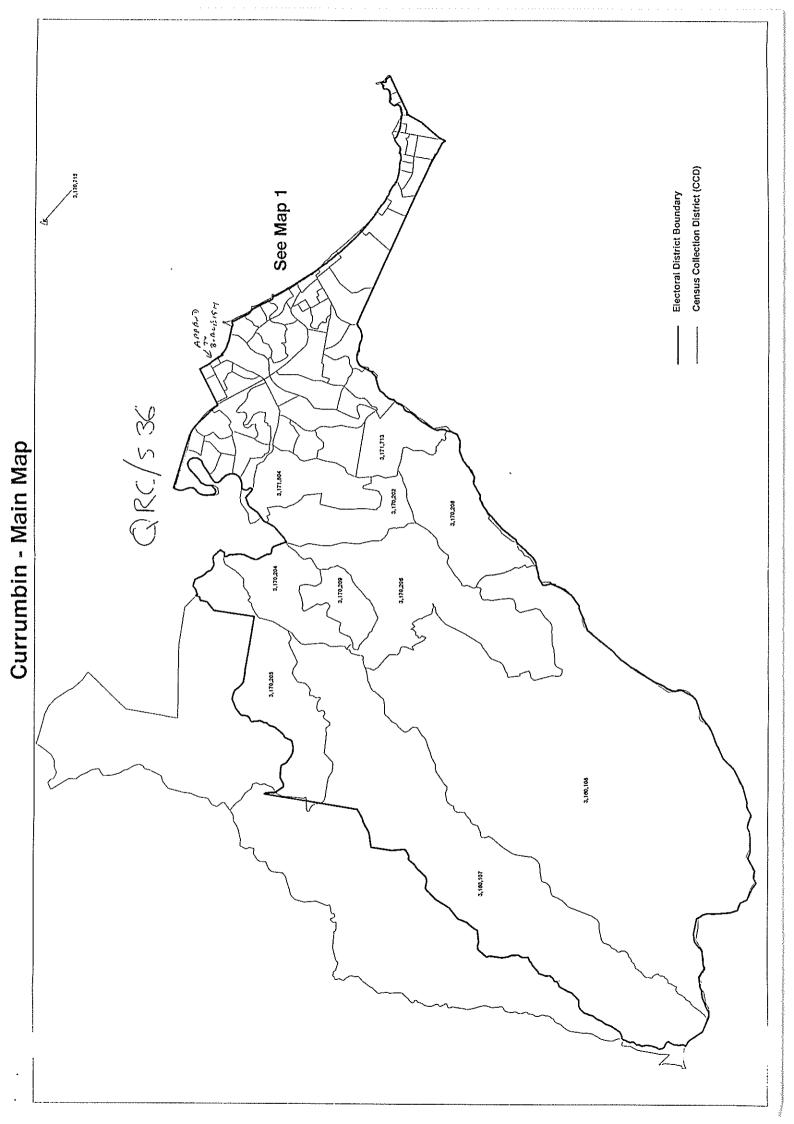


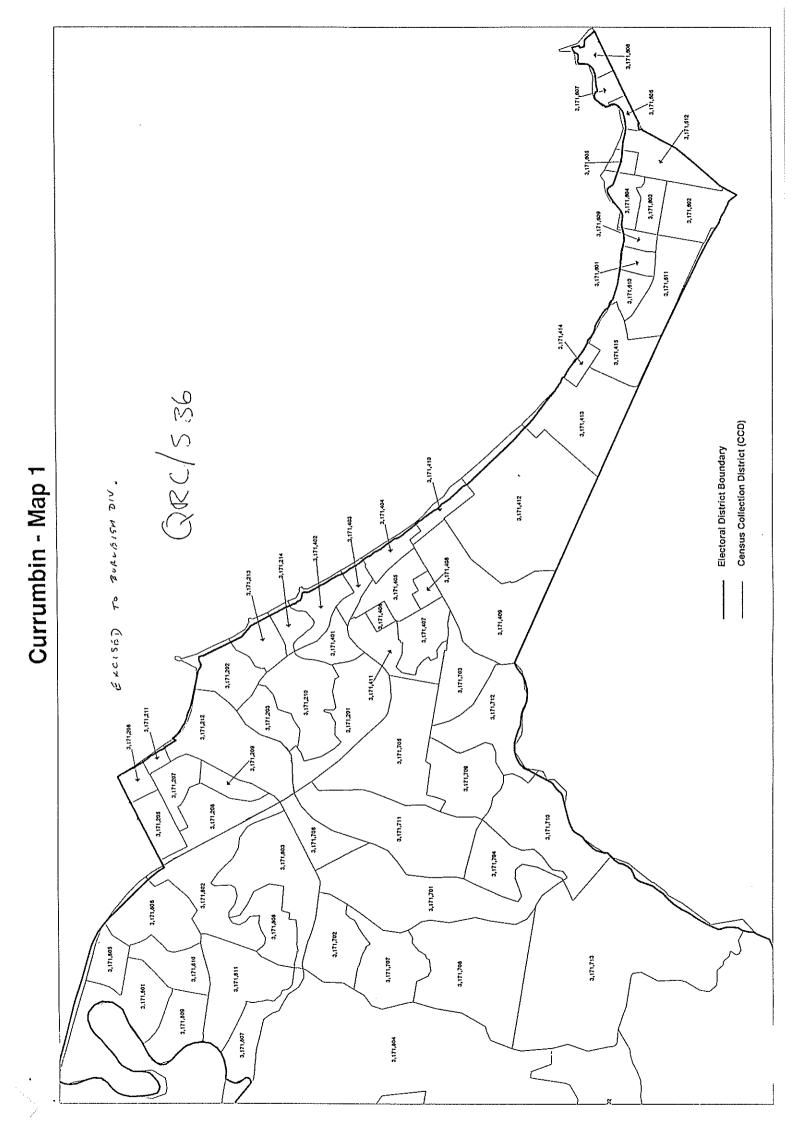


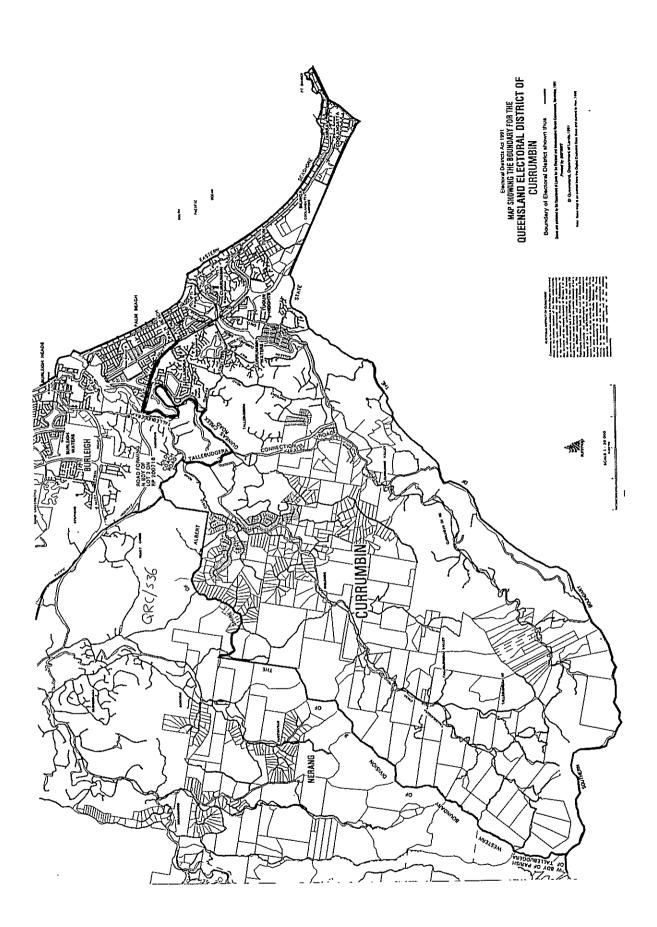
,

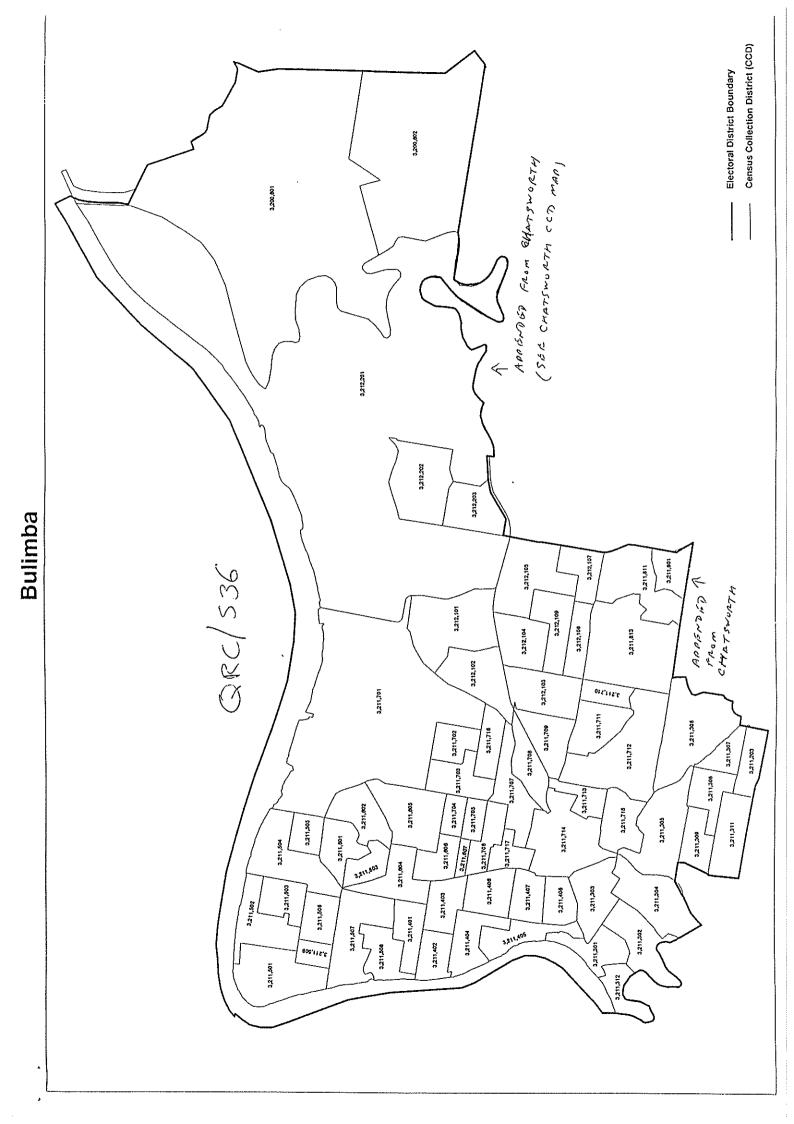


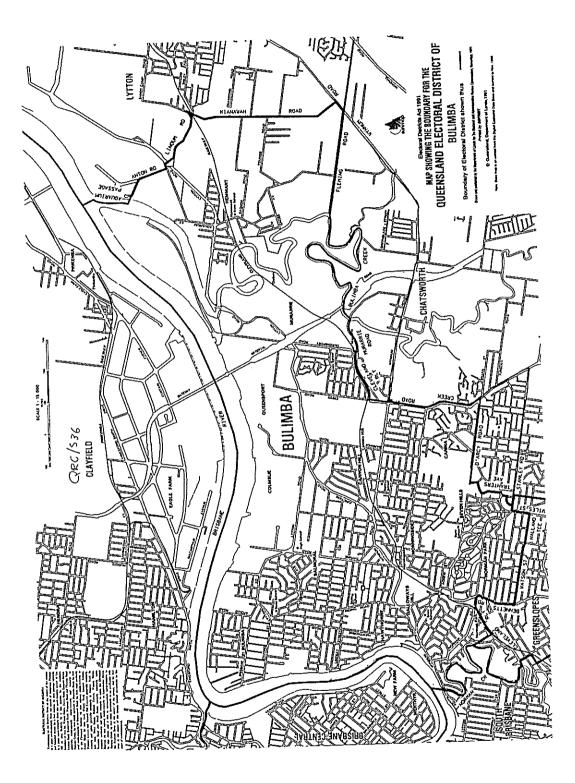


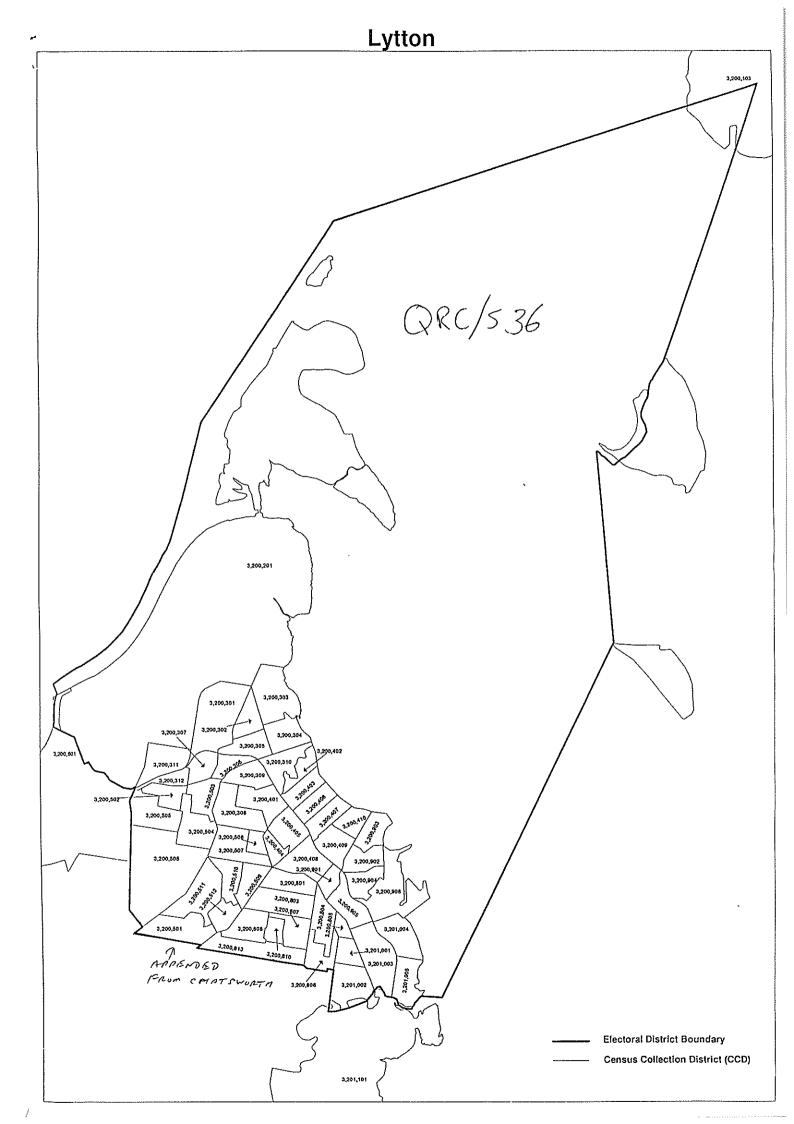


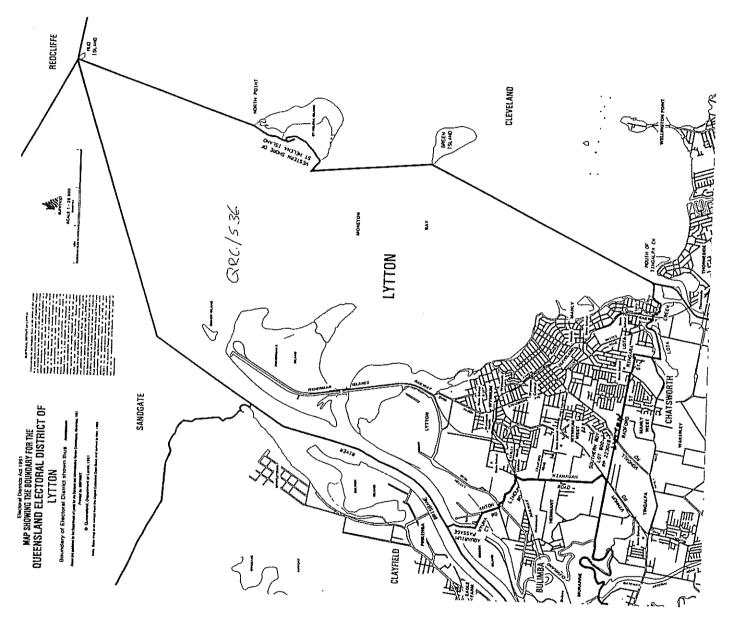


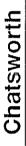


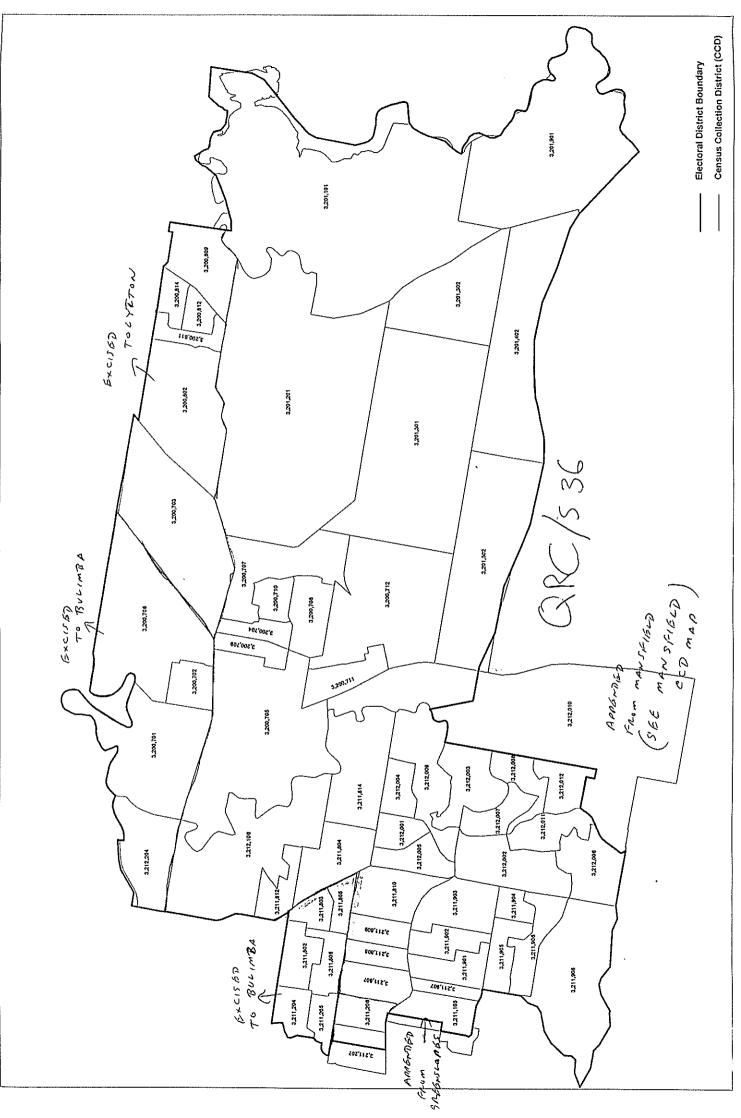


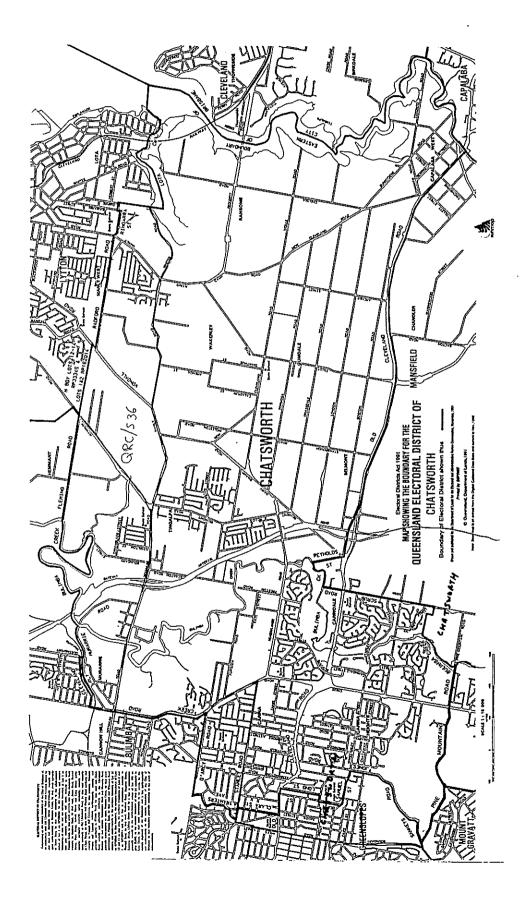






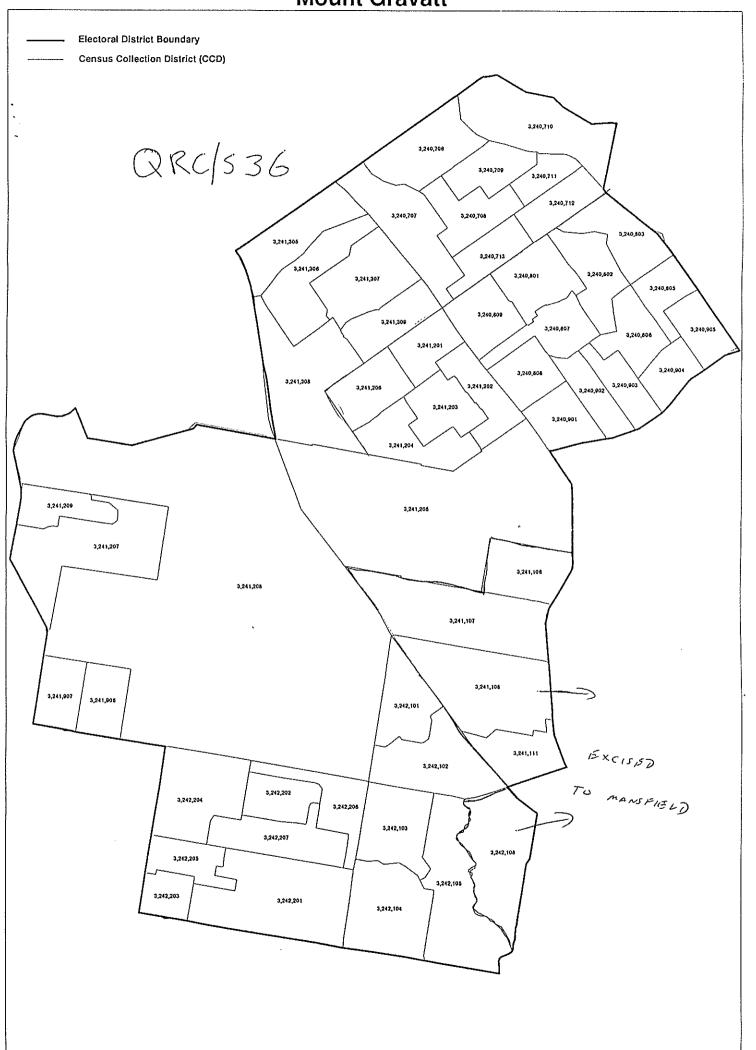




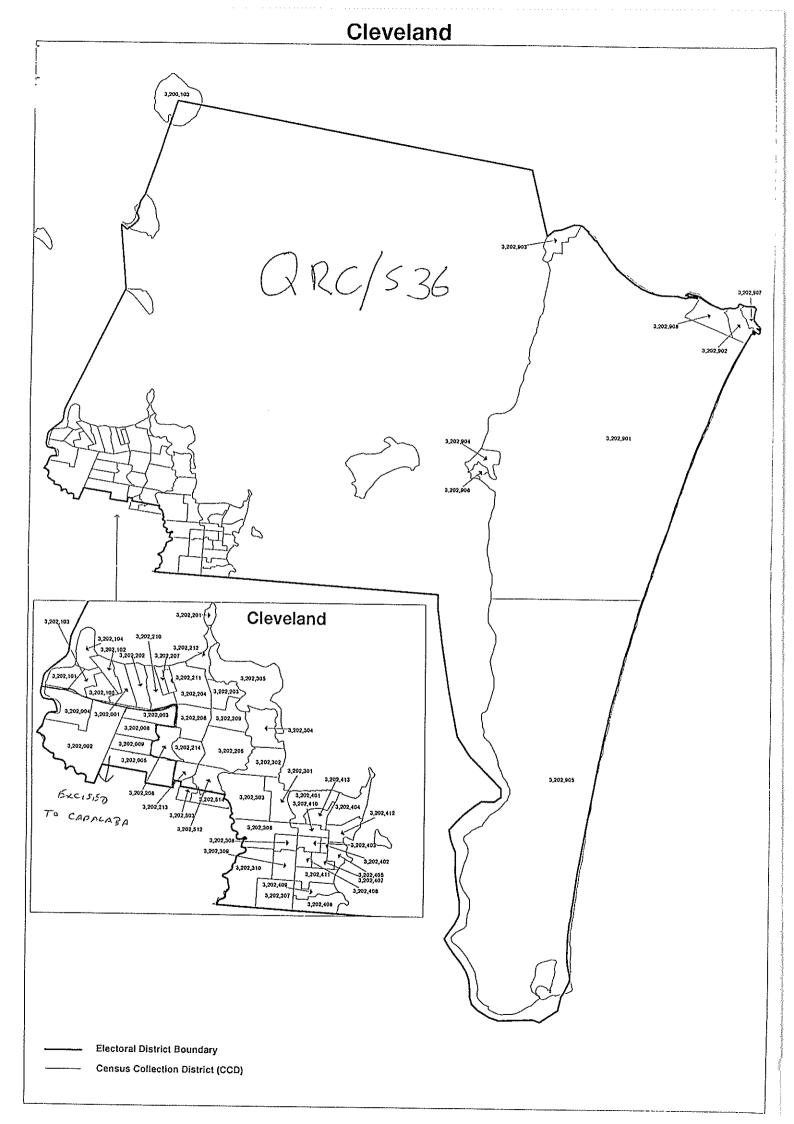


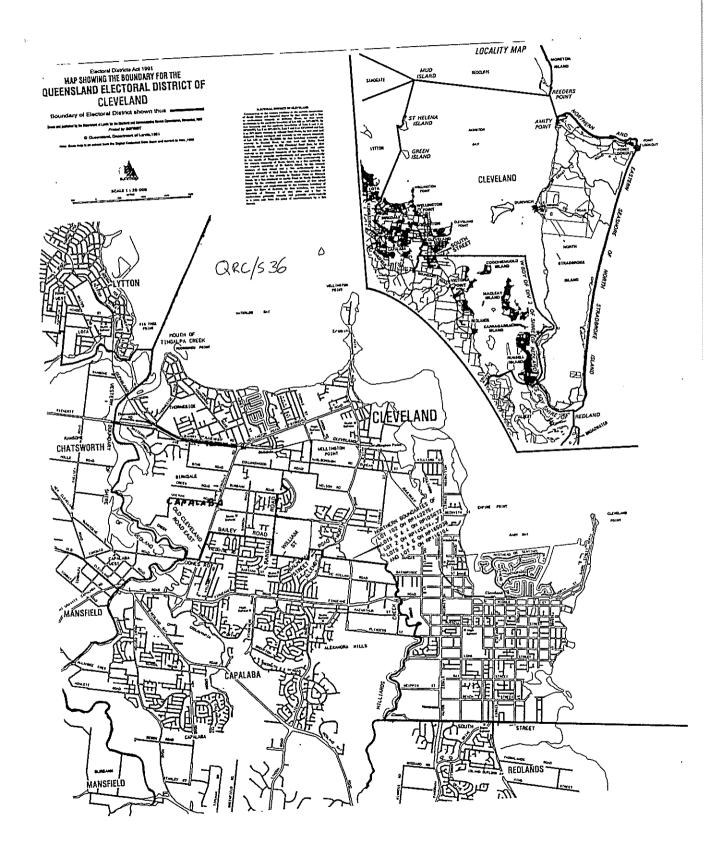


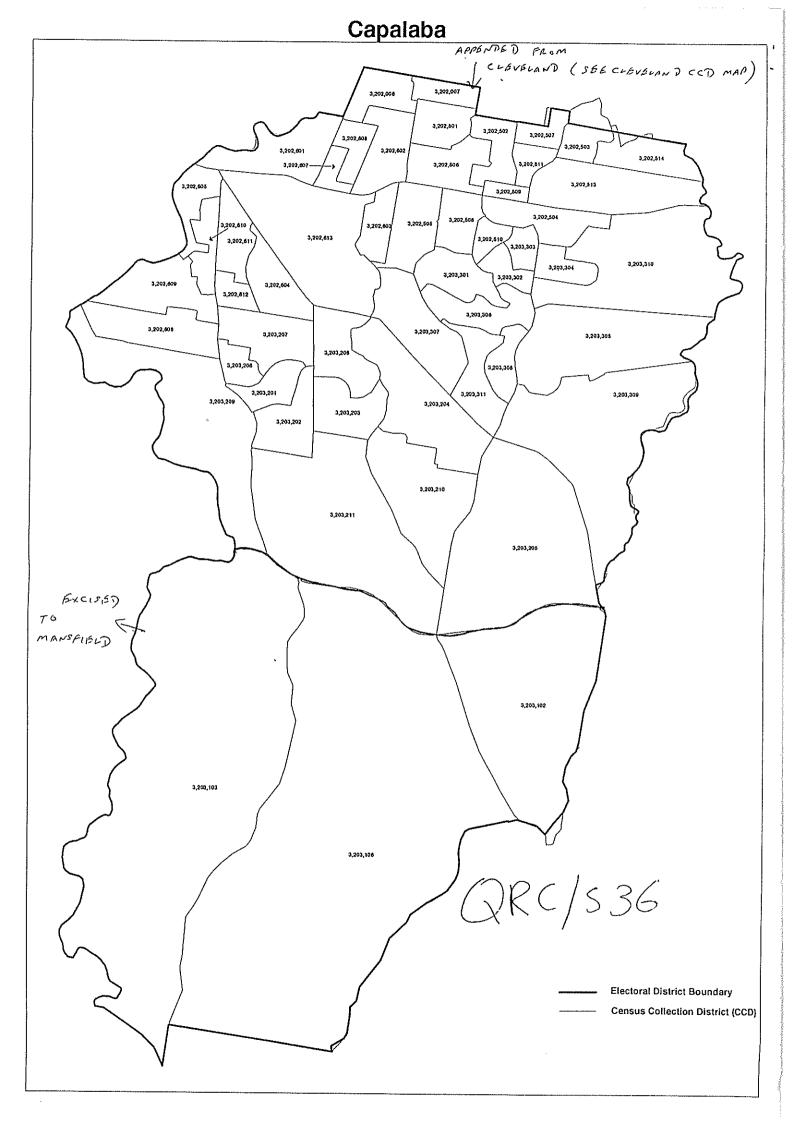
Mount Gravatt

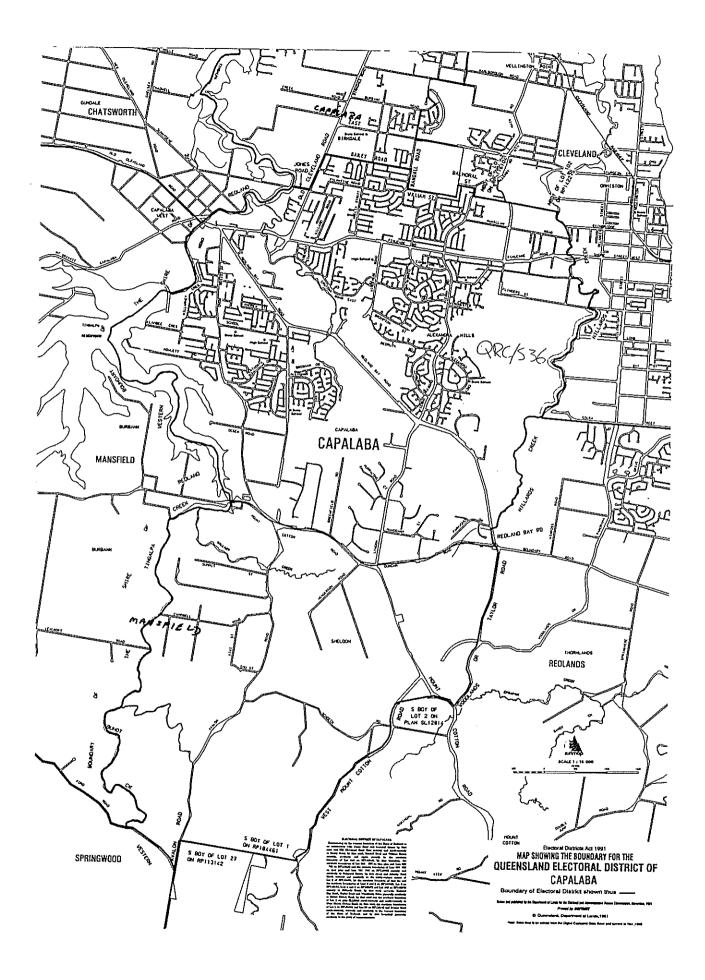




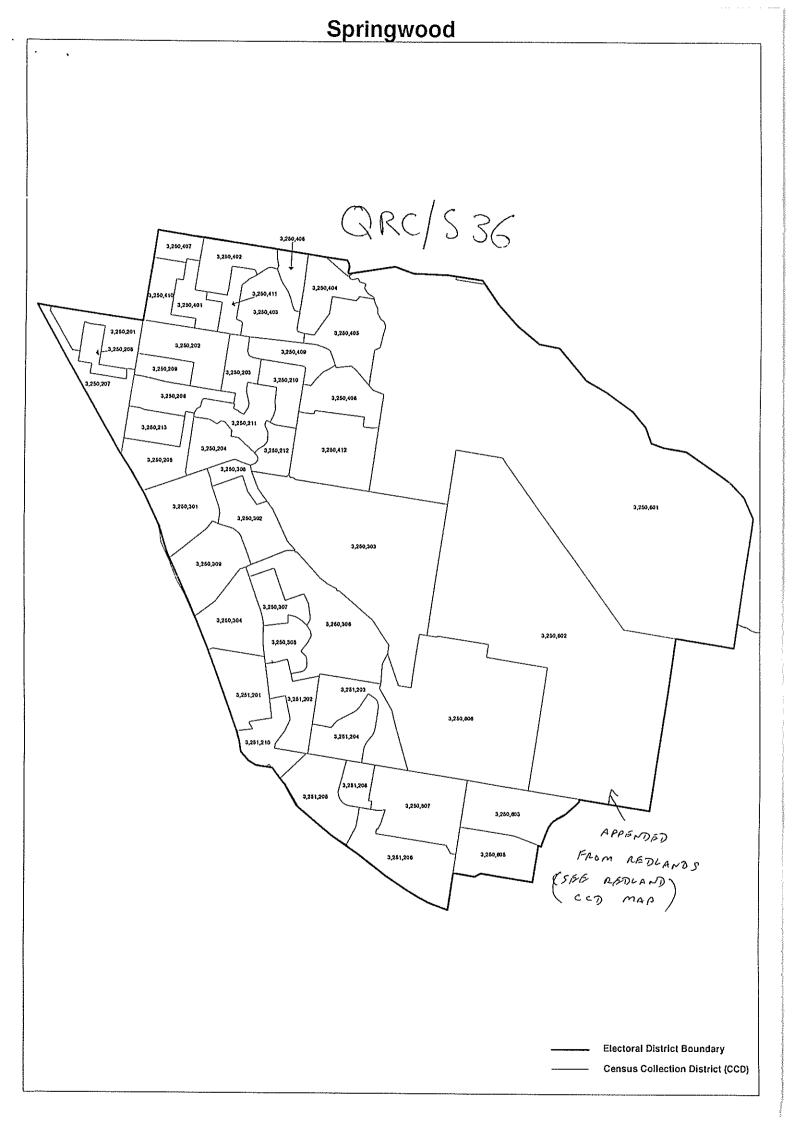


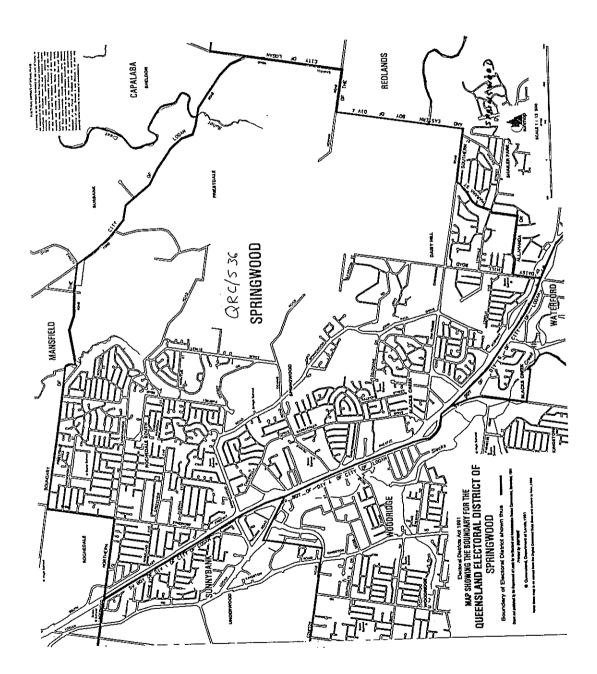


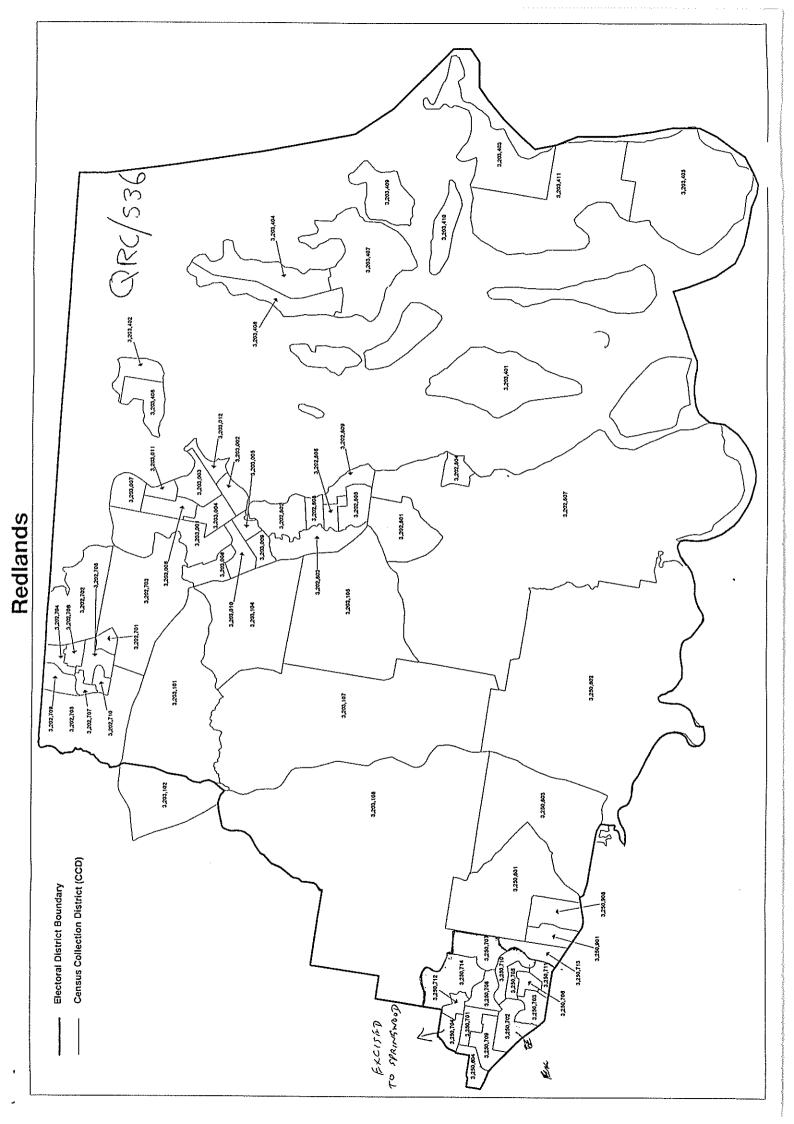


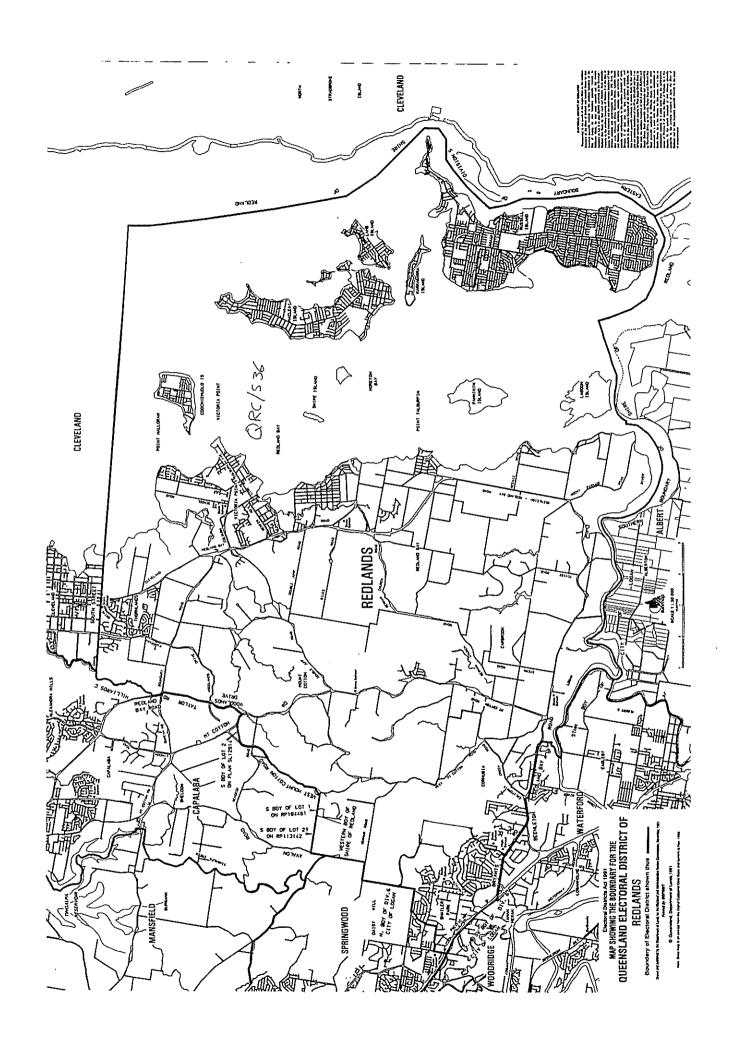


.

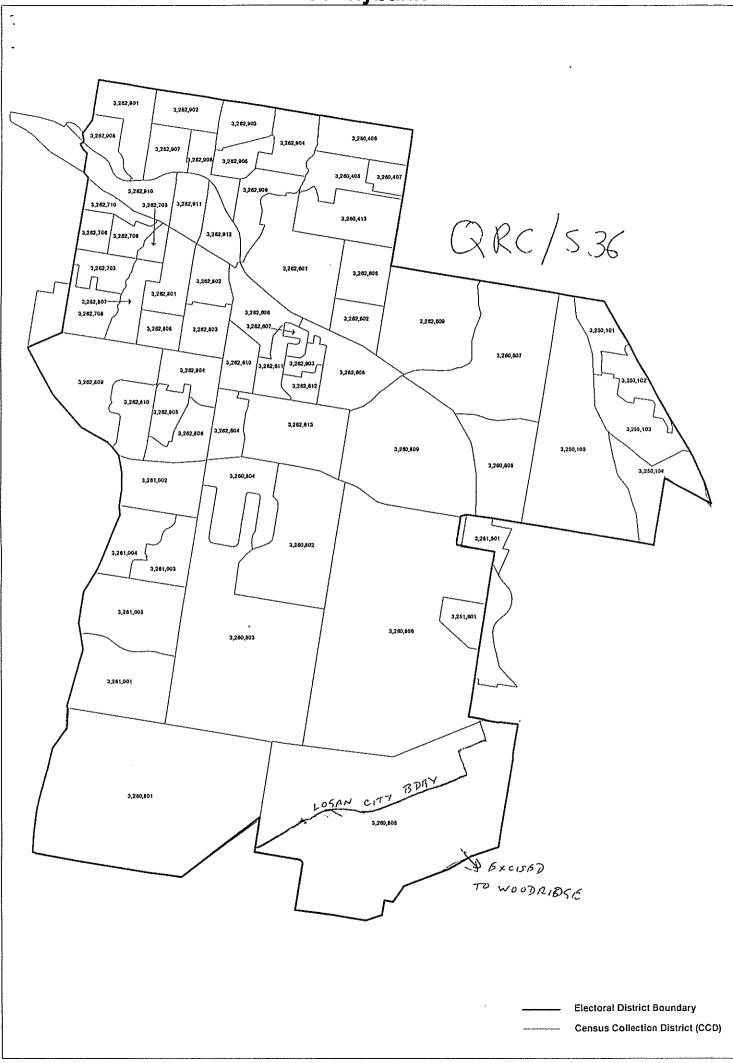








Sunnybank



Woodridge

· · · •







