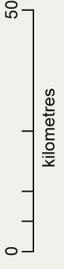
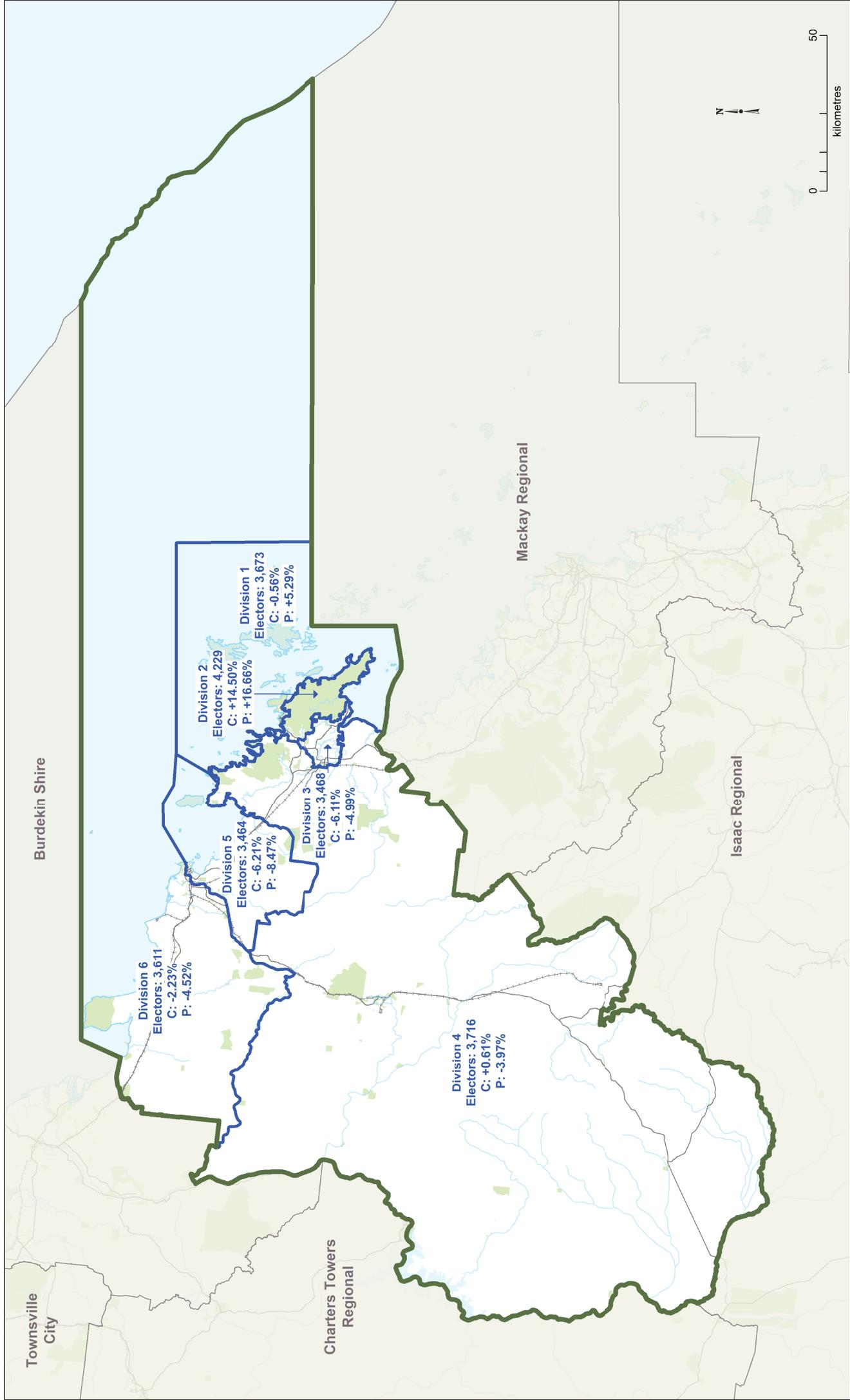


APPENDIX A

**Maps of Council's Electoral Divisions
for 2020 Elections**

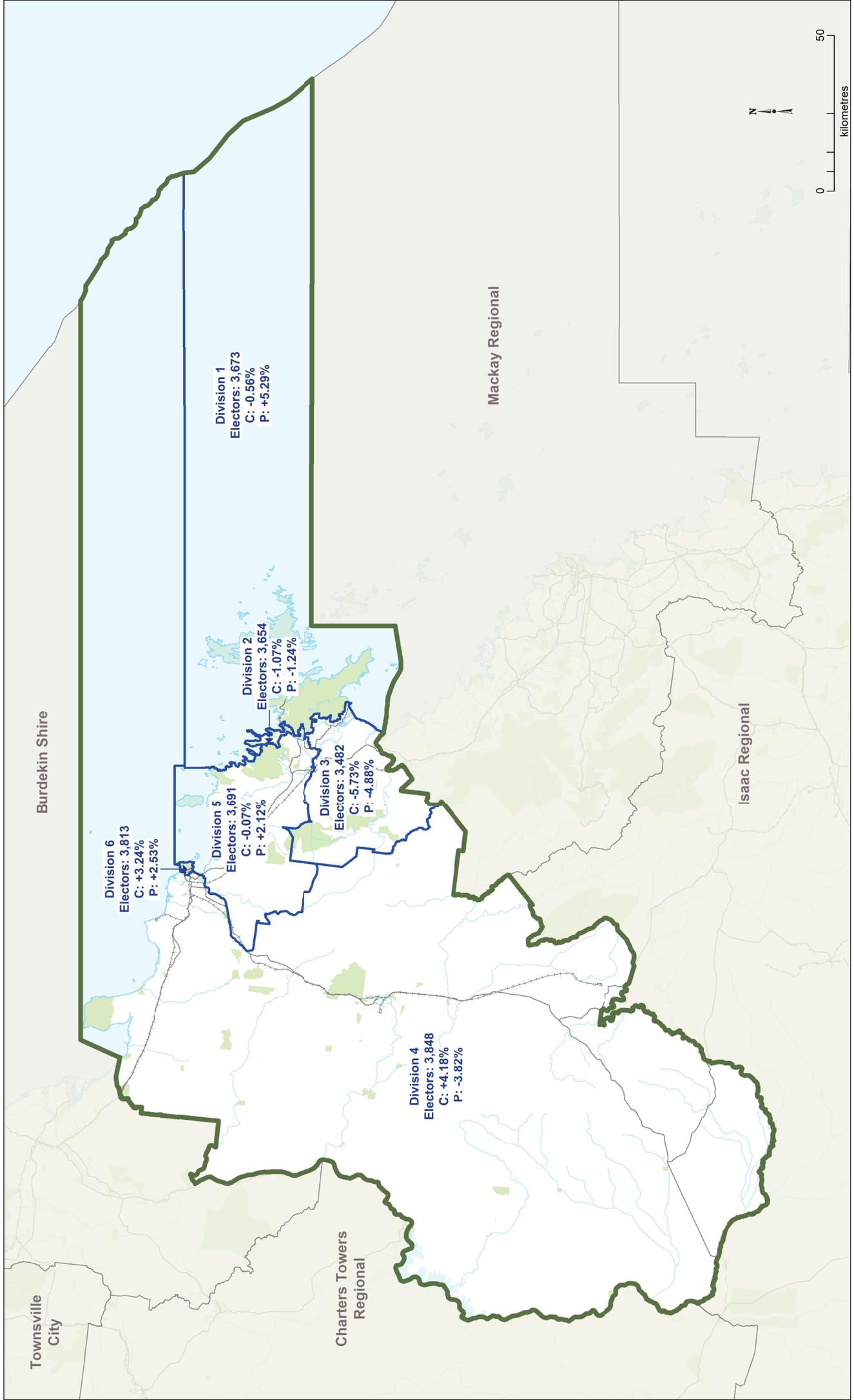
WHITSUNDAY REGIONAL Existing Electoral Divisions



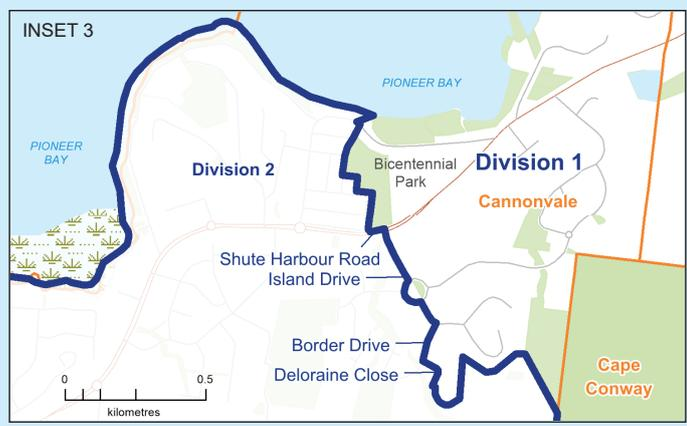
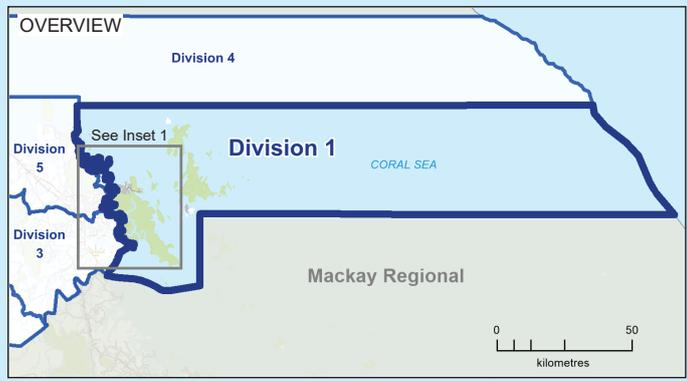
- Council Boundary
- Existing Division Boundary
- Adjacent Council
- Park/Reserve
- Watercourse/Waterbody
- Major Roadway

This product was created using datasets from various authoritative sources and is intended as a guide only to display current divisional boundaries. Elector deviation is referenced as C (Current) and P (Projected). The digital GIS data is available FREE to download from Queensland Spatial Catalogue, or Qspatial, at <http://qldspatial.information.qld.gov.au> © The State of Queensland - 2019 (Department of Natural Resources, Mines and Energy). © Electoral Commission of Queensland 2019. Creative Commons (CC BY)

WHITSUNDAY REGIONAL Final Electoral Divisions



This product was created using datasets from various authoritative sources and is intended as a guide only to display final divisional boundaries. Elector deviation is referenced as C (Current) and P (Projected). The digital GIS data is available FREE to download from Queensland Spatial Catalogue, or Qspatial, at <http://qldspatial.information.qld.gov.au> © The State of Queensland - 2019 (Department of Natural Resources, Mines and Energy), © Electoral Commission of Queensland 2019, Creative Commons (CC BY)

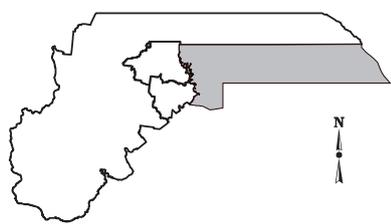


**2019
Local Government Area
Divisional Boundary Review**

**FINAL DIVISIONAL BOUNDARIES
WHITSUNDAY REGIONAL
Division 1**



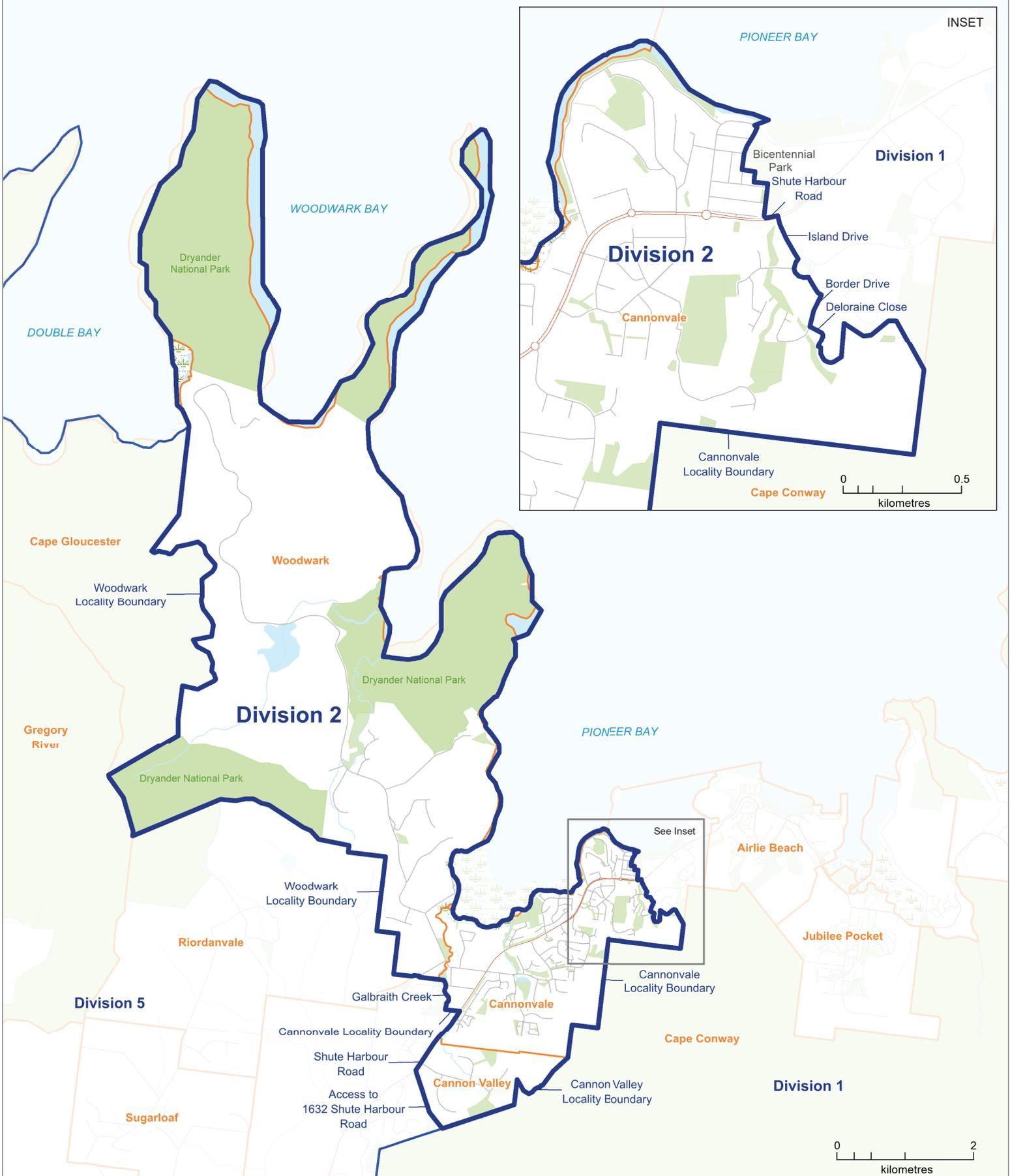
Location Map
DIVISION 1



LEGEND

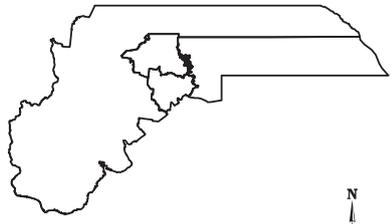
- Final Division Boundary
- Final Adjacent Division
- Locality Boundary
- Adjacent Council
- Reserve, Parkland
- Waterbody
- Railway
- Main Road
- Wetland

This product was created using datasets from various authoritative sources, and is intended as a guide only to display final divisional boundaries.
The digital GIS data is available FREE to download from Queensland Spatial Catalogue, or Qspatial, at <http://qldspatial.information.qld.gov.au>
© The State of Queensland - 2019 (Department of Natural Resources, Mines and Energy)
© Electoral Commission of Queensland 2019 Creative Commons (CC BY)



2019
Local Government Area
Divisional Boundary Review
FINAL DIVISIONAL BOUNDARIES
WHITSUNDAY REGIONAL
Division 2

Location Map
 DIVISION 2



LEGEND

	Final Division Boundary		Reserve, Parkland
	Final Adjacent Division		Waterbody
	Locality Boundary		Railway
	Adjacent Council		Main Road
			Wetland

This product was created using datasets from various authoritative sources, and is intended as a guide only to display final divisional boundaries.

The digital GIS data is available FREE to download from Queensland Spatial Catalogue, or Qspatial, at <http://qldspatial.information.qld.gov.au>

© The State of Queensland - 2019 (Department of Natural Resources, Mines and Energy)
 © Electoral Commission of Queensland 2019 Creative Commons (CC BY)



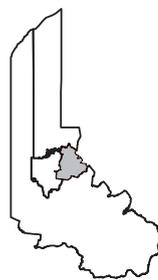
FINAL DIVISIONAL
BOUNDARIES

WHITSUNDAY REGIONAL
Division 3

LEGEND

-  Final Division Boundary
-  Final Adjacent Division
-  Locality Boundary
-  Adjacent Council
-  Reserve, Parkland
-  Waterbody
-  Railway
-  Main Road
-  Wetland

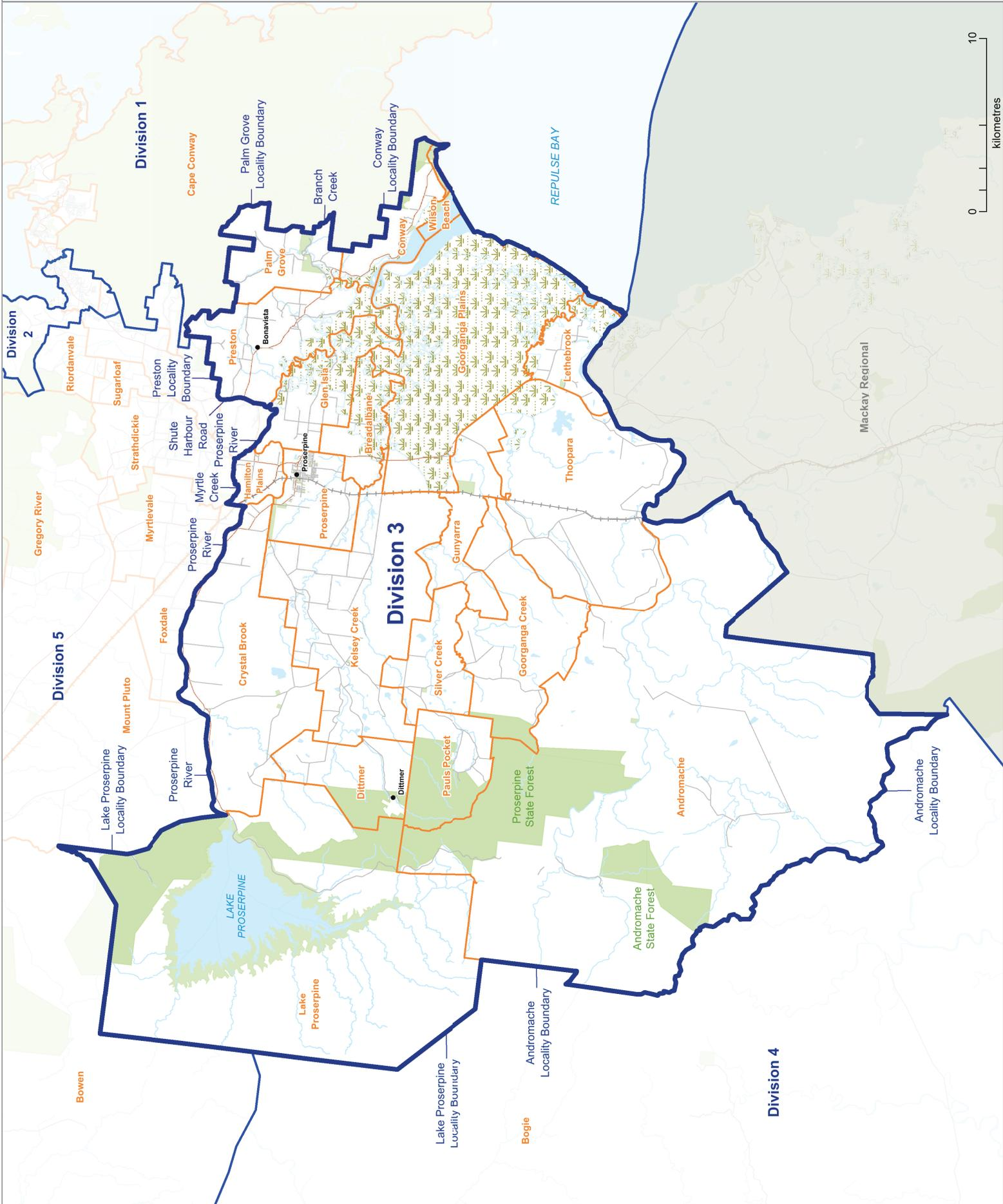
Location Map
DIVISION 3

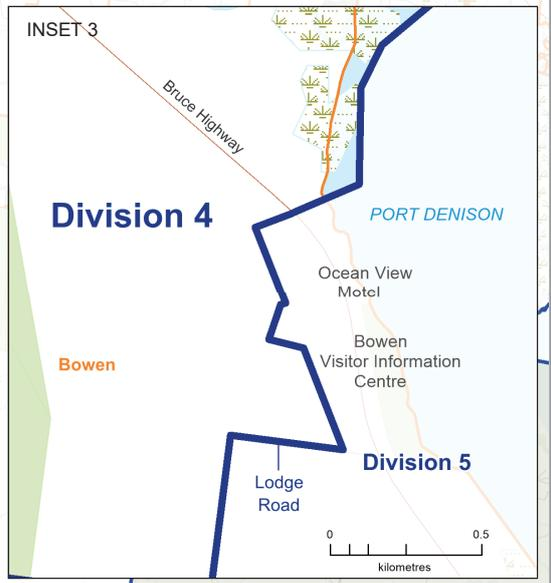
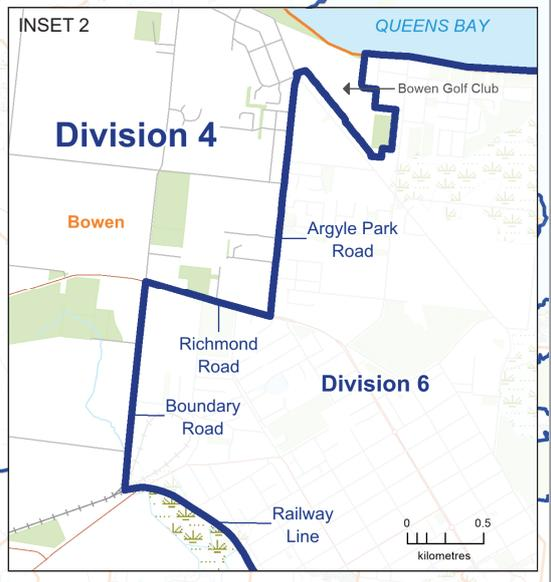
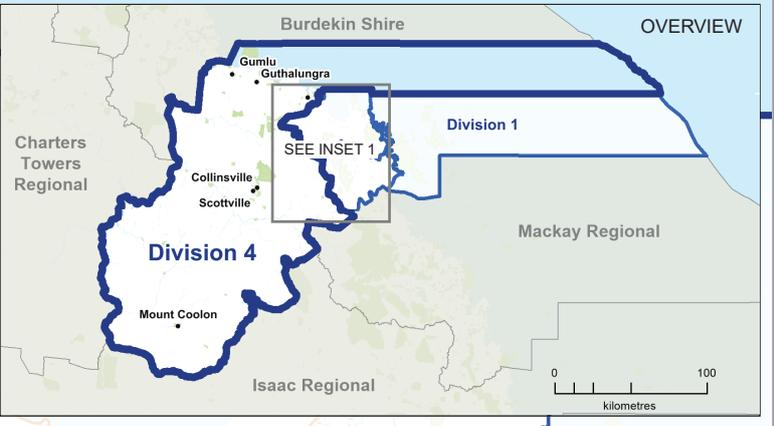
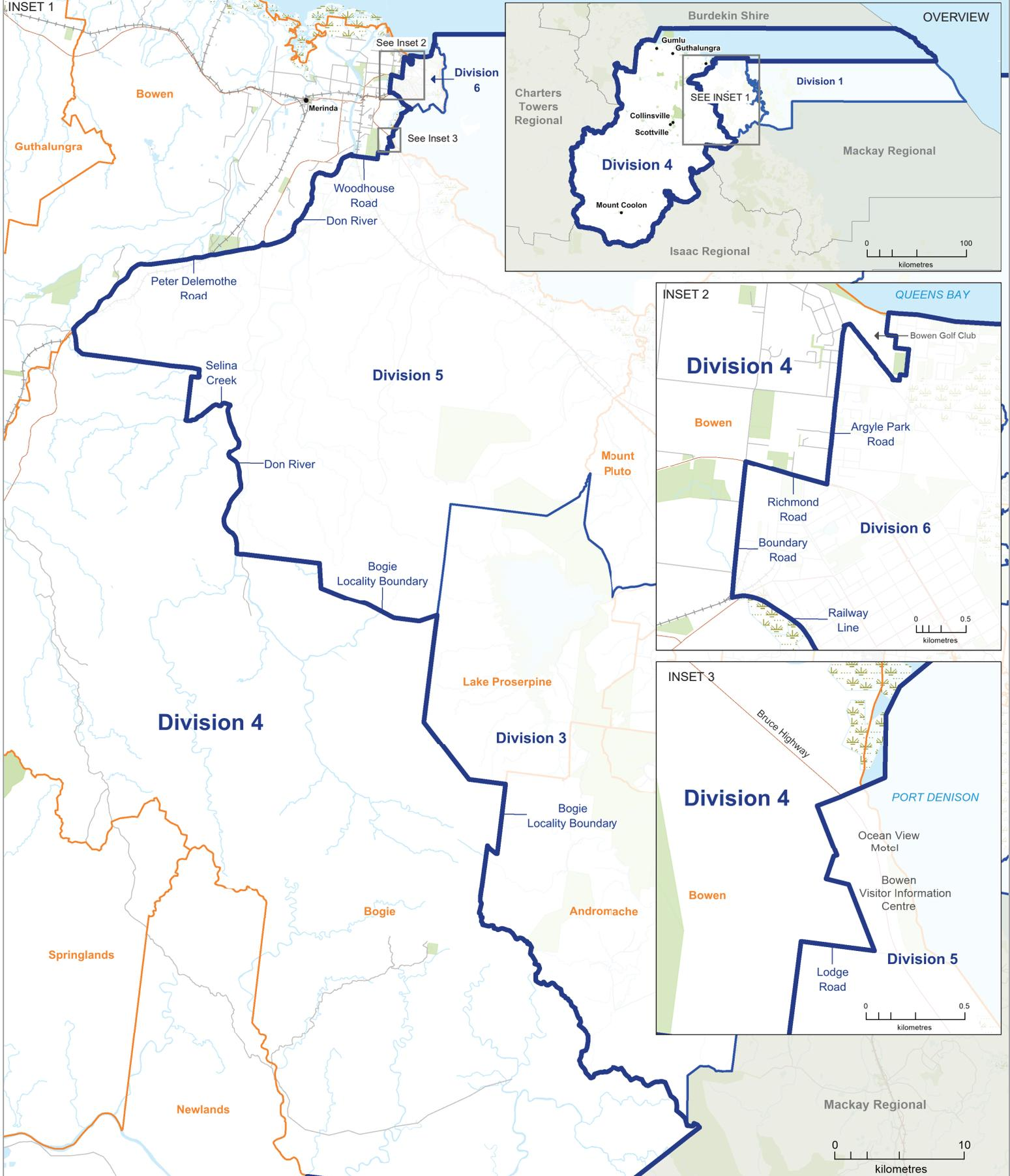


This product was created using datasets from various authoritative sources, and is intended as a guide only to display final divisional boundaries.

The digital GIS data is available FREE to download from Queensland Spatial Catalogue, or QSpatial, at <http://qdsportal.information.qld.gov.au>

© The State of Queensland - 2019 (Department of Natural Resources, Mines and Energy)
© Electoral Commission of Queensland 2019
Creative Commons (CC BY)

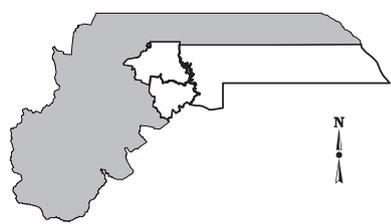




2019
Local Government Area
Divisional Boundary Review

FINAL DIVISIONAL BOUNDARIES
WHITSUNDAY REGIONAL
Division 4

Location Map
 DIVISION 4



LEGEND

	Final Division Boundary		Reserve, Parkland
	Final Adjacent Division		Waterbody
	Locality Boundary		Railway
	Adjacent Council		Main Road
			Wetland

This product was created using datasets from various authoritative sources, and is intended as a guide only to display final divisional boundaries.

The digital GIS data is available FREE to download from Queensland Spatial Catalogue, or Qspatial, at <http://qldspatial.information.qld.gov.au>

© The State of Queensland - 2019 (Department of Natural Resources, Mines and Energy)
 © Electoral Commission of Queensland 2019 Creative Commons (CC BY)



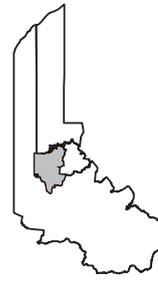
FINAL DIVISIONAL BOUNDARIES

WHITSUNDAY REGIONAL
Division 5

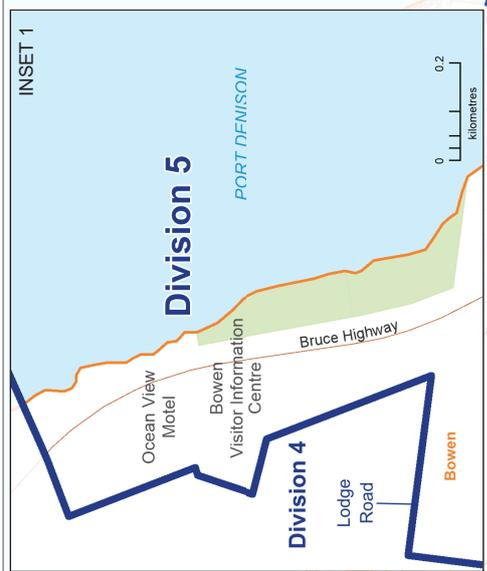
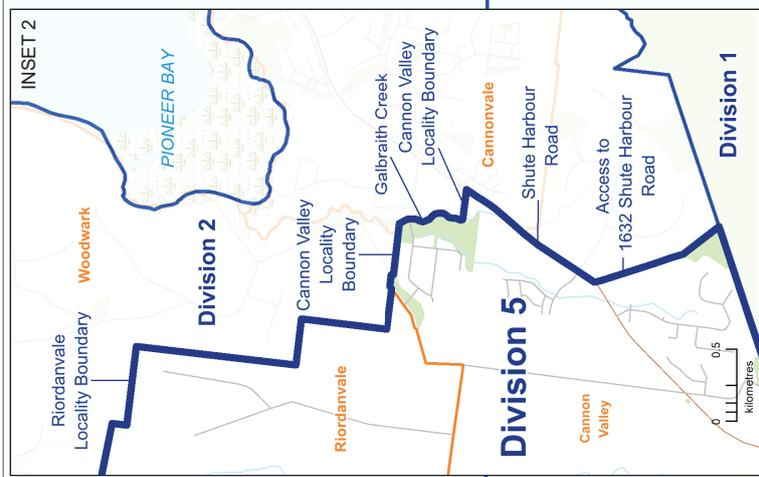
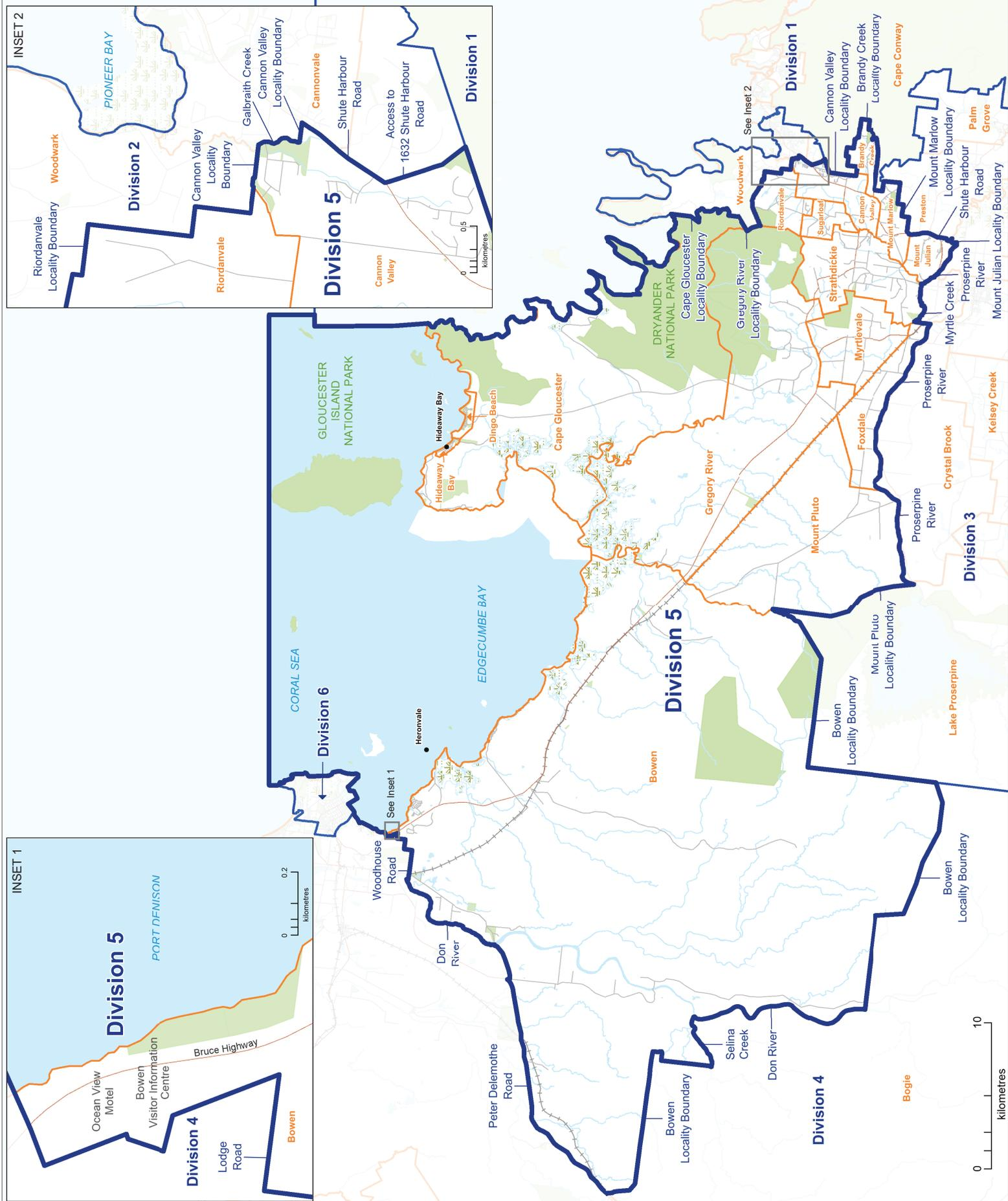
LEGEND

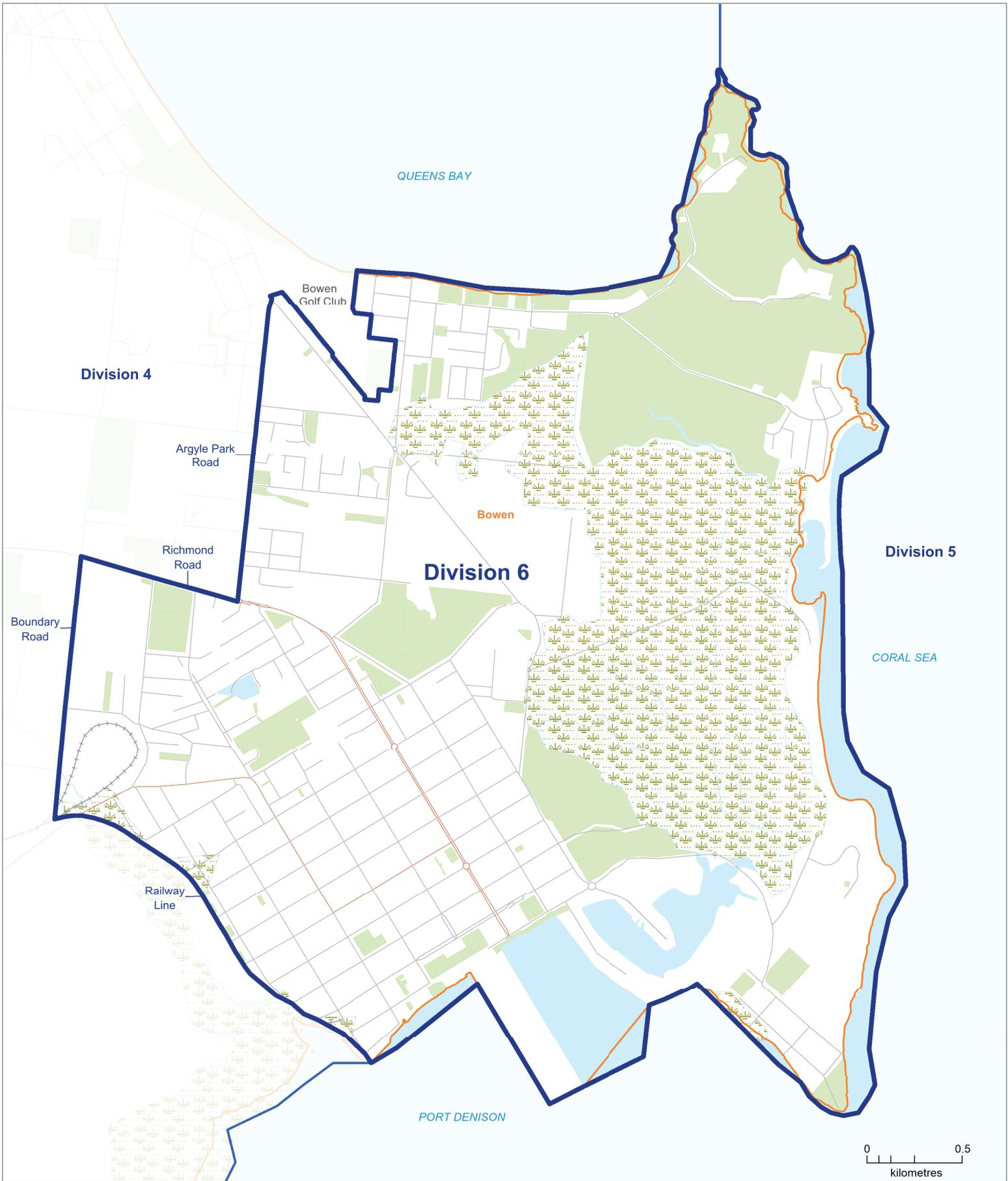
-  Final Division Boundary
-  Final Adjacent Division
-  Locality Boundary
-  Adjacent Council
-  Reserve, Parkland
-  Waterbody
-  Railway
-  Main Road
-  Wetland

Location Map
DIVISION 5



This product was created using datasets from various authoritative sources, and is intended as a guide only to display final divisional boundaries. The digital GIS data is available FREE to download from Queensland Spatial Catalogue, or QSpatial, at <http://qdsportal.information.qld.gov.au>
© The State of Queensland - 2019 (Department of Natural Resources, Mines and Energy)
© Electoral Commission of Queensland 2019
Creative Commons (CC BY)



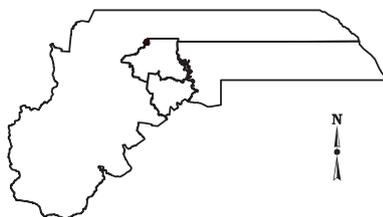


**2019
Local Government Area
Divisional Boundary Review**

**FINAL DIVISIONAL BOUNDARIES
WHITSUNDAY REGIONAL
Division 6**



Location Map
DIVISION 6



LEGEND

- Final Division Boundary
- Final Adjacent Division
- Locality Boundary
- Adjacent Council
- Reserve, Parkland
- Waterbody
- Railway
- Main Road
- Wetland

This product was created using datasets from various authoritative sources, and is intended as a guide only to display final divisional boundaries.

The digital GIS data is available FREE to download from Queensland Spatial Catalogue, or Qspatial, at <http://qdsportal.information.qld.gov.au>